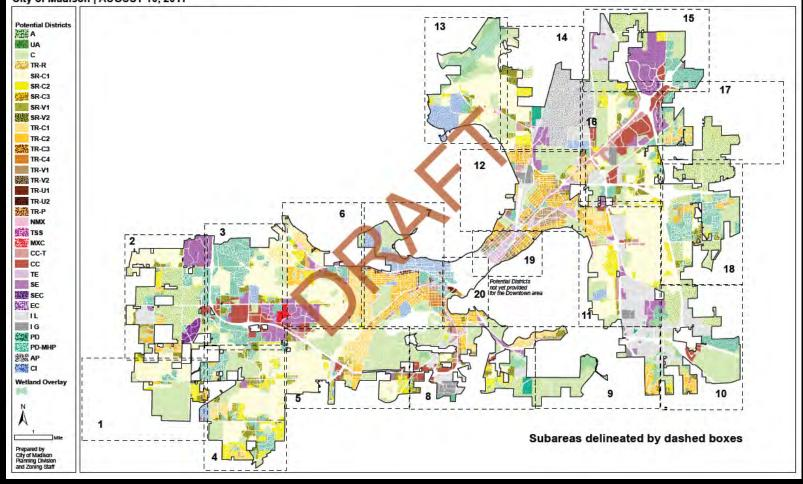


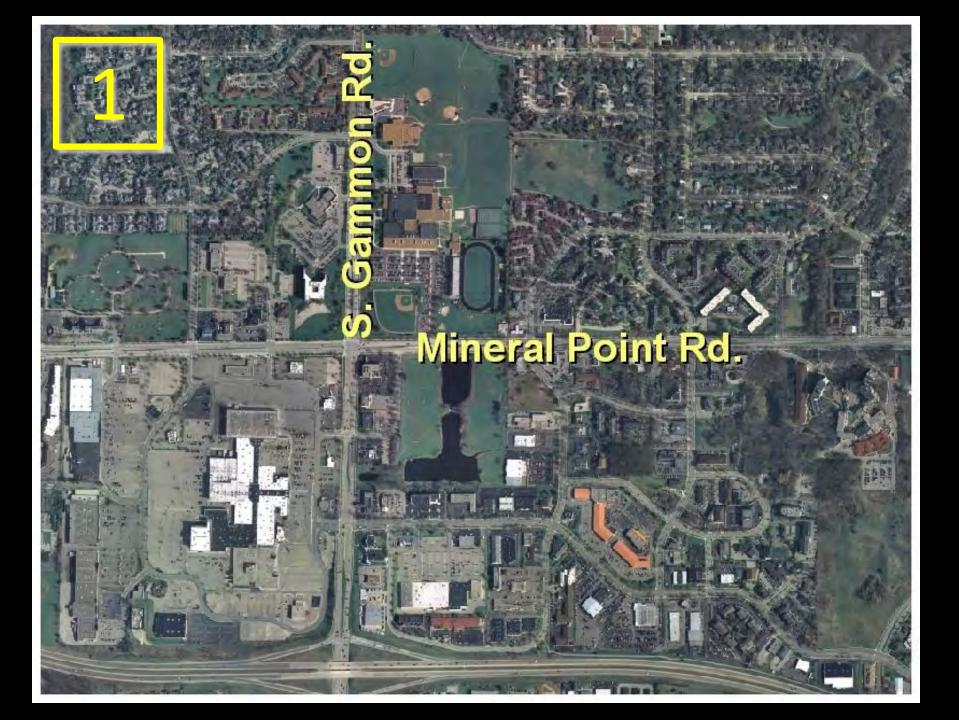
Zoning Code Rewrite: Draft Zoning Map

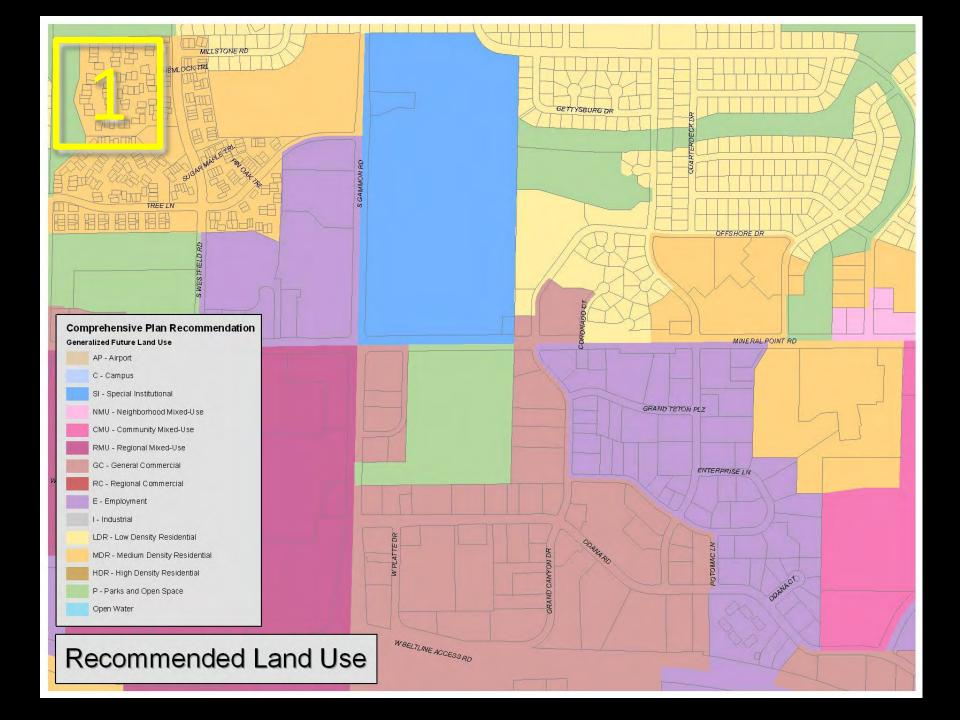
Presented to the Plan Commission February 9, 2012

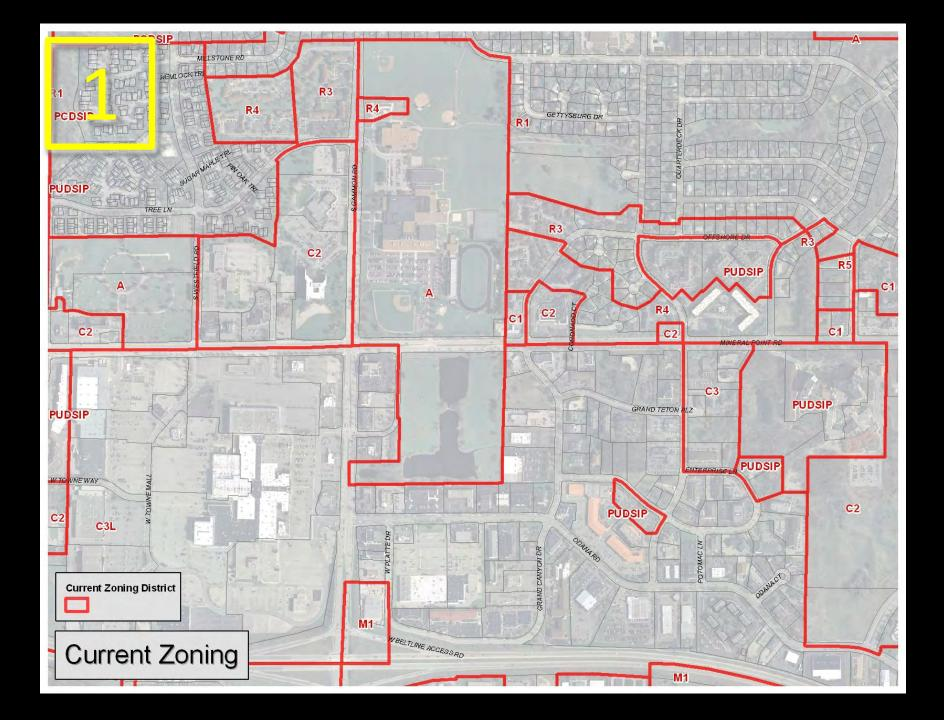
Draft Discussion Zoning Map 1 City of Madison | AUGUST 10, 2011

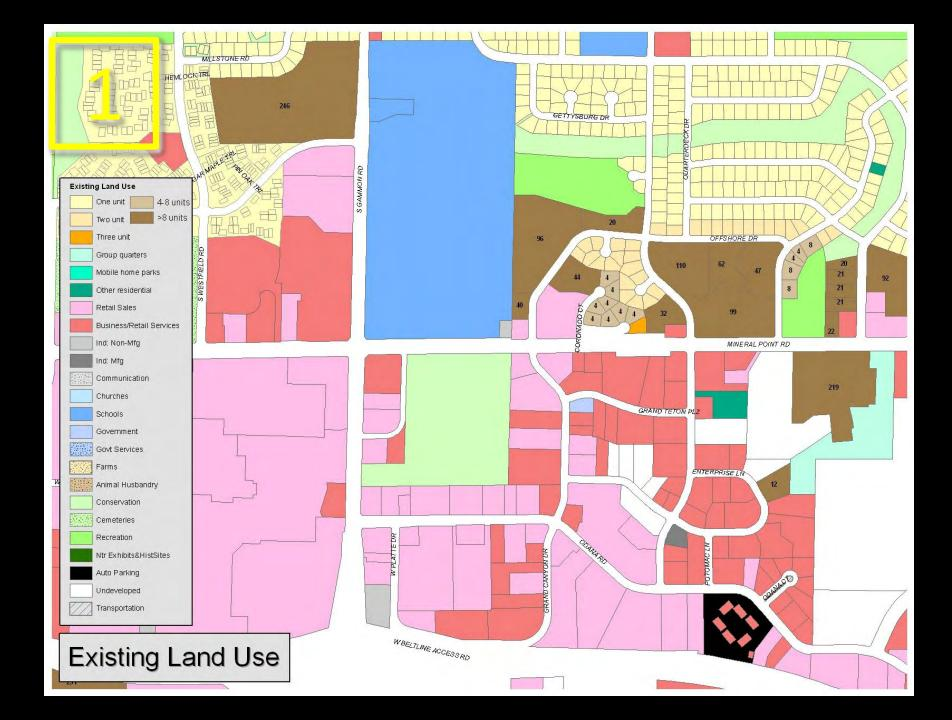


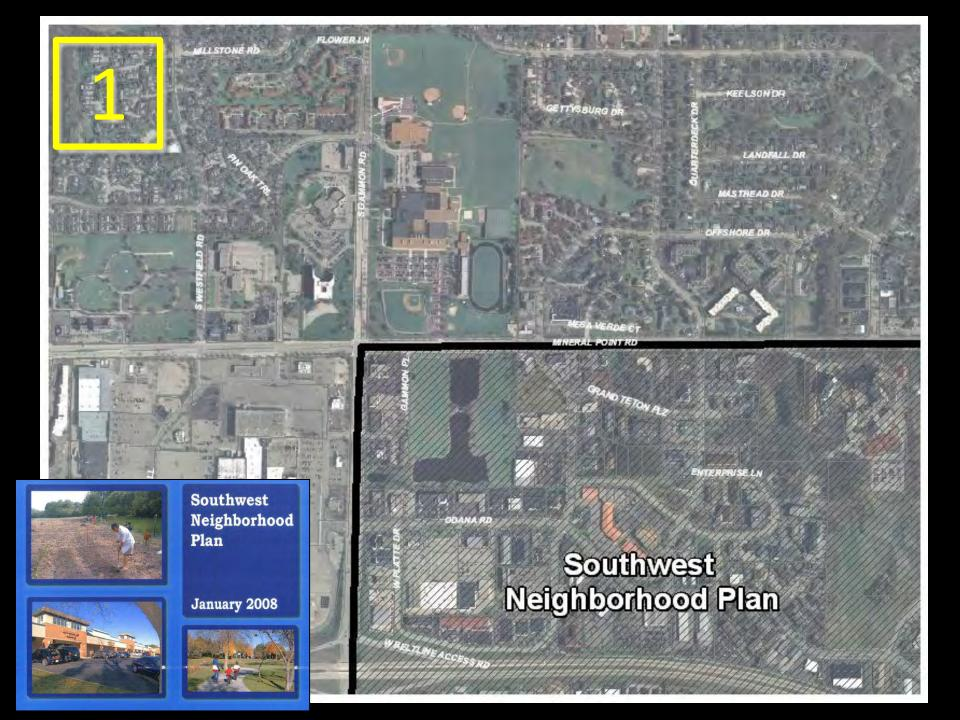


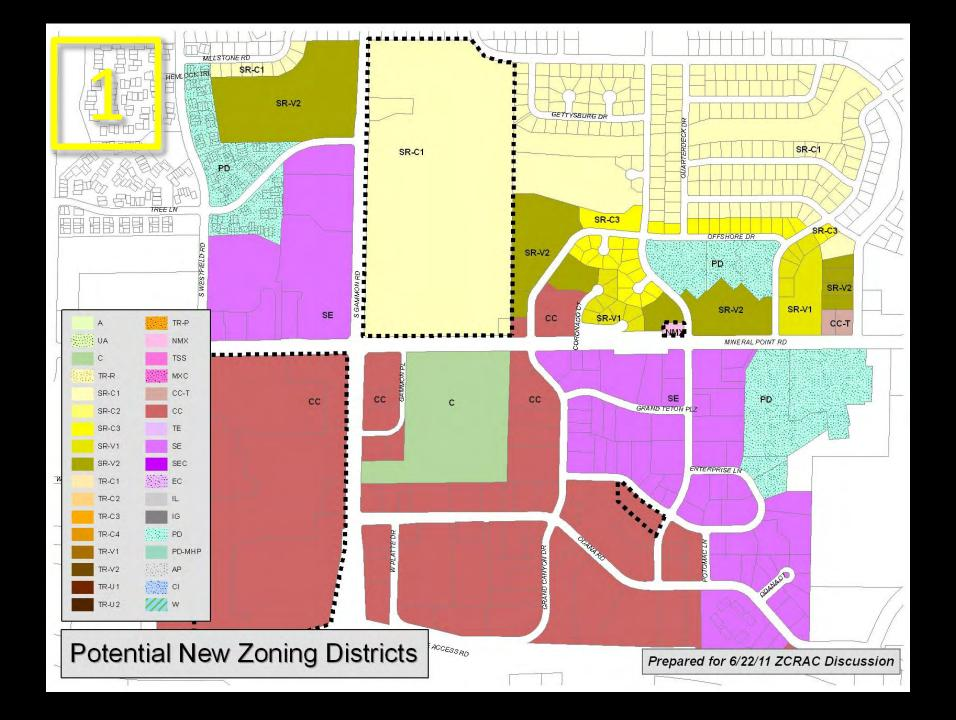


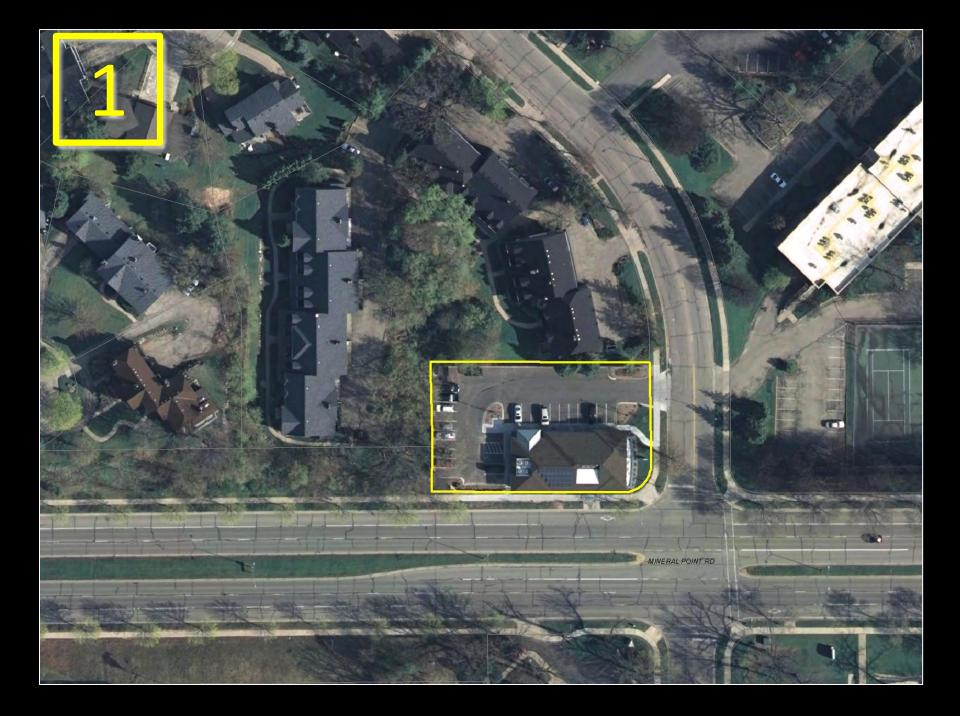








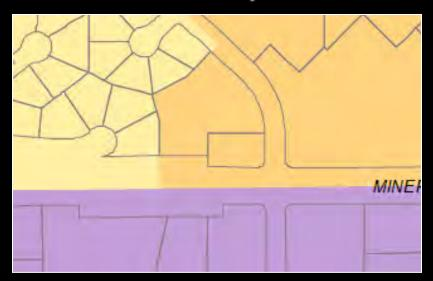








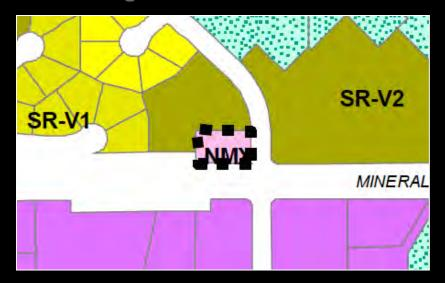
Future Land Use Recommendation: Medium-Density Residential





Potential District: NMX

Neighborhood Mixed-Use



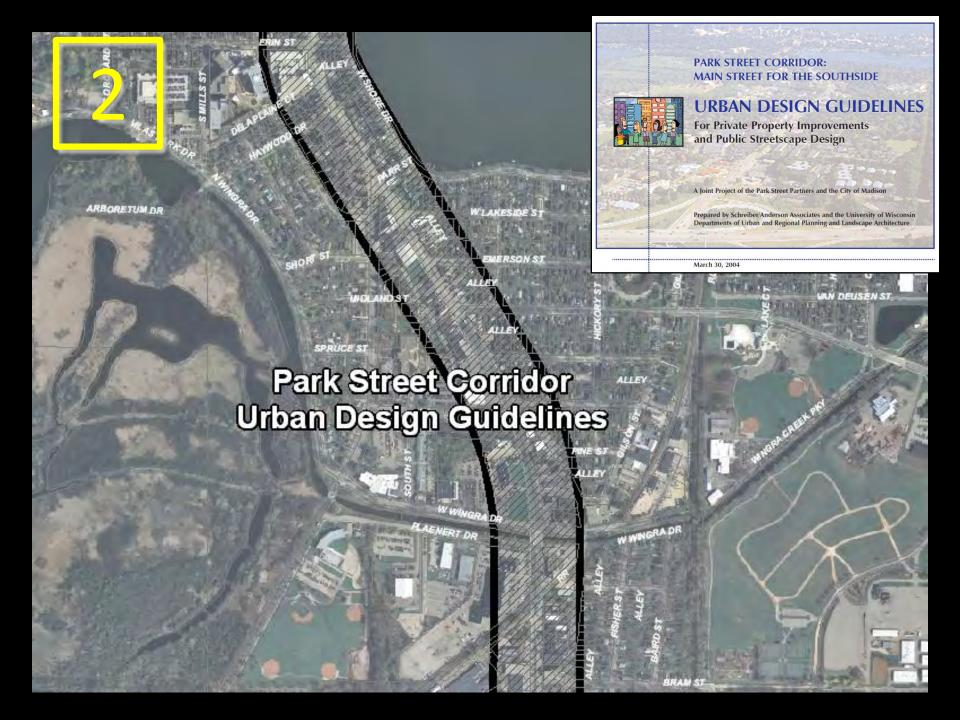




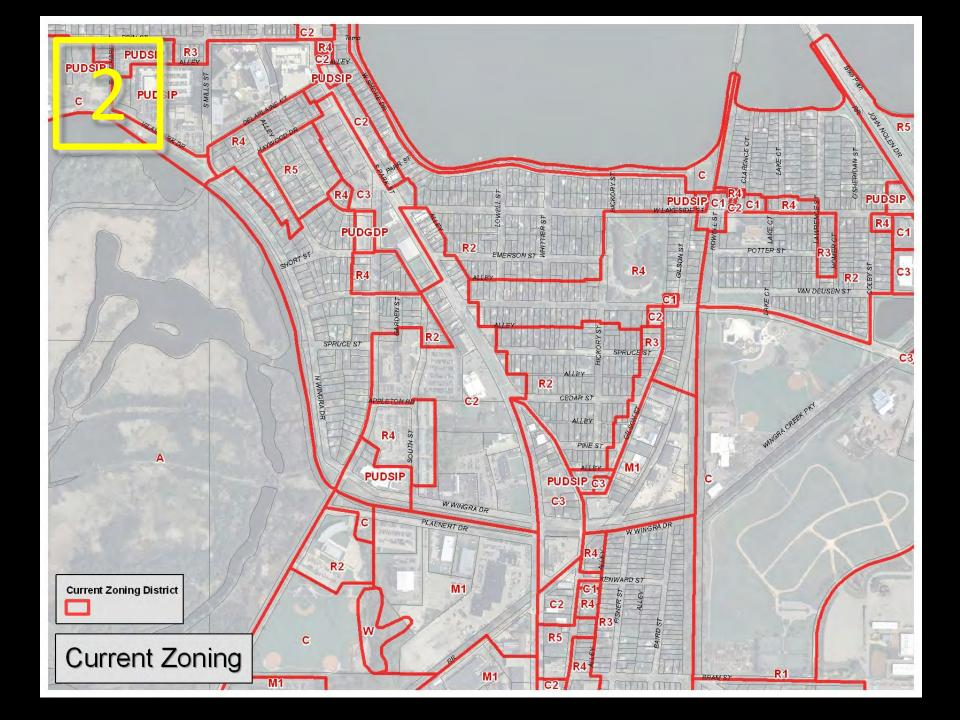


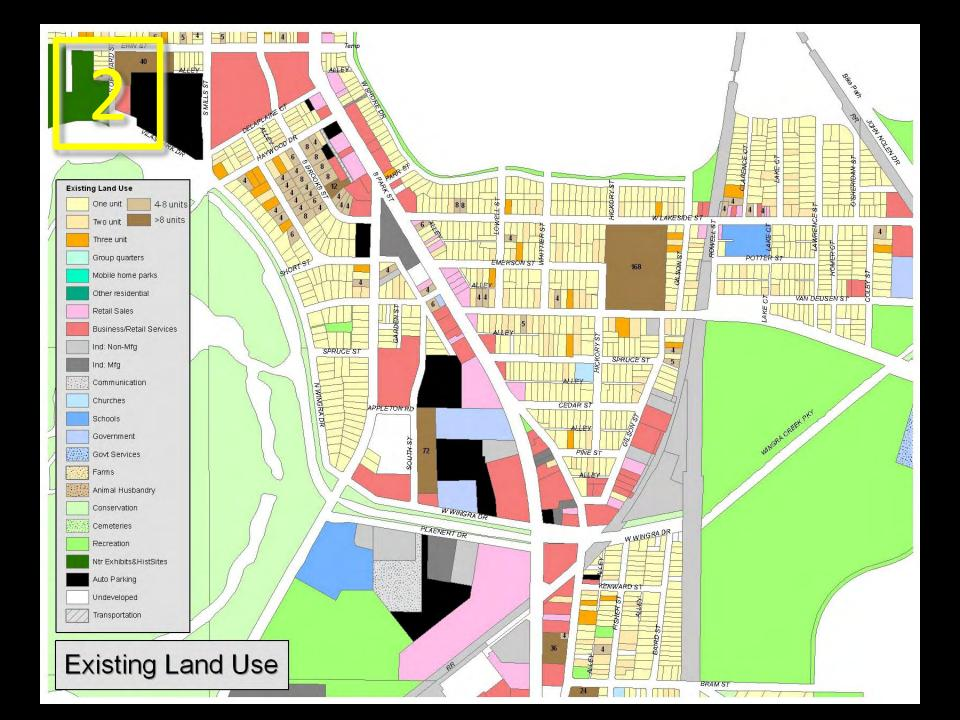


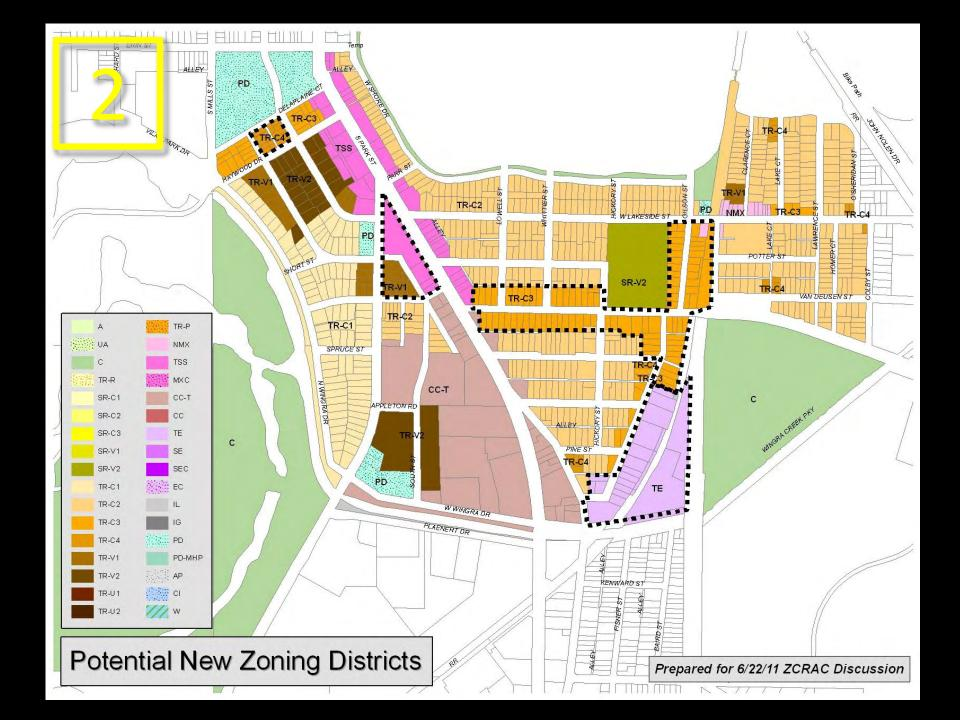
















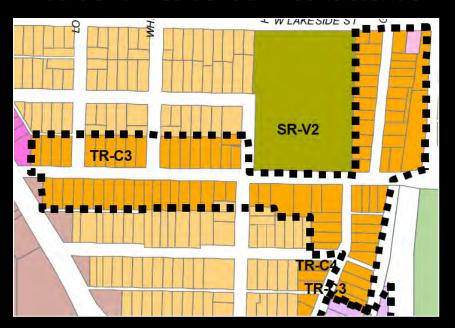
South Madison Neighborhood Plan Recommendation: Downzone from R4 to R3





Potential District: TR-C3

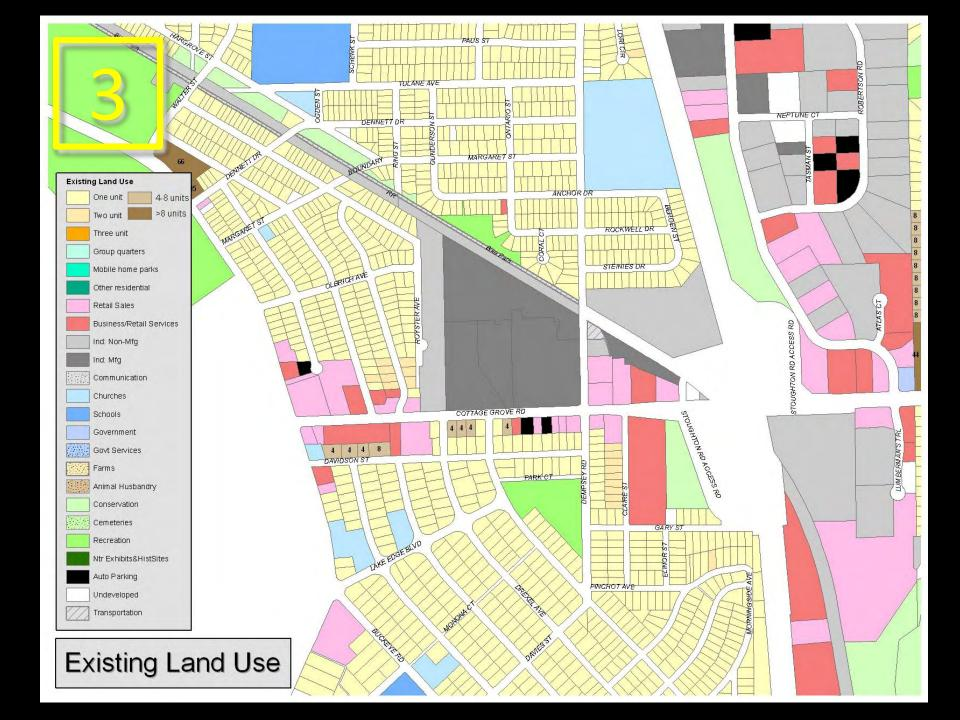
Traditional Residential – Consistent 3















Stoughton Road Revitalization Project

City of Madison, Wisconsin March 14, 2008



Prepared for

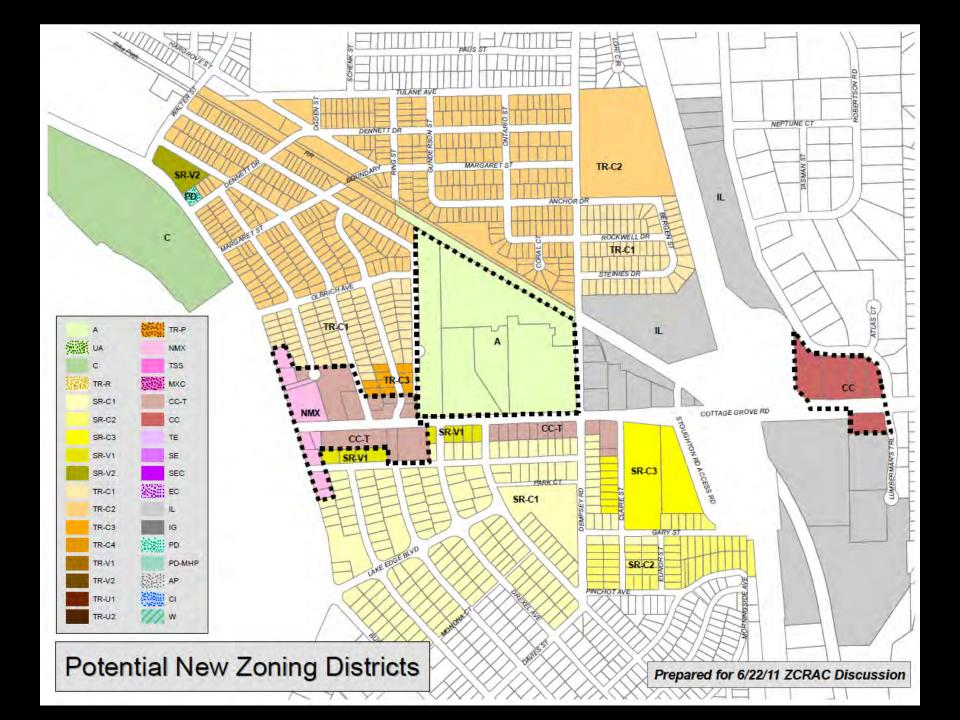
The Stoughton Road Revitalization Project Group (SRRP) and the City of Madison, Wisconsin

Prenared hy

Cuningham Group Architecture, P.A. Meyer Mohaddes Associates, Inc.

CUNINGHAM G R O U P











COMPREHENSIVE PLAN "MAP NOTE 18" REGARDING THE ROYSTER-CLARK SITE

"If in the future, the current industrial use no longer operates on this site, alternative residential and mixed-use developments are recommended as more appropriate uses for the property than another industrial use. Redevelopment of the site should be consistent with a City-adopted neighborhood or special area plan, which ensures that development on this site is coordinated with uses in the surrounding neighborhood."

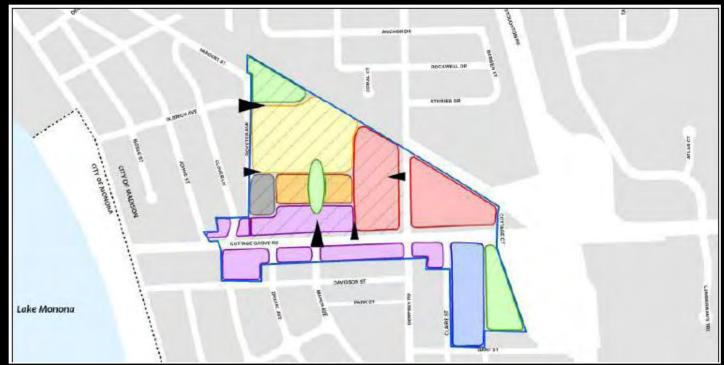
- City of Madison Comprehensive Plan, 2006



ROYSTER-CLARK SPECIAL AREA PLAN OCTOBER 20, 2009 Olibrich Park Planning Area Boundary Royster Clink Site







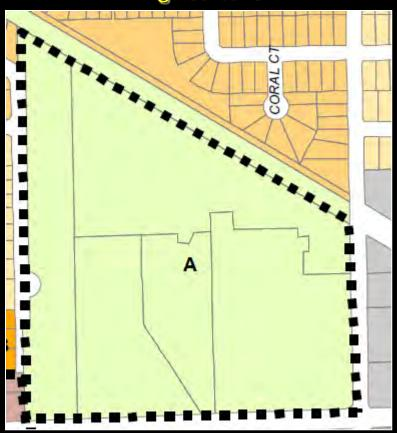
Future Land Use Recommendation






Potential District: A


Agriculture

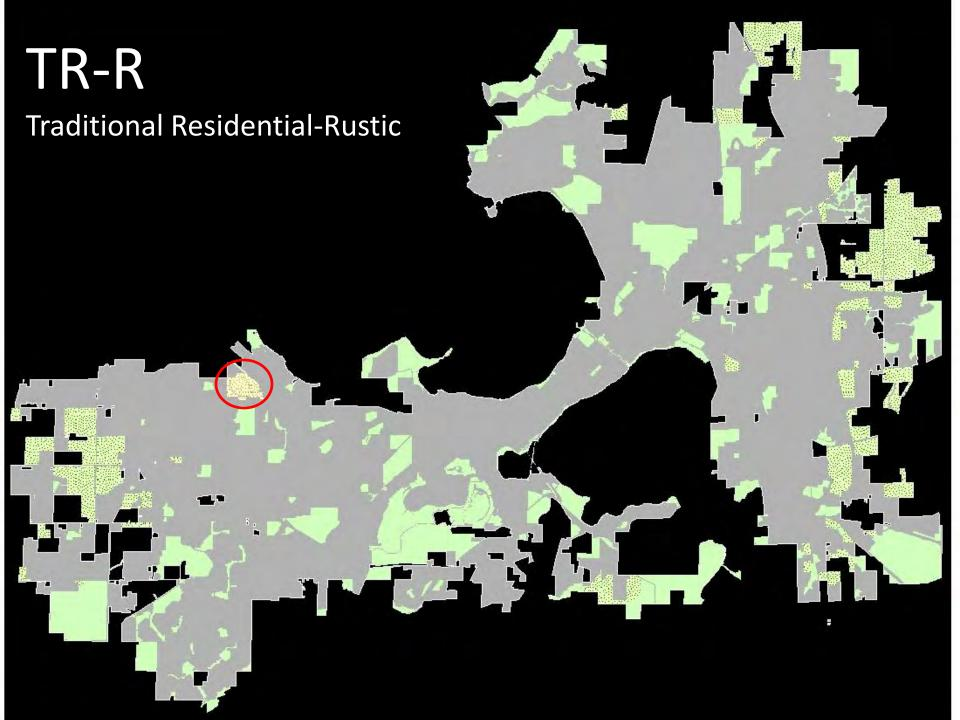





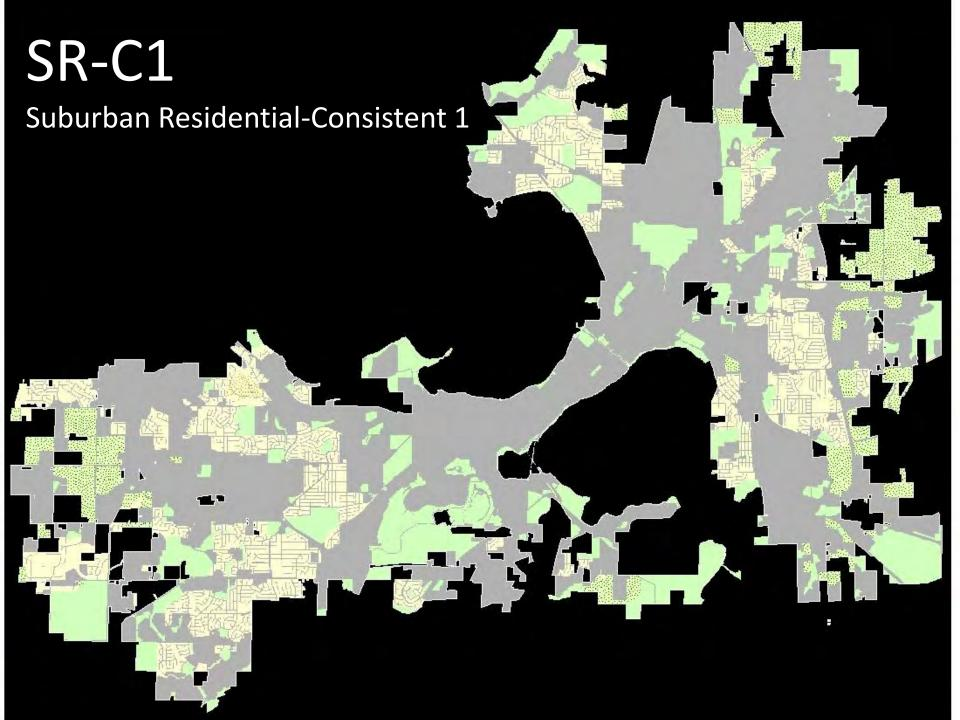





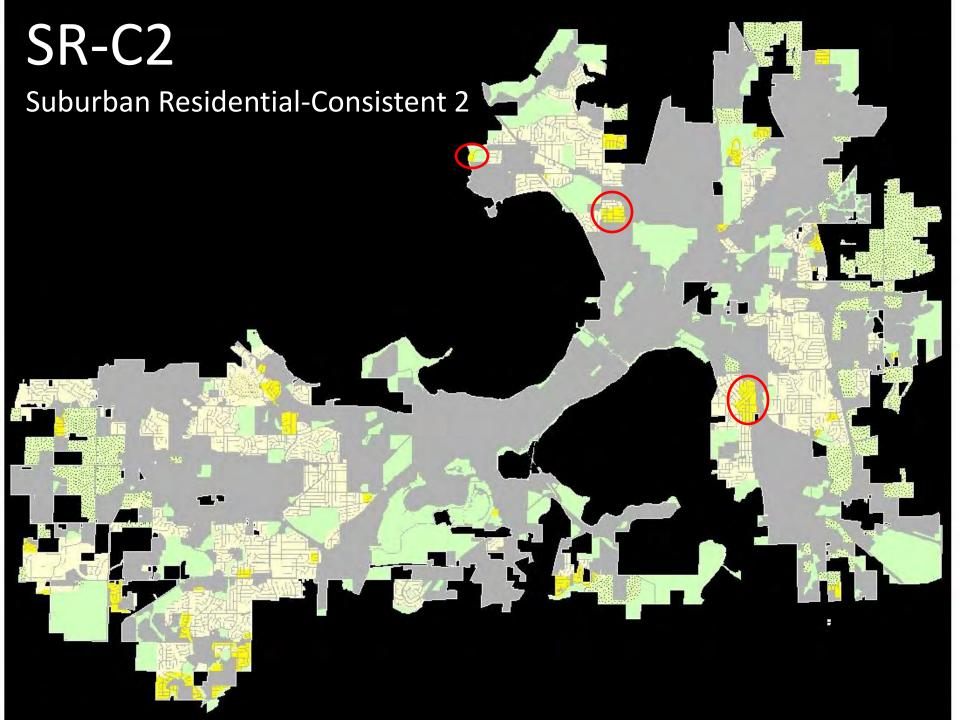





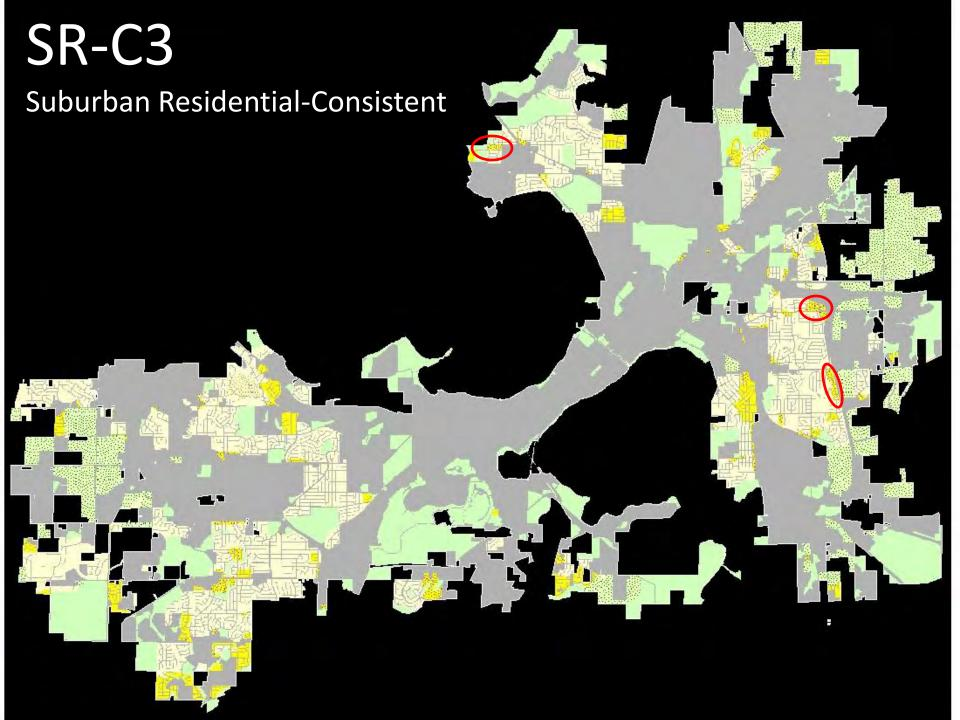





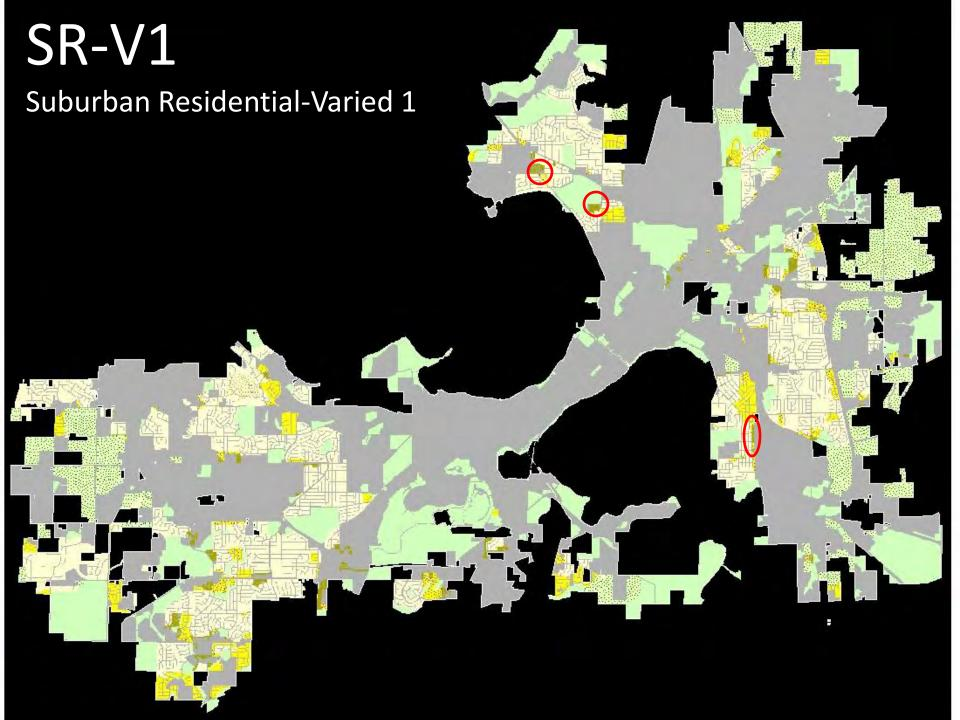




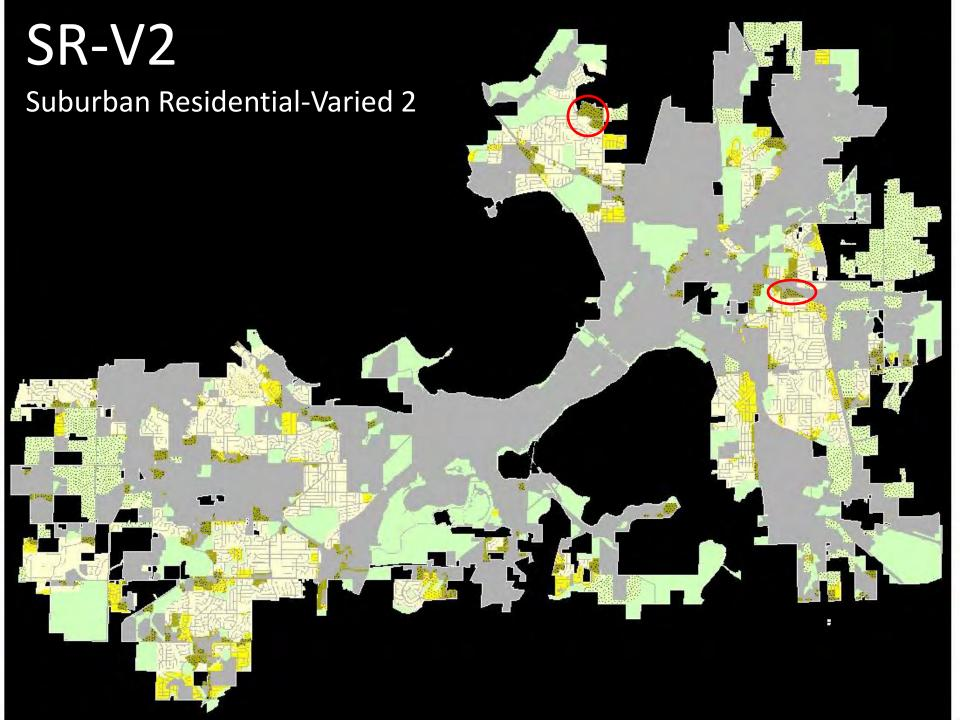




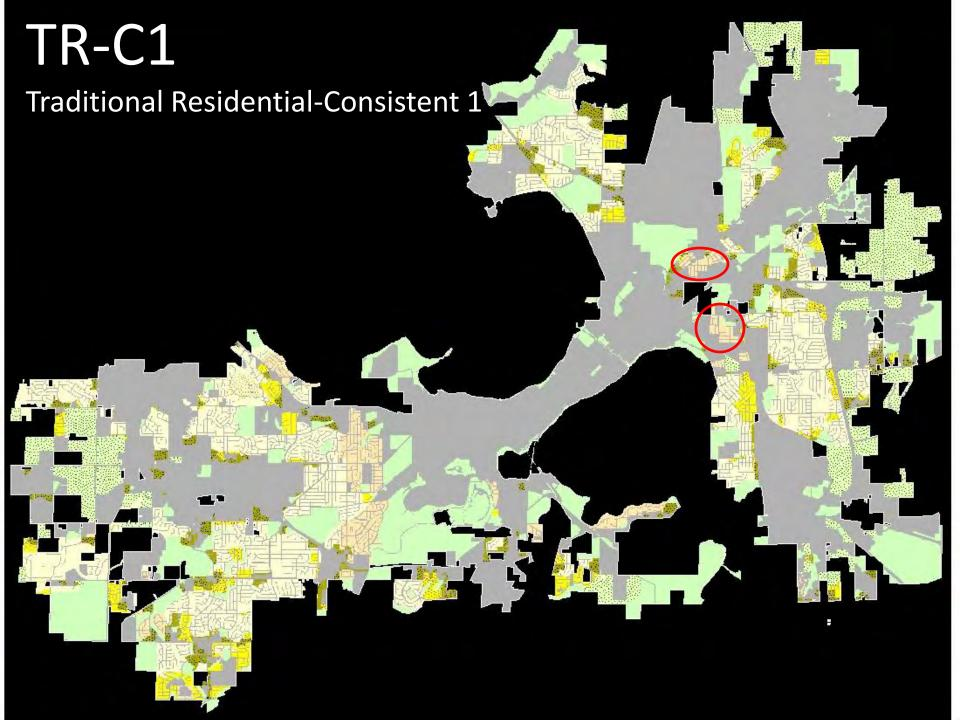




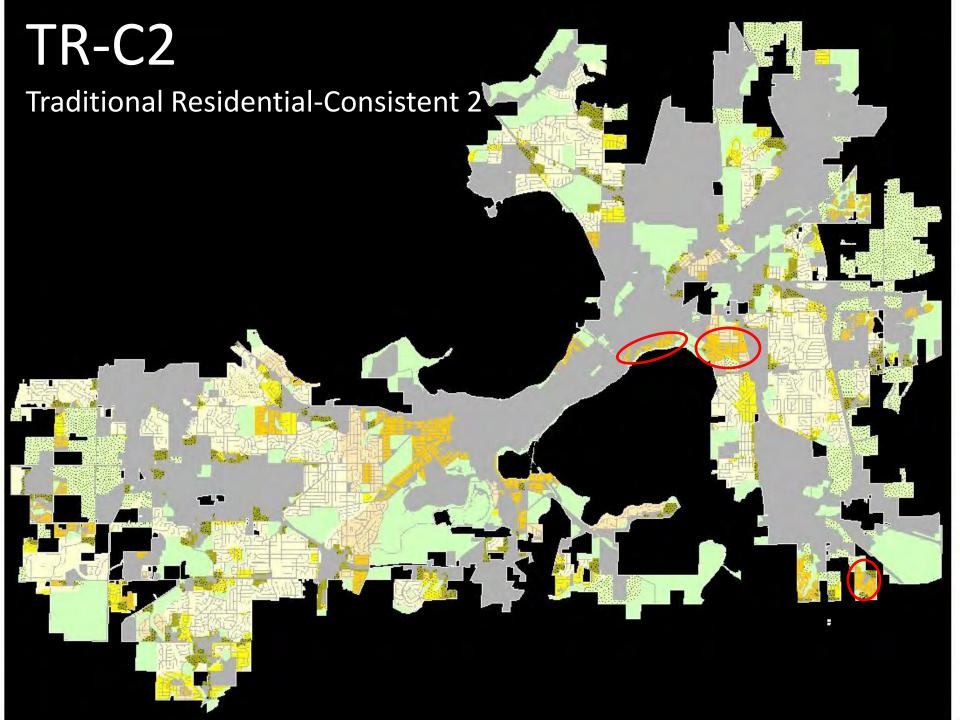





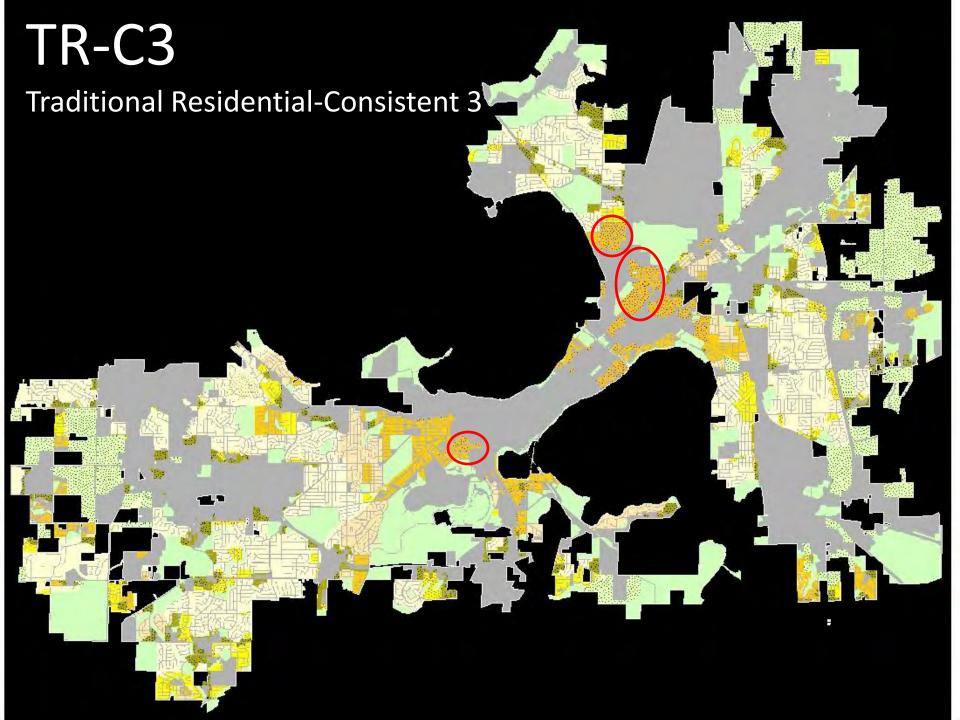





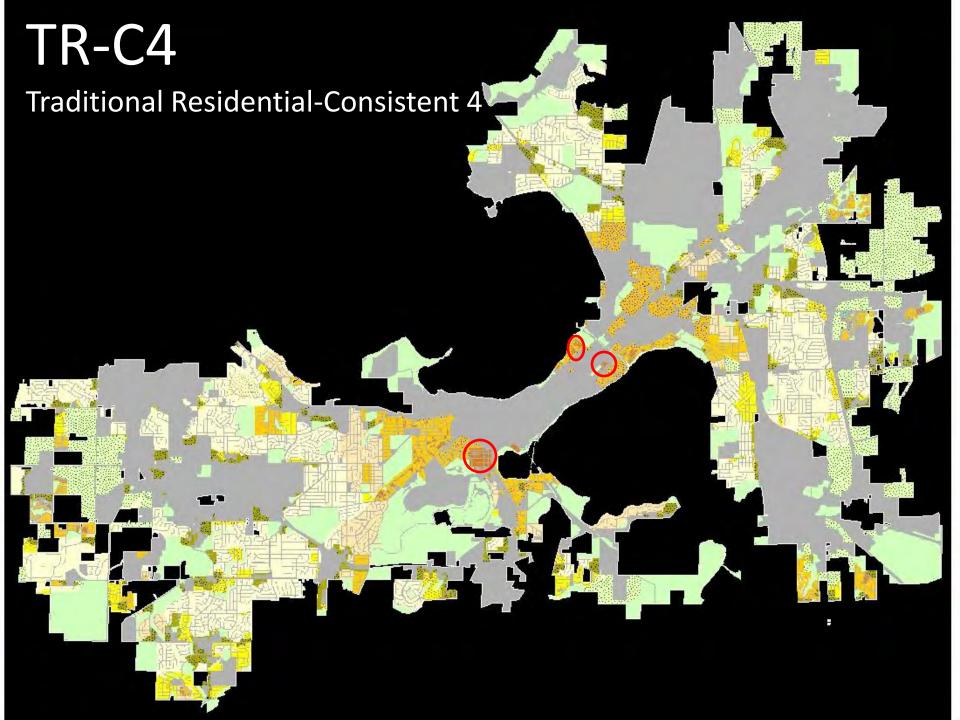




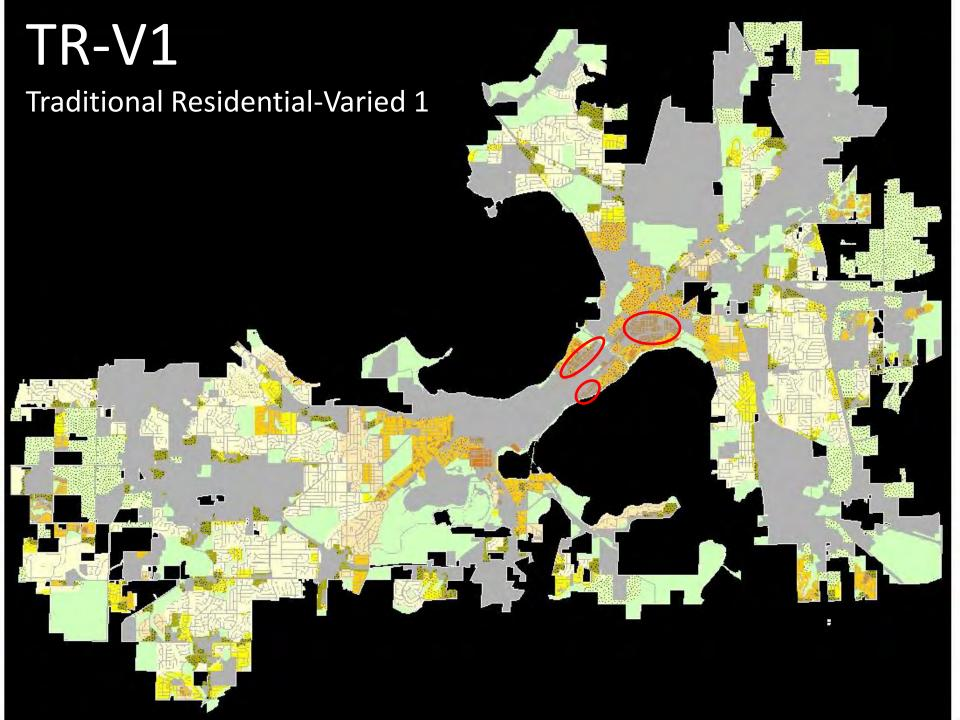





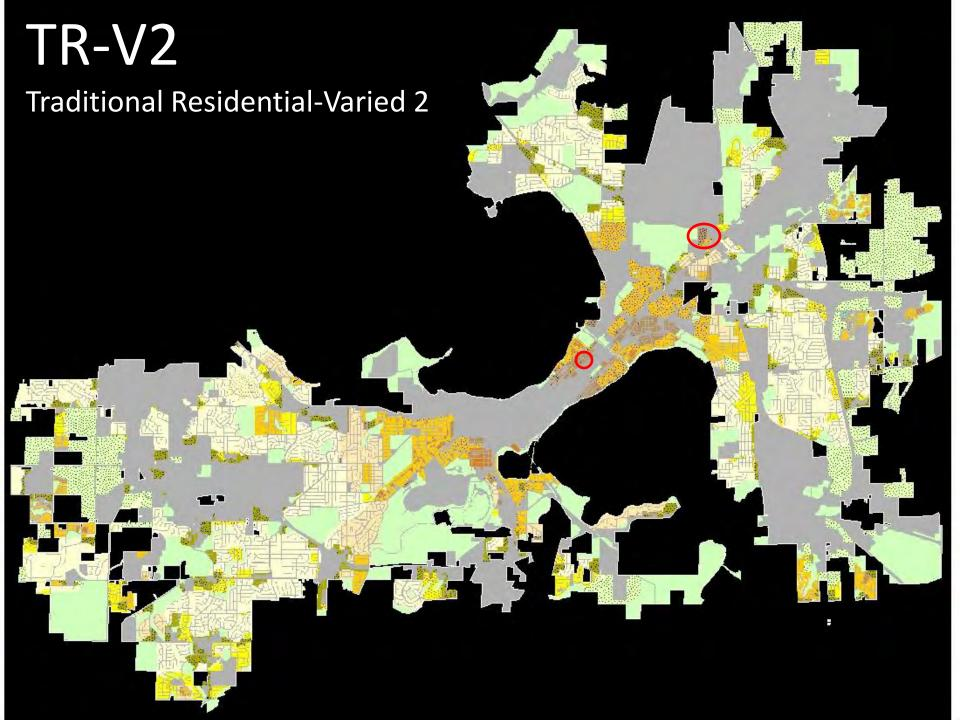




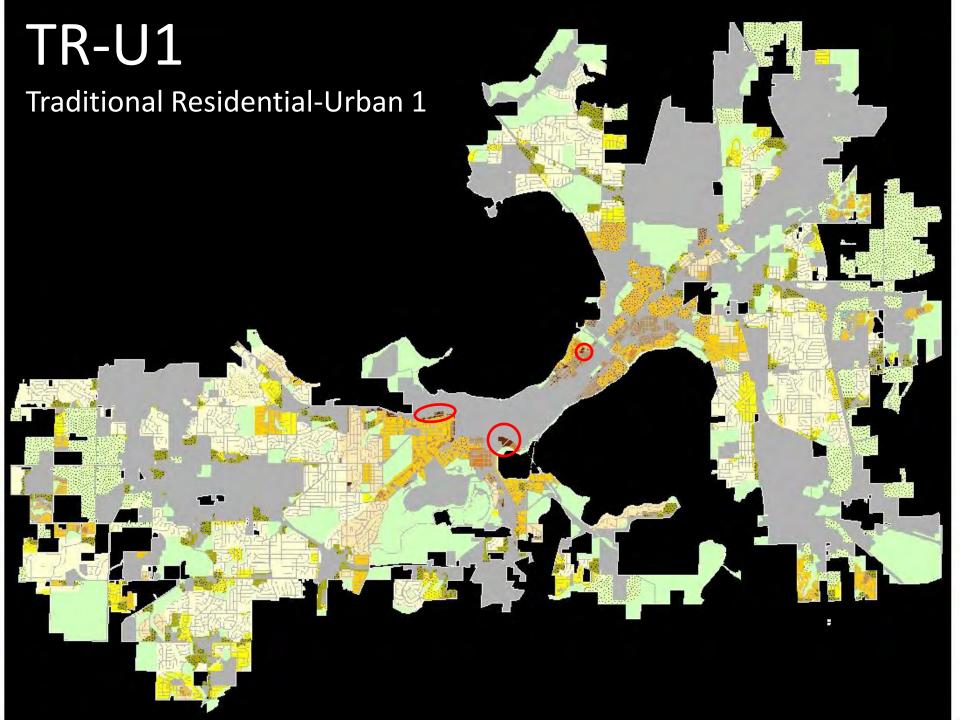




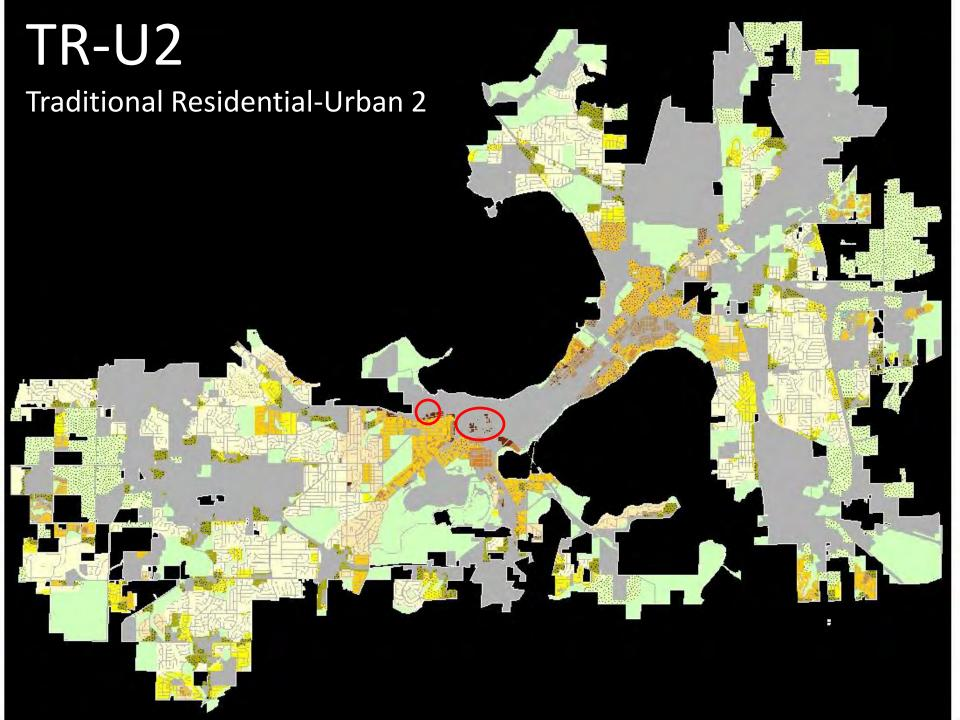


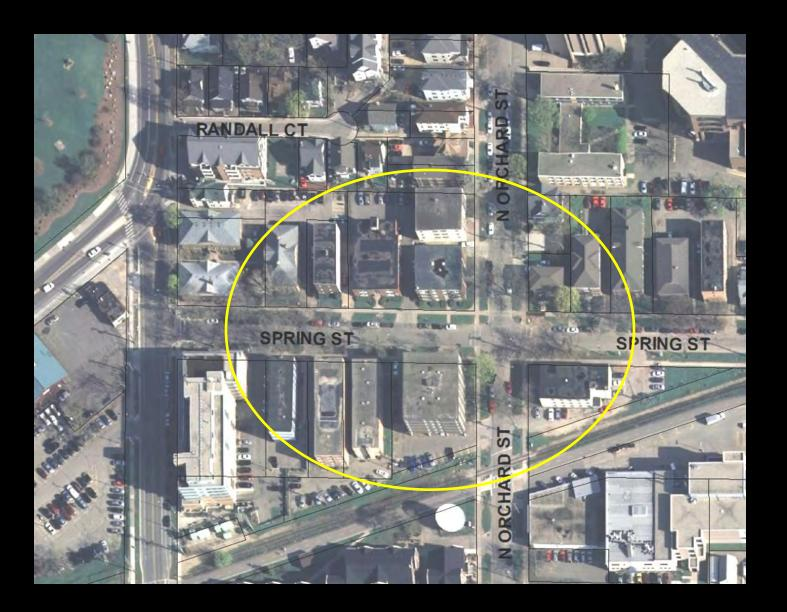


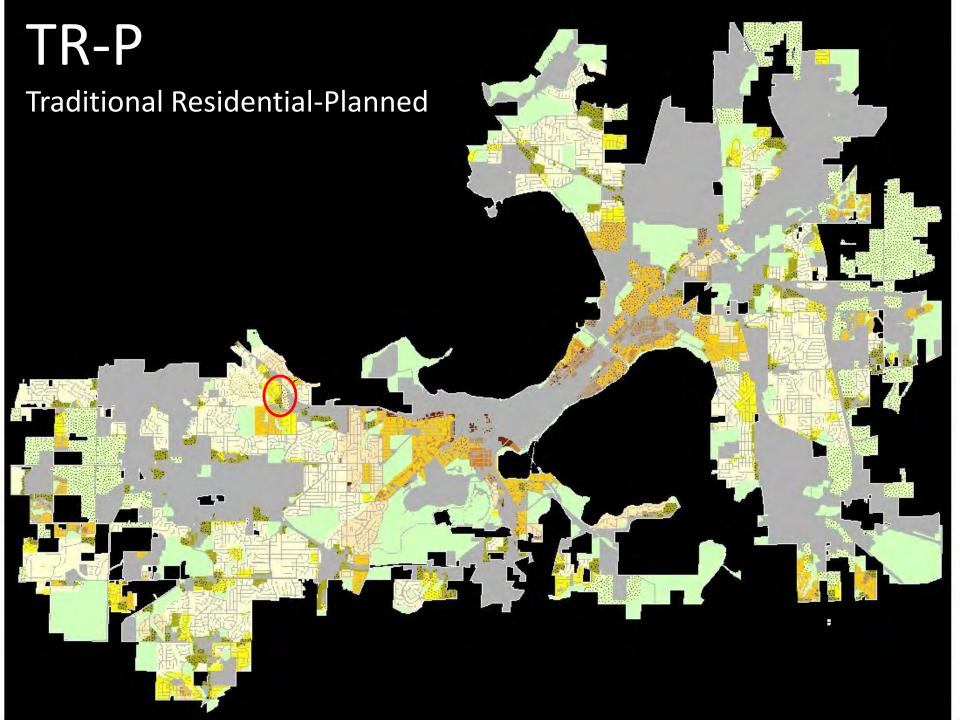




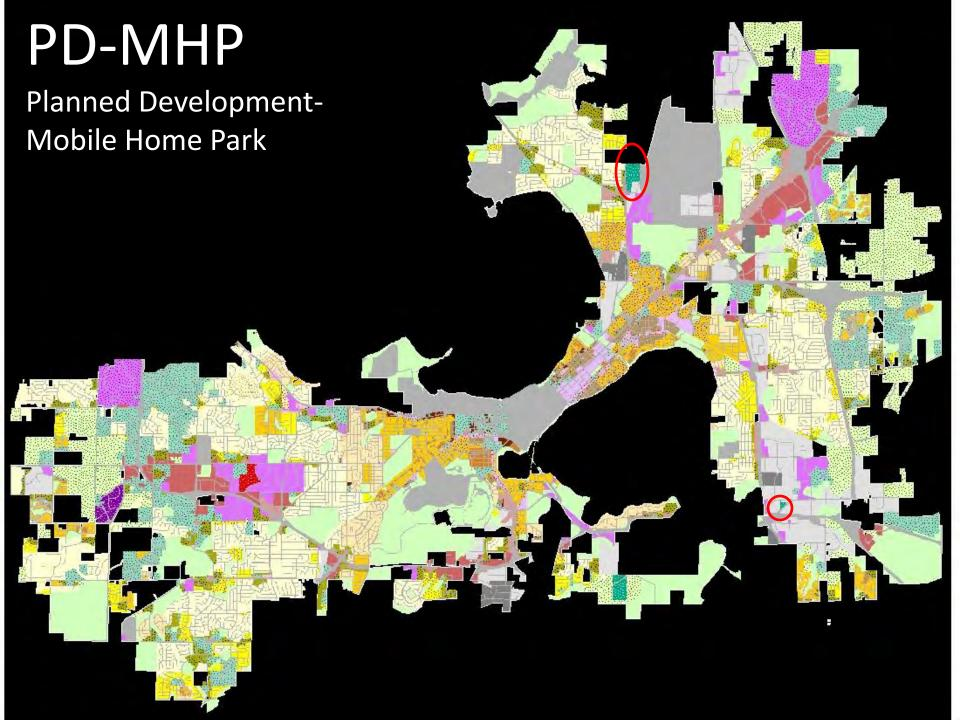


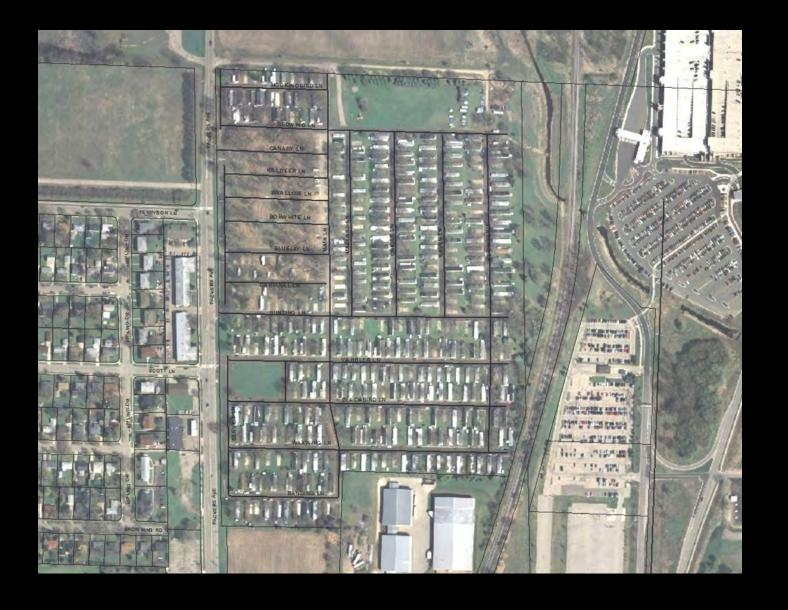










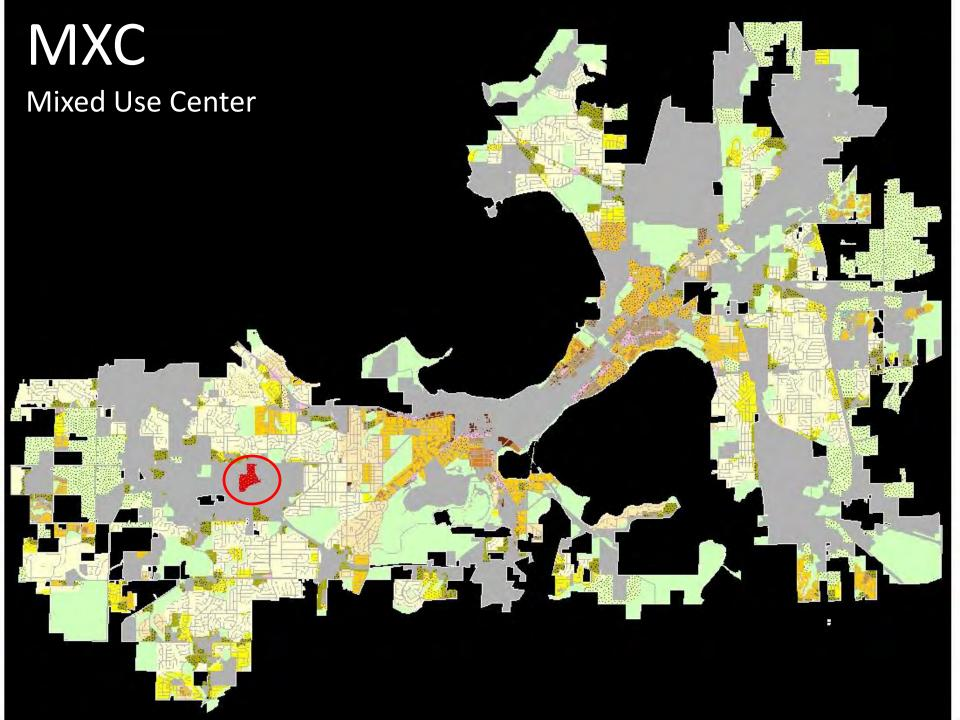


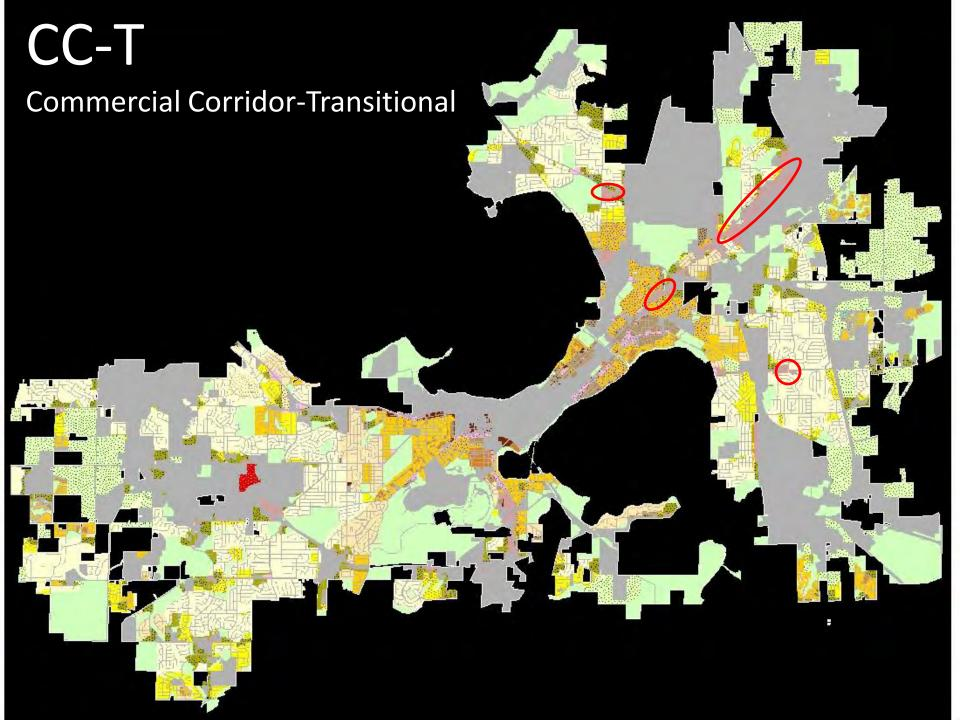




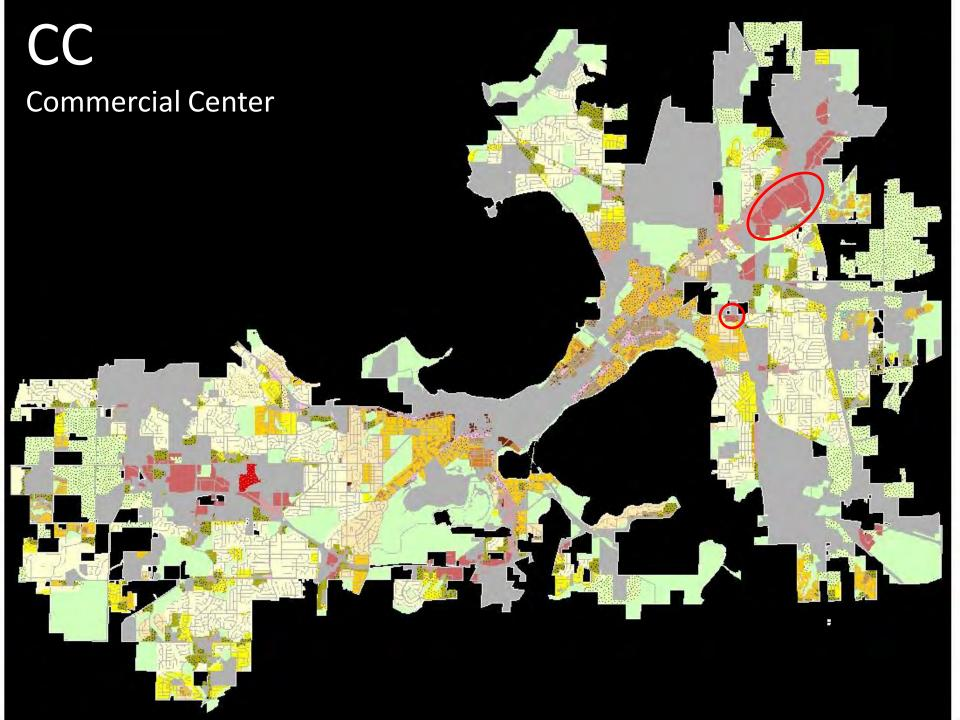






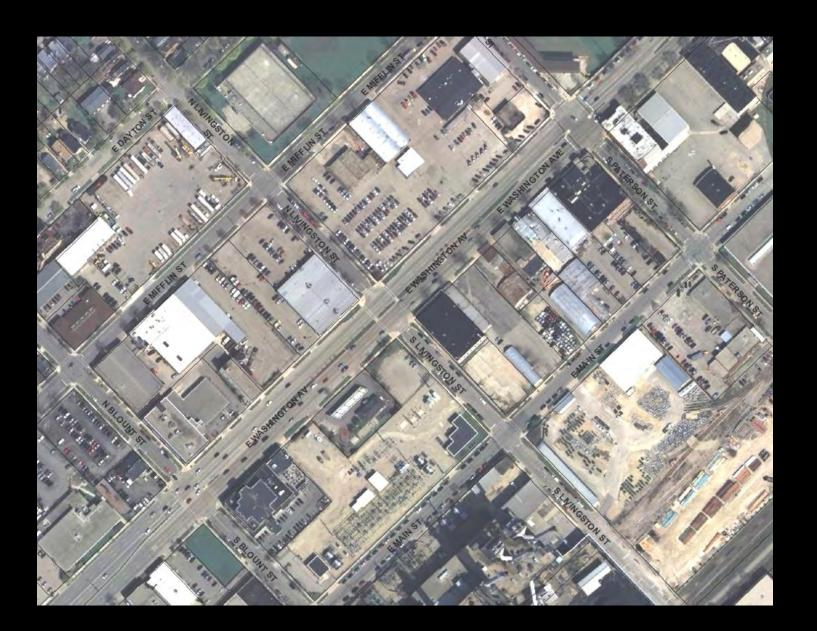




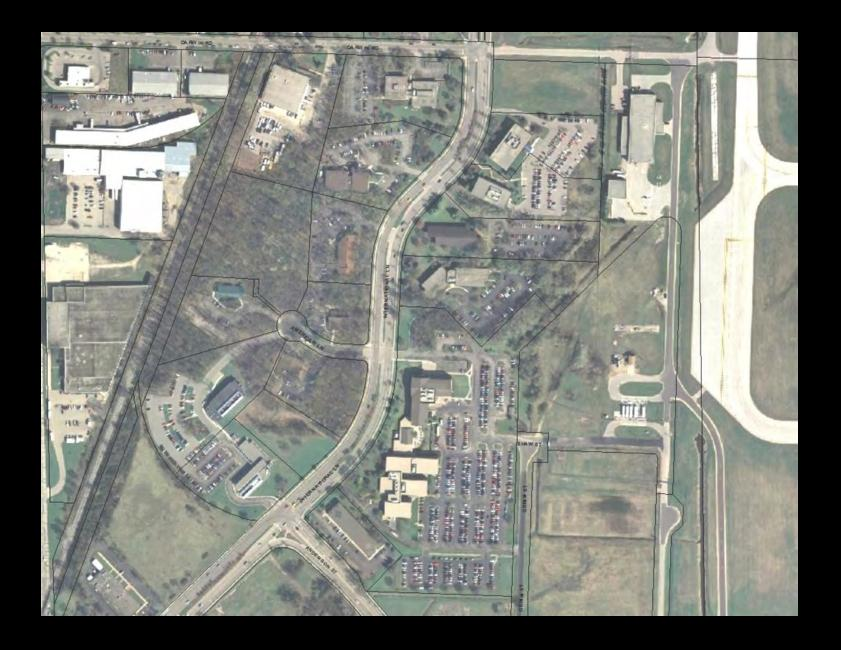








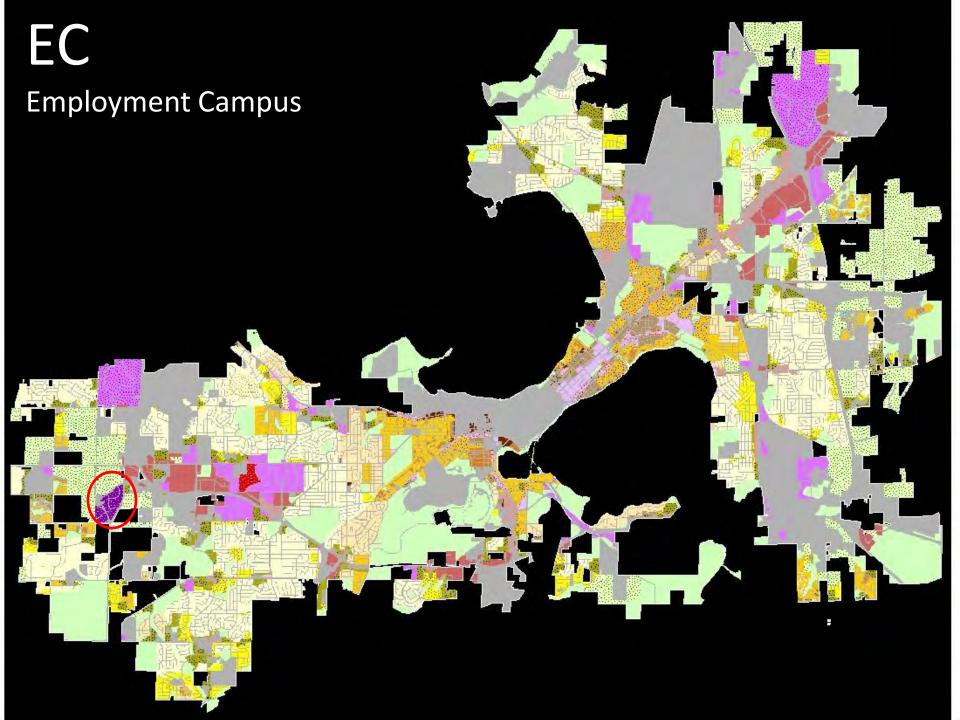




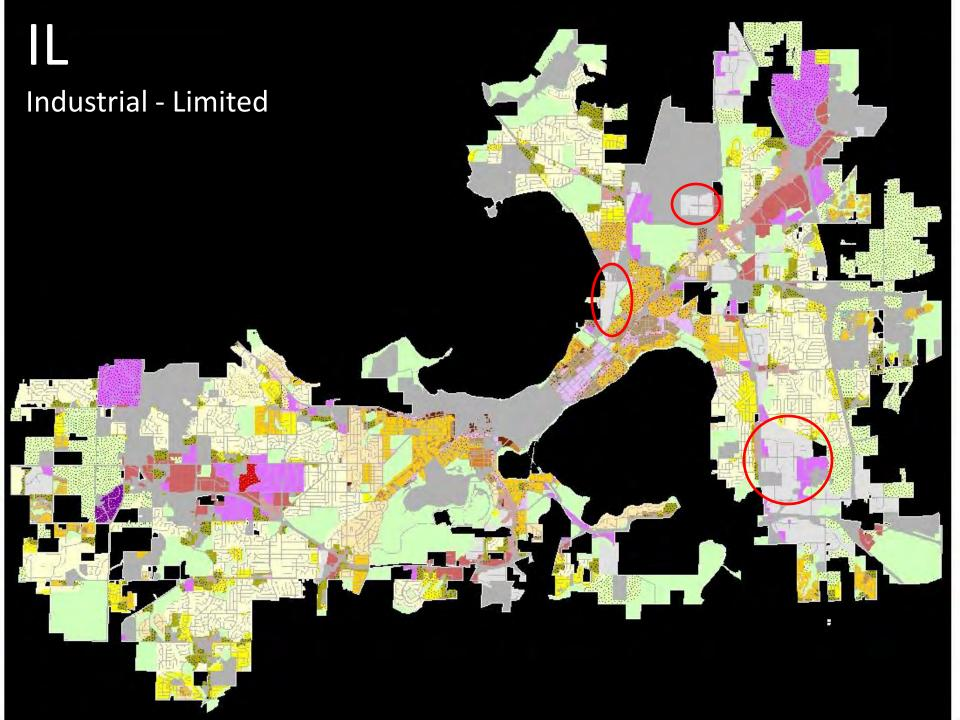





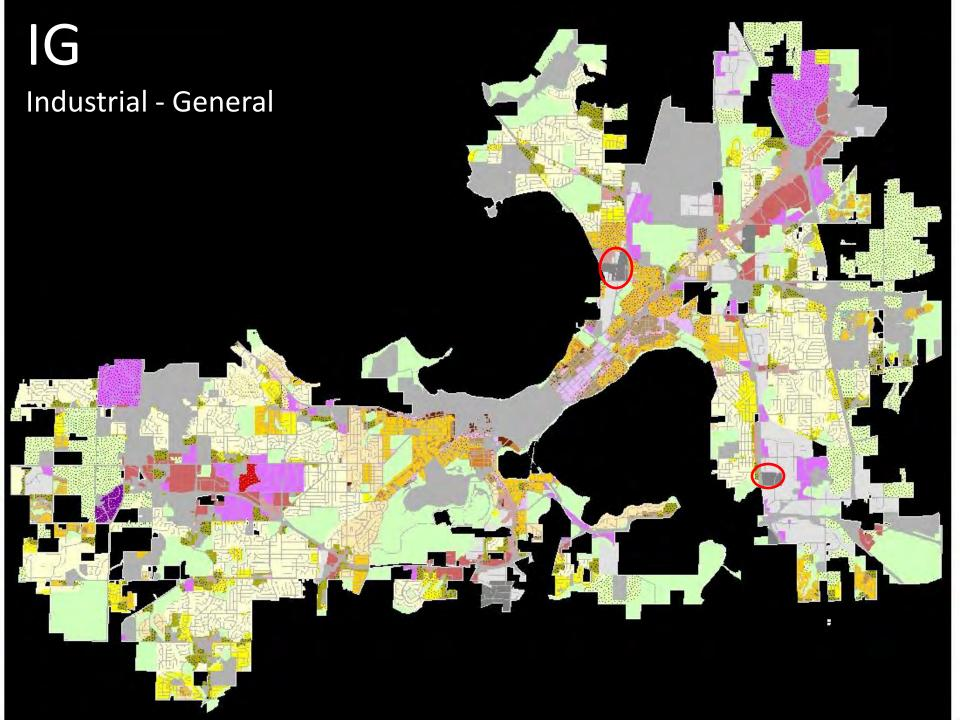




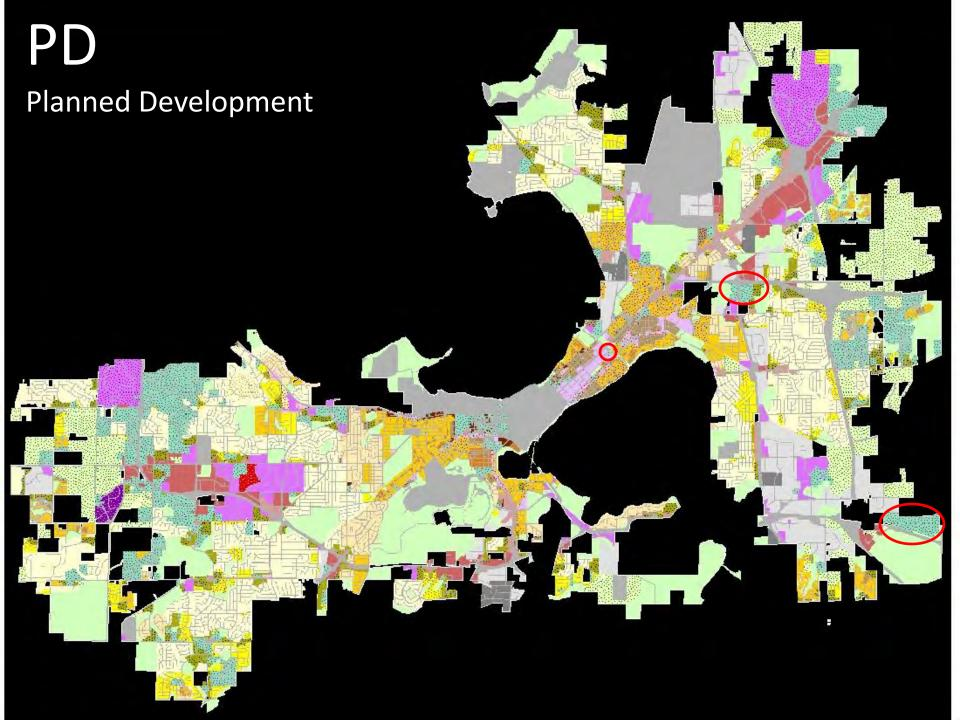


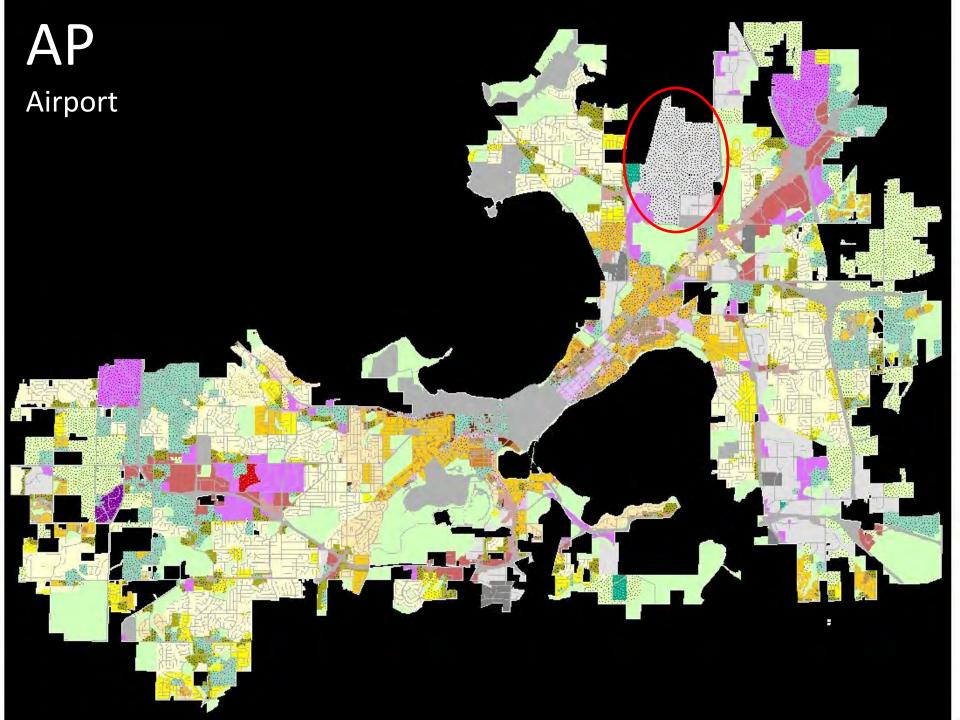




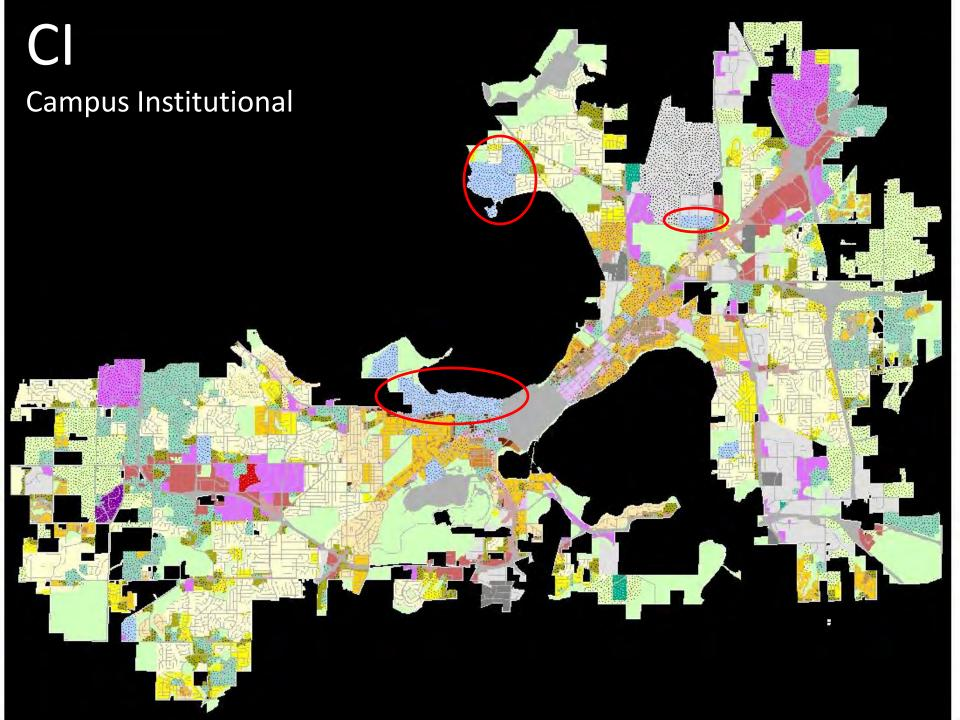














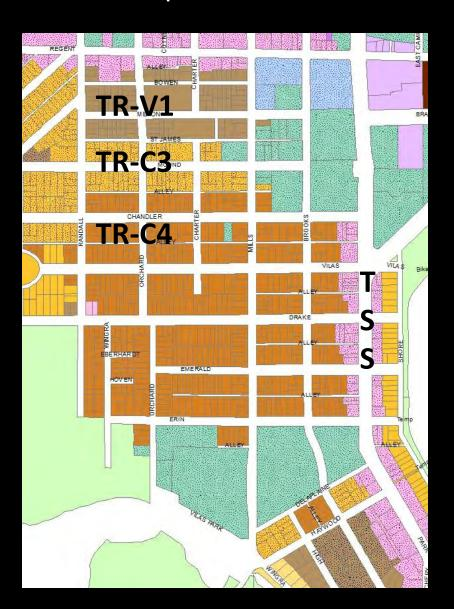


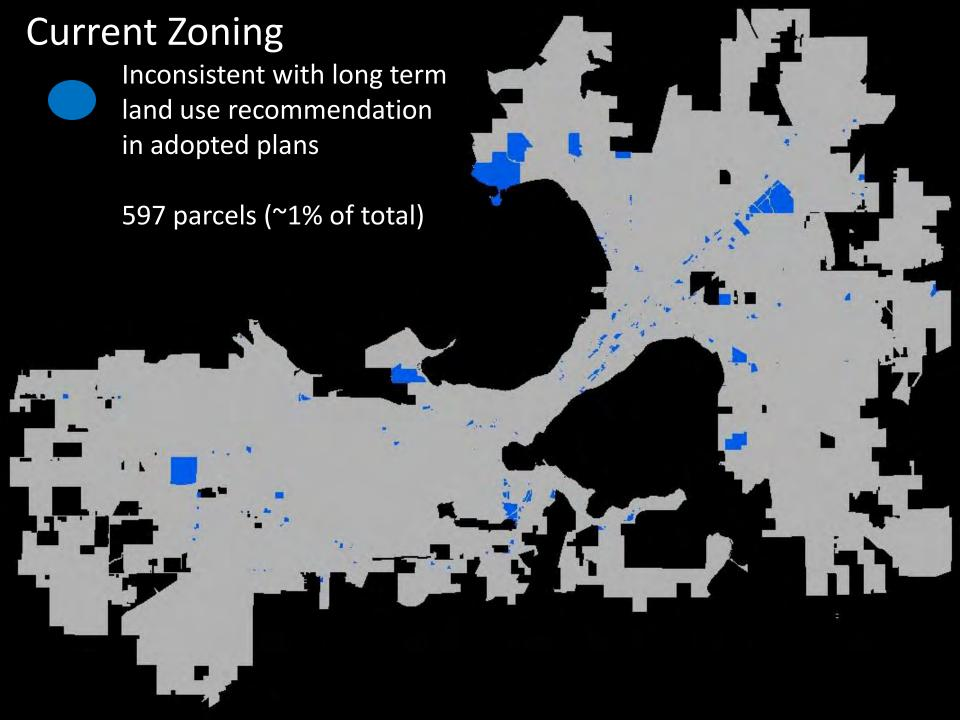
Example:

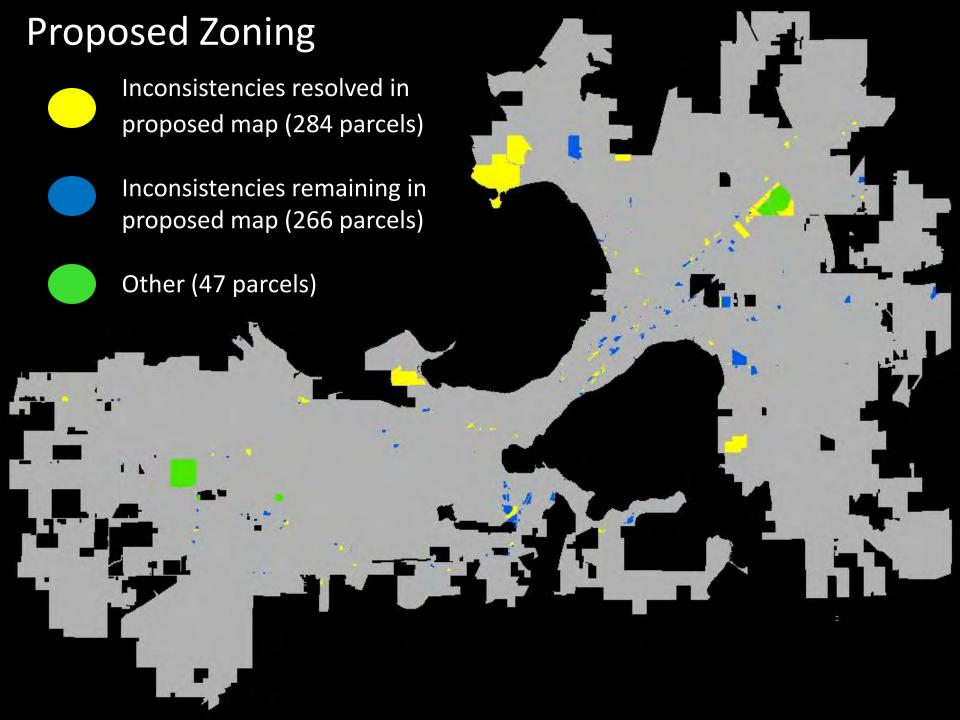
Greenbush Neighborhood Plan: Zoning Recommendations



Proposed Districts







Questions and Discussion

