### STREET USE (SPECIAL EVENT) PERMIT APPLICATION

Applicant	Contact During Event
Shane Burgess	Shane Burgess
Wisconsin Athletics	Wisconsin Athletics
601 W Dayton Street Madison, WI 53715	601 W Dayton Street Madison, WI 53715
Email: Spb@athletics.Wisc.Edu	Email Spb@athletics.Wisc.Edu
Phone: (608) 220-5704	Phone: (608) 220-5704

### **Event Information**

Name of Event: Crazyleg	s Classic	Ev	vent Type: One Day
Estimated Attendance:	8000	ls	this a new event:
Event Additional Inform	nation		
Run/Walk:	Ŋ	Music/Concert:	
Festival:		Rally:	
Parade:		Posting no park	king signs or bagging meters?
Other:			
If other, please describe:			

### Site Map

Each event application must include a detailed event site map with the following items a applicable:

- Accessible paths for wheelchairs as well as disabled parking spaces
- Dumpsters
- Emergency vehicle access lanes (minimum of 20')
- Event Perimeter
- Garbage and Recycling cleanup and trash/recycling plans are required with the site map
- Portable toilets
- Signage
- Stages
- Temporary Structures
- Tents
- Vendors

A helpful online resource for route mapping is: Map My Run

I understand I must attach site map and route map with this application, if applicable:

# **Location Information**

Capitol Square:	
State Street Mall (700/900):	
30 on the Square:	
Other:	
Street Names and Block Numbers:	Full course included in Map My Run links

## **Event Dates**

Setup Date	Setup Time	Event Start Date	Event Start Time	Event End Date	Event End Time	Cleanup Completed Date	Cleanup Completed Time	Rain Date
04/27/2024	5:00 AM	04/27/2024	9:50 AM	04/27/2024	12:00 PM	04/27/2024	3:00 PM	

# Temporary (Picnic/Beer) Licenses

Visit the <u>City of Madison City Clerk's Office</u> website	under heading "Temporary Picnic/Beer License" to apply.
Will beer/wine be sold?(\$): No	
Will beer/wine be served (Free of charge)?:	Νο
I understand that a Certificate of Insurance with City of Madison as additional insured, is required	
I understand I must apply for Temporary (Picnic/ sell beer/wine for this event:	/Beer) License to serve or □
If the Temporary (Picnic/Beer) License is denied	I will the event occur?: No

## Street Use Event Vending License

If food will be sold please visit the Public Health - Madison & Dane County website.	
I understand a Special Event License Application listing the vendors and their Sellers ID# is required:	
Will food and/or merchandise be sold?(\$):	
Estimate number of vendors:	

### **Public Amplification Permit**

If public amplification is needed it must be kept to a reasonable level at all times and must end by 11 pm.

Will there be Public Amplification?(\$):

Start Date	Start Time	End Date	End Time	Rain Date
04/27/2024	9:00 AM	04/27/2024	10:15 AM	

### SAFETY AND SECURITY

- Complete the Emergency Action Plan (EAP) template below to provide information about the safety plan for your event.
- For large events, contact <u>Madison Fire</u> prior to submitting the street use permit application, so they can review and make recommendations for additional emergency plan requirements.
- At the review of the street use permit application, Police and Fire Department representatives may
  also require <u>Special Duty Police Officers</u> or Fire Inspector staffing at your event. If MPD designates
  an event as a District Event, the organizer must
  contact <u>Central District MPD</u>, (608) 266-4482, regarding Madison Police requirements for the event.

### Emergency Action Plan PDF/ MS Word

#### **RUN/WALK EVENTS**

For run/walk events, organizers are strongly encouraged to contact <u>Police</u>, <u>Traffic Engineering</u> and <u>Madison</u> <u>Metro</u> prior to submitting an application so these agencies can review and make recommendations on the proposed route(s).

I understand that I must submit the Emergency Action Plan:

### Equipment Rental - Downtown events only.

Will you need equipment	t rental from the	City of Madison?(\$):	No	
Trash Barrels:	0			
Recycling Barrels:	0			
Dumpsters:	0			
Electrical Adaptors:	0			
Markating				

Marketing

Conditional approval of the event is required before promoting, marketing or advertising the event.

Do you want this included in the Madison Parks calendar of events?:

No	
----	--

Event Website:

Notes:

### Acknowledgement

If a street use permit is issued for the event, the Applicant agrees to comply with all permit conditions, and understands that failure to comply with any condition or any violation of law may result in the immediate cancellation of the event

Further, the Applicant is legally responsible and financially liable to the City of Madison for all city fees and costs associated with the overall organization, management, and implementation of the event and its related activities and maintains ultimate liability for payment of all fees and costs assessed by the City of Madison.

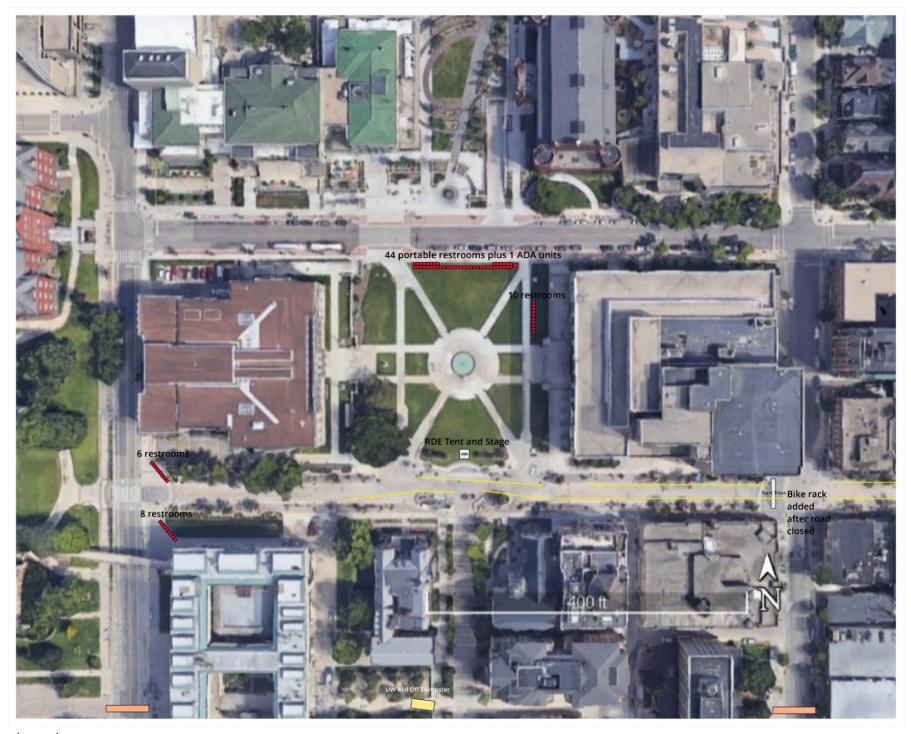
I have read the Acknowledgement:

#### Indemnification

THE APPLICANT FOR A STREET USE PERMIT SHALL AGREE TO INDEMNIFY, DEFEND, AND HOLD THE CITY AND ITS EMPLOYEES AND AGENTS HARMLESS AGAINST ALL CLAIMS, LIABILITY, LOSS, DAMAGE, OR EXPENSE INCURRED BY THE CITY ON ACCOUNT OF ANY INJURY TO OR DEATH OF ANY PERSON OR ANY DAMAGE TO PROPERTY CAUSED BY OR RESULTING FROM THE ACTIVITIES FOR WHICH THE PERMIT IS GRANTED.

I have read the Acknowledgement:

Signature		
By initialing, I/we waive the 21-day decision requirement :	SPB	
Signature:	Shane Burgess	
Date:	02/14/2024	

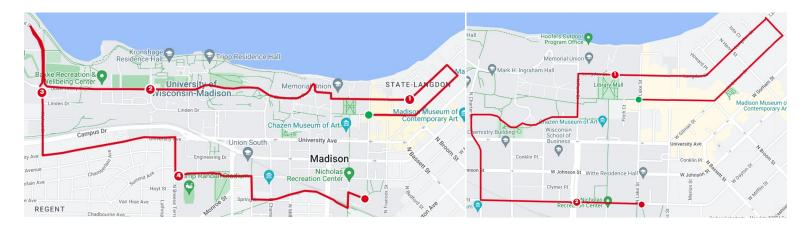


50 Feet

# **CRAZYLEGS CLASSIC COURSES**


# 8K RUN: 9:50 AM WHEELCHAIR START / 10:00 AM RUN START

- 1. Line up on Library Mall behind appropriate pace signage
- 2. Start at the intersection of State Street and N. Lake Street
- 3. Continue up State Street
- 4. Left on Gilman Street
- 5. Left on Carroll Street
- 6. Left on Langdon Street
- 7. Right on North Park Street
- 8. Left on Observatory Drive
- 9. Right on Walnut Street
- 10. U Turn in Lot 60 (water stop and restroom location)
- 11. Continue on Walnut Street in front of UW Track (west lane)
- 12. Left on University Avenue (stay in west bound lane)
- 13. Right onto Breese Terrace (stay in east bound lane)
- 14. Left through Ho Chunk Gates
- 15. Continue through Camp Randall Arch onto Dayton Street
- 16. Right onto Orchard Street
- 17. Left onto Spring Street
- 18. Merge onto Bike Path
- 19. Right down Bike Path towards East Campus Mall
- 20. Left onto East Campus Mall
- 21. Right at LaBahn Arena to the Kohl Center



# 2 MILE WALK: 10:20 AM START

- 1. Staging on Library Mall behind runners
- 2. Start at the intersection of State Street and N. Lake Street
- 3. Continue up State Street
- 4. Left on W. Gilman Street
- 5. Left on N. Henry Street
- 6. Left on Langdon Street
- 7. Left on N. Park Street
- 8. Right on Lathrop Drive
- 9. Walk west through campus buildings
- 10. Left on N. Charter Street—obey traffic signals and merge onto sidewalks
- 11. Left on E. Dayton Street
- 12. Cross Park Street
- 13. Follow route up towards Kohl Center



50 Feet

# EMERGENCY ACTION PLAN (EAP)

### I. GENERAL

The "Crazylegs Classic" will be held Saturday, April 27, 2024 at starting at Library Mall, winding through UW Campus, and ending outside Camp Randall Stadium.

### II. PURPOSE

- A. This emergency action plan predetermines actions to take before and during the "Crazylegs Classic" (hereinafter referred to as the event) in response to an emergency or otherwise hazardous condition. These actions will be taken by organizers, management, personnel, and attendees. These actions represent those required prior to the event in preparation for and those required during an emergency.
- B. Flexibility must be exercised when implementing this plan because of the wide variety of potential hazards that exist for this event. These hazards include, but are not limited to, Fire, Medical Emergencies, Severe Weather, or situations where Law Enforcement is required.

### III. ASSUMPTIONS

The possibility of an occurrence of an emergency is present at this event. The types of emergencies possible are various and could require the response of Fire & Rescue, Emergency Medical Services, and Police.

### IV. BASIC PLAN

### A. Emergency Action Plan (EAP) Event Representative

1. The EAP event representative will be identified as the point of contact for all communications regarding the event. This person is identified as Shane Burgess - Director of Event Opertations, UW Athletics / Lt. Adam Boardman - Special Events Lieutenant, UWPD / Ryan Griessmeyer - Race Director, Race Day Events.

### B. Emergency Notification

- 1. In the event of an emergency, notification of the emergency will be through the use of 911. The caller should have the following information available to the 911 operator: nature of emergency, location, and contact person with callback number.
- 2. We 🛛 will / 🗌 will not have on-site EMS (MFD, UW Health Physicians, UW Athletics Nurses)
- 3. We 🖾 will / 🗍 will not have on-site Police or Security (MPD and UWPD with Unified Command at the Kohl Centerl)

### C. Severe Weather

- 1. Weather forecasts and current conditions can be monitored through the <u>National Weather</u> <u>Service's Madison Weather Forecast website</u>.
- 2. Before the event If severe weather is predicted prior to the event, the EAP event representative will evaluate the conditions and determine if the event will remain scheduled. The EAP event representative or his/her designee will be identified as such Shane Burgess Director of Event Opertations, UW Athletics / Lt. Adam Boardman Special Events Lieutenant, UWPD / Ryan Griessmeyer Race Director, Race Day Events and will be responsible to monitor the weather conditions before and during the event.
- 3. During the event If severe weather occurs during the event, the EAP event representative or his/her designee Shane Burgess Director of Event Opertations, UW Athletics / Lt. Adam Boardman Special Events Lieutenant, UWPD / Ryan Griessmeyer Race Director, Race Day Events will make notification to those attending the event that a hazardous weather condition exists and direct them to shelter.
- 4. There are very limited provisions for sheltering participants in the event of severe weather.
- 5. This event will follow the 30-30 Rule for lightning. If lightning is observed and thunder is heard within 30 seconds, the event will be delayed until 30 minutes have passed since thunder was last heard.

- D. Fire
  - 1. If a specific hazard has been identified as an increased risk of fire at this event, event manager will work with the Fire Department to determine how to address the hazard.
  - 2. All event staff will be instructed on the safe use of Portable Fire Extinguishers.
  - 3. If cooking is intended, you must contact the fire department and
    - a) Must have a valid fire extinguisher, 2A10BC
      - b) Each space is allowed 1 LP tank per cooking device. All LP tanks are to be secured in an approved manner (tied, strapped, chained, etc.)
      - c) No cooking shall be allowed under a tent. Cooking shall be a minimum of 20' away from tents/canopies.
      - d) Cooking must be on a non-combustible surface (grease collection material generally required under cooking and food service areas)
  - 4. Fire Inspectors may be required to do an inspection of your event (depends on size and nature of the event), contact the Fire Department for guidelines
  - 5. All tents/canopies used for cooking shall have a FLAME SPREAD Certification attached to the tent.
  - 6. Should an incident occur that requires the Fire Department, 911 will be utilized to request this resource. The caller should have the following information available to the 911 operator: nature of emergency, location, and contact person with callback number.

### E. Medical Emergencies

- 1. As with any outdoor event, there is potential for injury to the participants. The types of injuries are various and include those that are heat related as well as traumatic injuries.
- 2. Event manager shall contact the Fire Department to determine if there is a need for on-site Emergency Medical Services at this event.
- 3. Should an incident occur that requires Emergency Medical Services to be called to this event, the caller will have the following information available to give to the 911 Center:
  - a) nature of emergency
  - b) precise location
  - c) contact person with callback number

### F. Law Enforcement

- The need for constant Law Enforcement presence at this event
   has / has not been identified. Event manager shall contact the Police Department to determine if there is a need for Law Enforcement presence at this event
- 2. Should an incident occur that requires Law Enforcement, to be called to this event, the caller will have the following information available to give to the 911 Center:
  - a) nature of emergency
  - b) precise location
  - c) contact person with callback number

### G. Emergency Vehicle Access

- 1. Access for Emergency Vehicles will be maintained at all times.
- 2. 20' Fire Lanes are required to be kept open at events.
- 3. A 14' minimum height clearance requirement for anything that goes over a street or fire lane
- 4. Participants and spectators will be directed to park in approved areas and not to obstruct protective features, sidewalks or public throughways.
- 5. Crowd control will be managed by: MPD, UWPD, UW Athletic Department Staff and Course Marshal Volunteers.
- 6. Parking for vendor and staff vehicles will be: on their own.
- 7. Parking for attendee vehicles will be: on their own.

### V. CONTACT INFORMATION

Primary Contact	Shane Burgess	608-220-5704
Secondary Contact	Ryan Griessmeyer	608-444-2261
Emergency	Dane County 911 Center	911
Non-Emergency	Madison Fire Department	(608) 266-4420

Non-Emergency	Madison Police Department