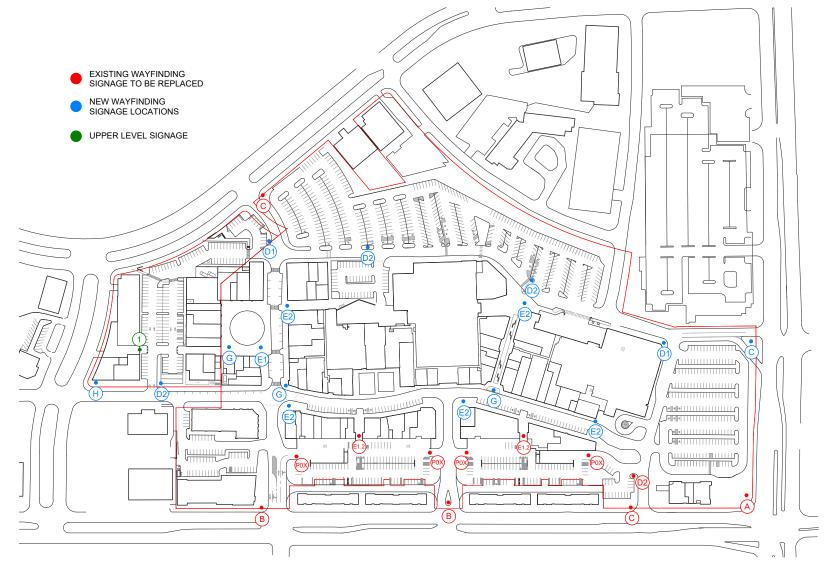
Hilldale Comprehensive Sign Plan



WS DEVELOPMENT | HILLDALE | MADISON, WISCONSIN

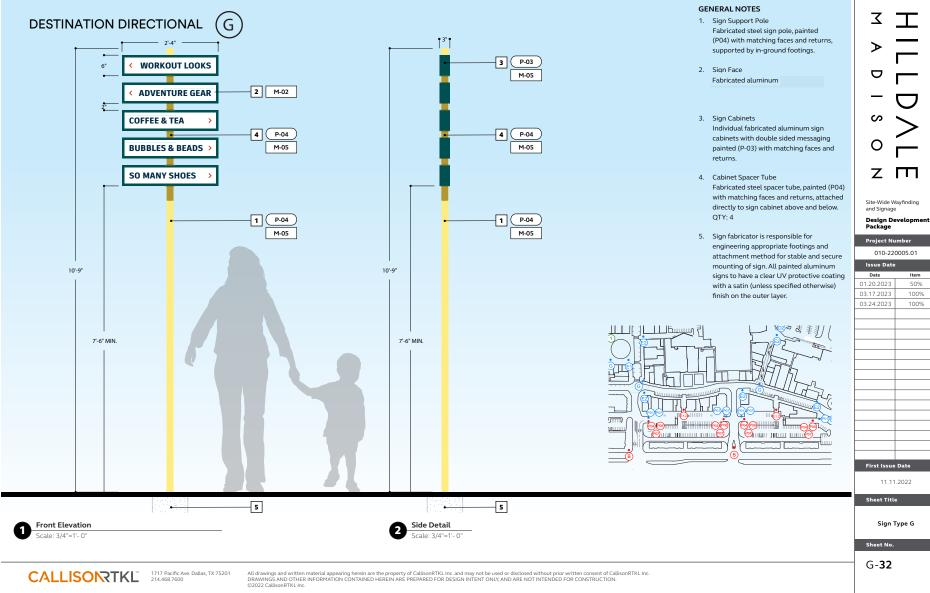
HILLDALE



WAYFINDING SIGNAGE LOCATION PLAN

NOTE: REPLACEMENT SIGNAGE NOT TO EXCEED HEIGHT OF PREVIOUS SIGNAGE/TO BE INSTALLED IN THE SAME LOCATION AS PREVIOUS SIGNAGE.





ГГ



NEW PROPOSED UPPER LEVEL SIGNAGE

BUILDING 500 North Elevation

Contents

SIGNAGE OUTLINE	3
PREVIOUSLY APPROVED SIGNAGE	5
HILLDALE PLACEMAKING SIGNAGE	
ORDINANCE CONFORMANCE	
PUBLIC WAYS DIAGRAM	
TENANT ELEVATION & SIGNAGE	
REVIEW & APPROVAL	
WINDOW SIGNAGE AS PRIMARY SIGN	7
NEW PROPOSED WAYFINDING SIGNAGE DESIGN	9
EXISTING WAYFINDING SIGNAGE PHOTOS	28
	20
NEW PROPOSED TENANT SIGNAGE	34



Signage Outline

PREVIOUSLY APPROVED SIGNAGE TO REMAIN

- Hilldale Wayfinding signage is allowed change of copy, with replacement to be an amendment to the CDR.
- Macy's East facade measures 241 square feet and West facade measures 328 square feet. Any signs replacing them may not exceed their current net size.

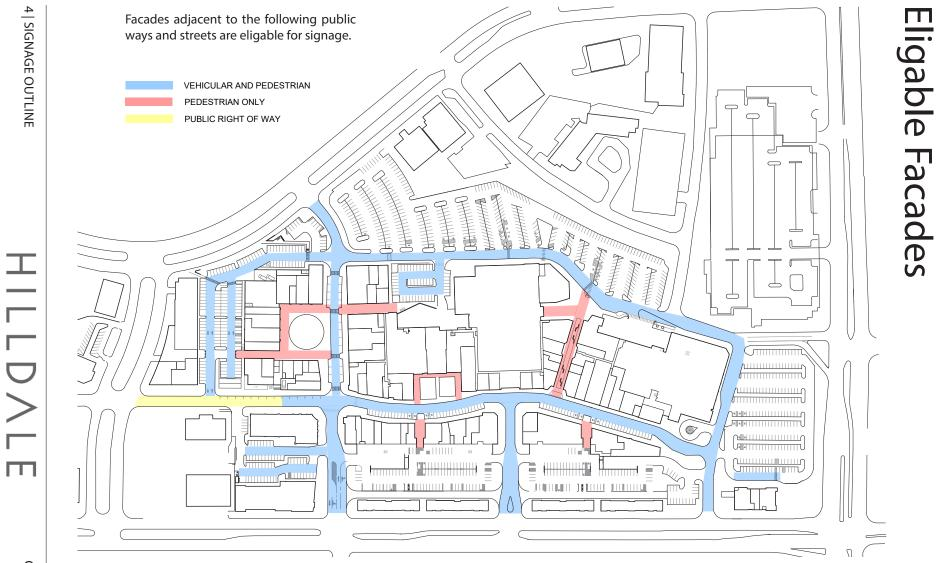
HILLDALE PLACEMAKING SIGNAGE

- Enclosed Tenant Elevation & Signage Map indicating Tenants who are permitted multiple signs; 1 on each Tenant elevation facing a "street" or public way. Not to exceed three signs per tenant.
- Tenant elevations shall be considered the facade of a building facing a Public Way, as defined in the Hilldale Sign Package.
- Enclosed Public Ways Map indicating all ways that face Public Ways shall be treated as public streets for the purposes of signable area
- Portable A-Frame signs are permitted on site.
- Lower Level Tenants are permitted one portable A-Frame sign for the collective lower level, in compliance with design requirements, at each entrance to the lower level.
- Each Tenant is permitted one portable A-Frame sign at each entrance. Maximum of two signs per tenant.
- Lower Level Directory Signage is permitted at double door entrance to the Lower Level, affixed to the north facing elevation. The overall size of the wall sign shall not exceed 94" x 211" and allows for 20% of signable area per tenant. Each tenant shall be permitted to display their name and one image, or logo, depicting their business. The color palette of the Lower Level Directory Signage shall remain consistent and complimentary with the colors around the property.
- All tenants are permitted vinyl window graphics not exceeding 20% of the total glazing area of the Tenant's storefront.
- All signage shall have landlord approval.

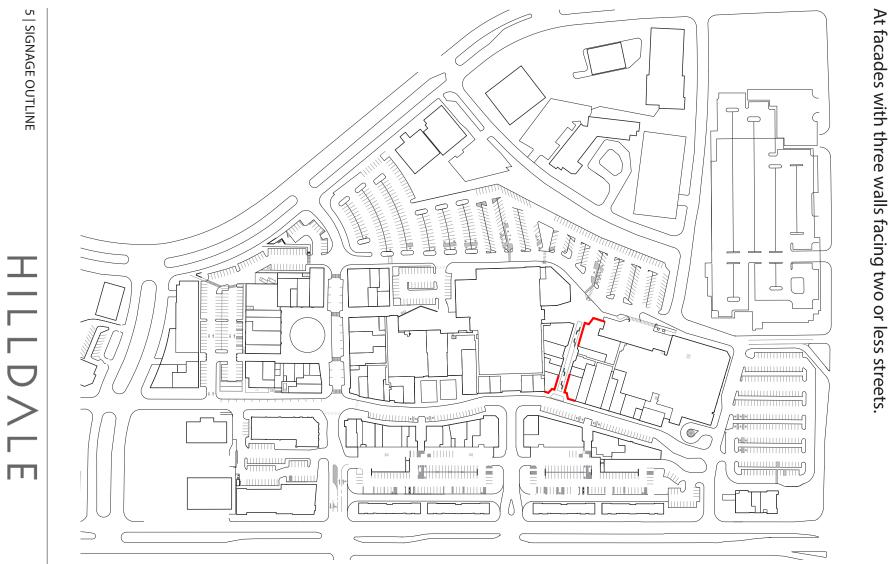
ORDINANCE CONFORMANCE

• Future signage submittal not specifically addressed by this document shall comply with the standards of Chapter 31 as it pertains to Group 2, Madison General Ordinances and conform with Urban Design District #6.

HILLDALE



>



Fenant Elevation & Signage

COMPREHENSIVE SIGN PLAN REVISED FEBRUARY 5, 2024

Review and Approval

- Complete signage shop drawings shall be submitted to Landlord for review and approval. Landlord will send the City notice of approval for the sign.
- The City of Madison may also require review and approval of specific sign types, Landlord to notify Tenant if this review and approval is required.




WINDOW SIGNAGE AS PRIMARY SIGN

- Tenant storefront "Window Signage" may be tenant's primary sign located on glazing.
- Signs may be fabricated or 2D applied.
- 2D Window Signage: Permit not required, provided it meets standers in chapter 31.
- 3D Window Signage: Permit required for signage mechanically fastened to raceway or mullion system (above or below), adhered to the glazing directly, and other similar attachment types as above. Similar Window Signage is permissible at the discretion of the Zoning Administrator and UDC Secretary.
- Signs may be illuminated or not illuminated.
- Height of signs shall be dictated by individual tenant storefront.
- Window signs may not exceed 30% of total glazing.
- Logos shall be allowed as tenant primary sign.
- Tenant Primary Signage shall not be allowed to cross over from glazing onto tenant neutral surround.
- Tenant will be limited to either a Window Sign or a Façade Sign for their primary signage (not both).
- Window Signs shall not exceed 30 square feet.

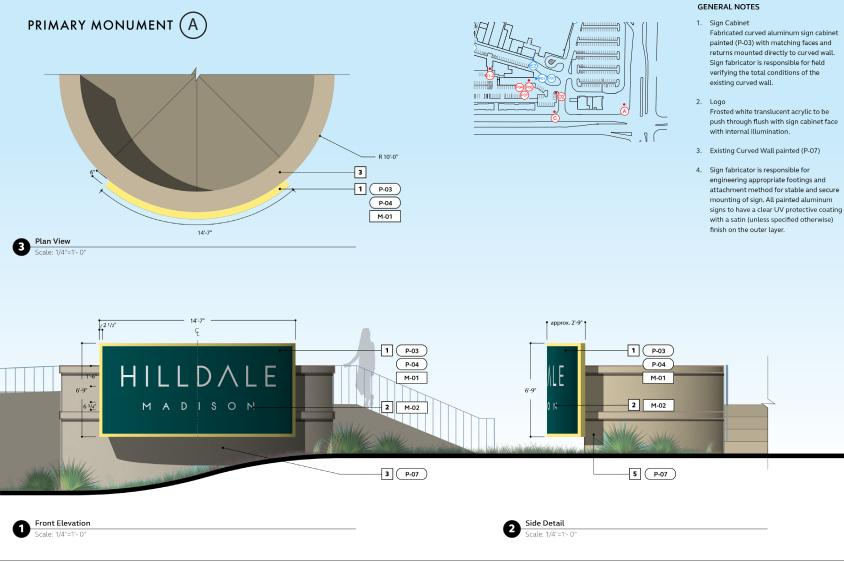
EXAMPLES OF 3D PRIMARY WINDOW SIGNS





WAYFINDING SIGNAGE LOCATION PLAN

NOTE: REPLACEMENT SIGNAGE NOT TO EXCEED HEIGHT OF PREVIOUS SIGNAGE/TO BE INSTALLED IN THE SAME LOCATION AS PREVIOUS SIGNAGE.




CALLISORTKL[™] 1717 Pacific Ave. Dallas, TX 75201 214.468.7600

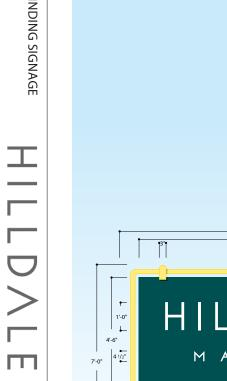
All drawings and written material appearing herein are the property of CallisonRTKL Inc. and may not be used or disclosed without prior written consent of CallisonRTKL Inc DRAWINGS AND OTHER INFORMATION CONTAINED HEREIN ARE PREPARED FOR DESIGN INTENT ONLY, AND ARE NOT INTENDED FOR CONSTRUCTION. ©2022 CallisonRTKL Inc.

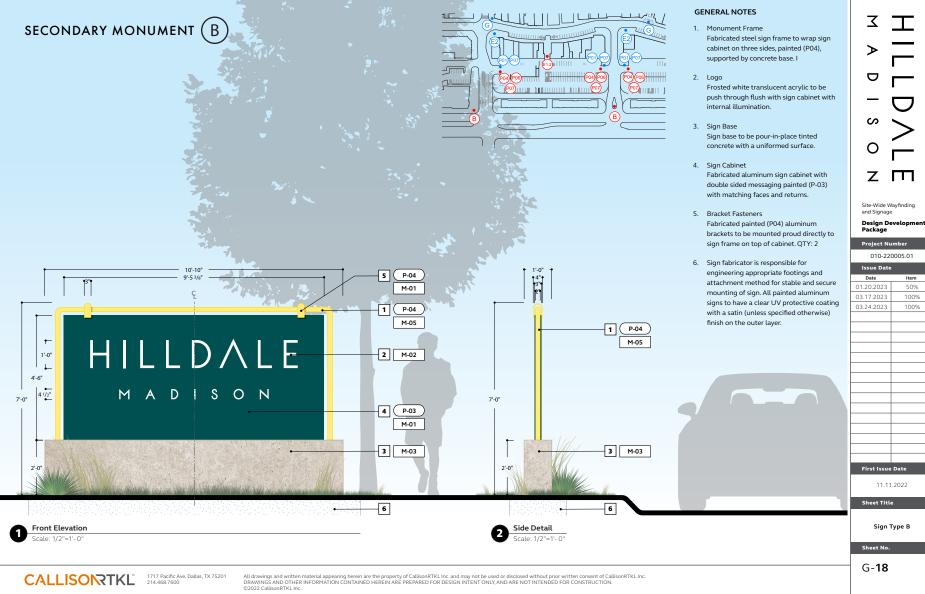
NEW WAYFINDING SIGNAGE DESIGN

LLDN



NEW WAYFINDING SIGNAGE DESIGN





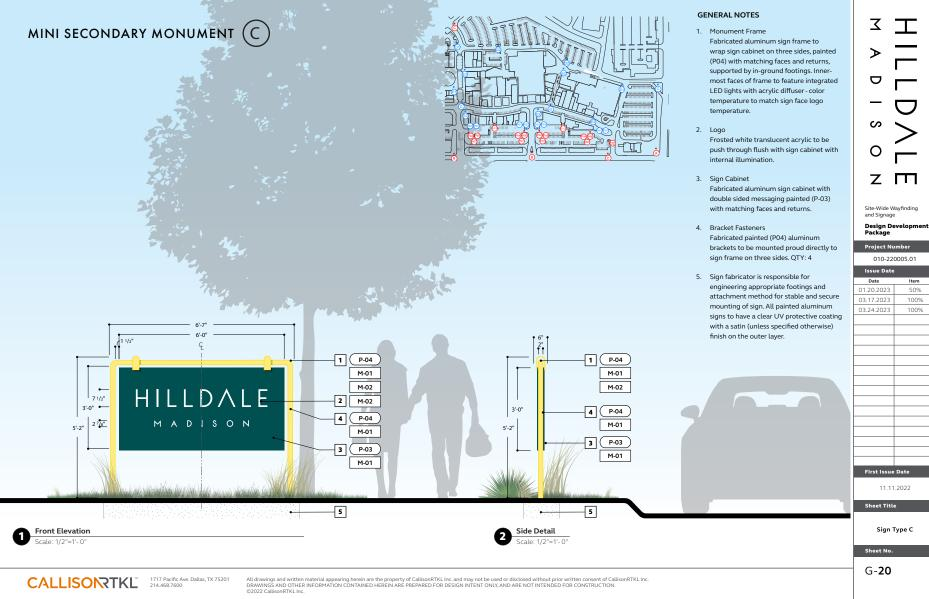
Item

50%

100%

100%





Item


50%

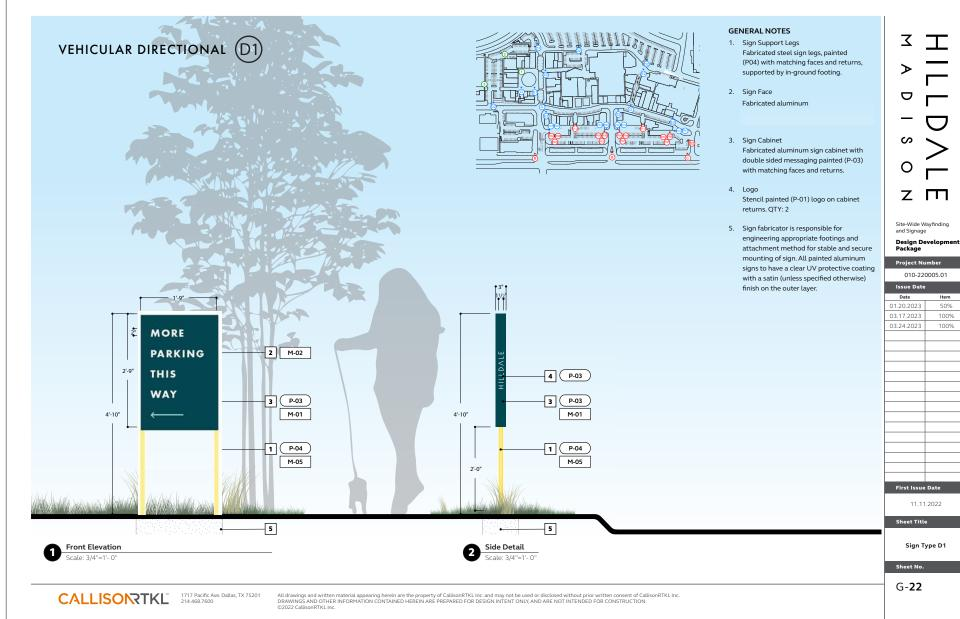
100%

100%

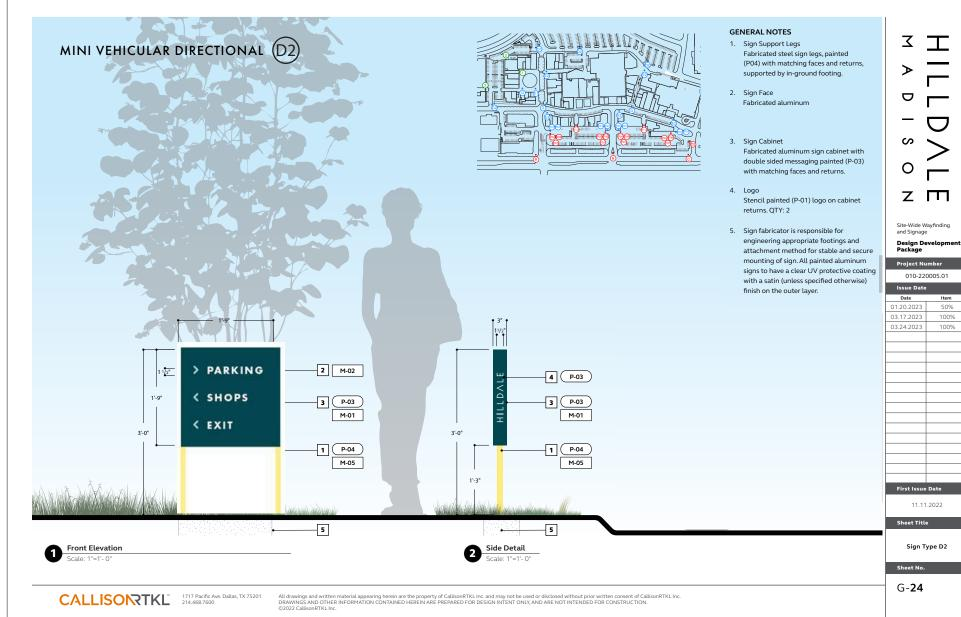
COMPREHENSIVE SIGN PLAN **REVISED NOVEMBER 8, 2023**

П





100%

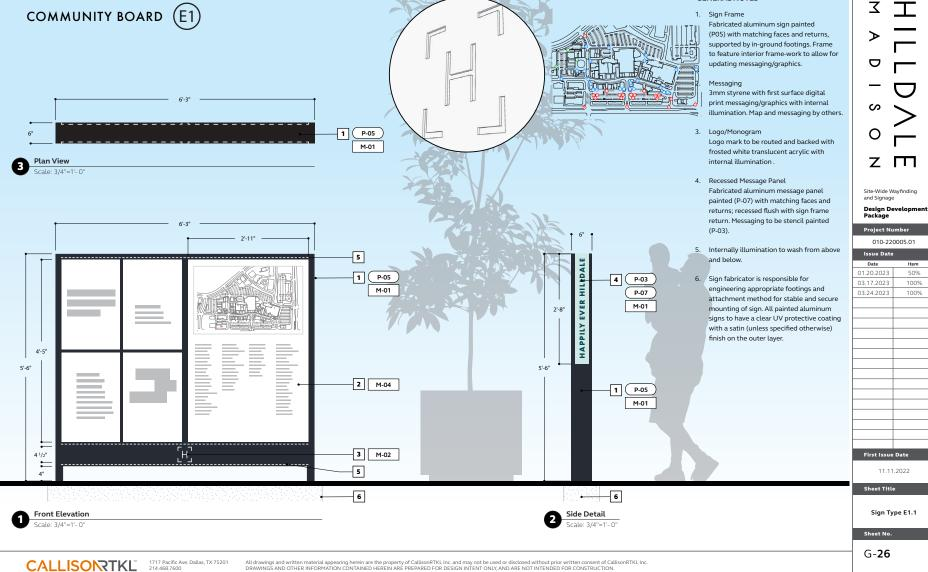


Item

50%

100% 100%

Plan View Scale: 3/4"=1'- 0" 3 6'-3" 4'-5" 5'-6"




GENERAL NOTES

All drawings and written material appearing herein are the property of CallisonRTKL Inc. and may not be used or disclosed without prior written consent of CallisonRTKL Inc. DRAWINGS AND OTHER INFORMATION CONTAINED HEREIN ARE PREPARED FOR DESIGN INTENT ONLY, AND ARE NOT INTENDED FOR CONSTRUCTION.

©2022 CallisonRTKL Inc.

HILLDALE

COMMUNITY BOARD - WALL MOUNTED E1.2



Sheet No. G-**28**

First Issue Date

Sheet Title

ΣI

S

Ο

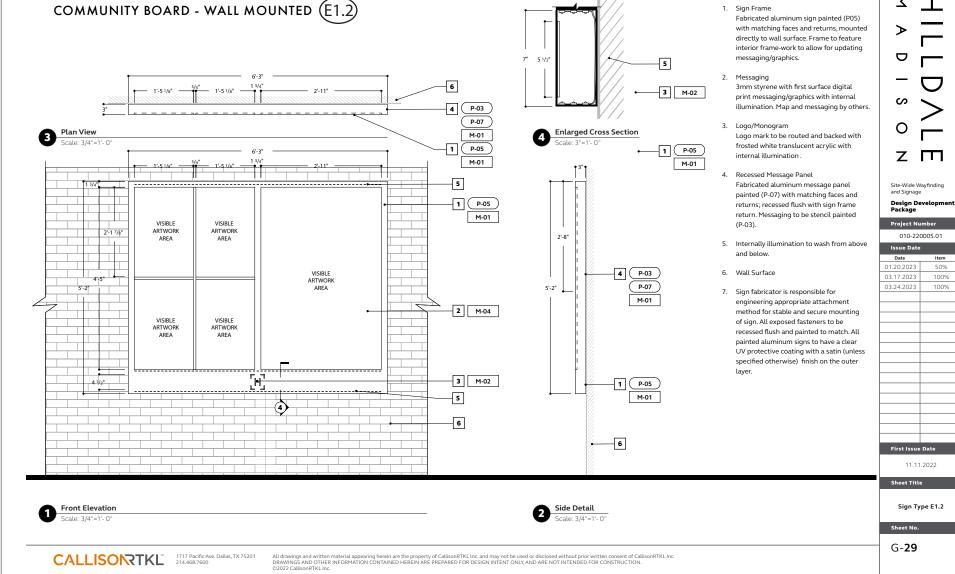
Ζ

フ

50% 100% 100%

Site-Wide Wayfinding and Signage Design Development Package Project Number 010-220005.01 Issue Date 14em 0120.2023 50%

CALLISORTKL[®] 1717 Pacific Ave. Dallas, TX 75201 214.468.7600 214.468.7600 All drawings and written material appearing herein are the property of CallisonRTKL Inc. and may not be used or disclosed without prior written consent of CallisonRTKL Inc. 02022 CallisonRTKL Inc.



GENERAL NOTES

1. Sign Frame Fabricated aluminum sign painted (P05) Σ

Т

 \square

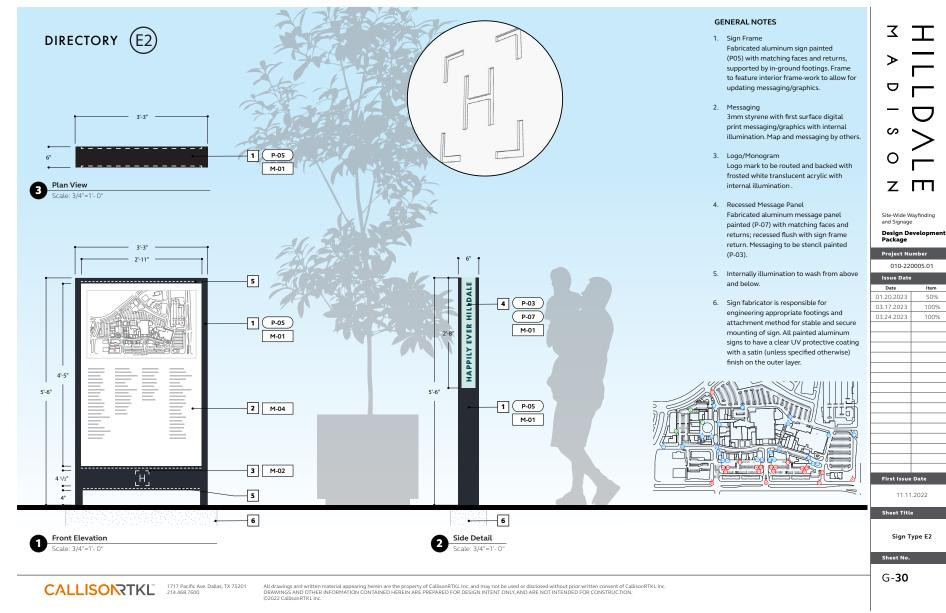
Item

50%

100%

100%

11.11.2022




Item

50%


100%

100%






ГГ



GENERAL NOTES

Item

50% 100% 100%



POI- PARKING GARAGE IDENTITY (POX)

GENERAL NOTES:

1 M01

(P01)

- 1. 2" thick fabricated reverse channel letters (halo -lit) mounted to garage facade. Pins, distance, and placement to be recommended by signage fabricator
- 2. Sign fabricator is responsible for engineering appropriate attachment method for stable and secure mounting of sign. All signs should be free of visible adhesives or exposed fasteners.

Scale: 3/4"=1'-0"

Side

B

Ο zΠ

Σ 工

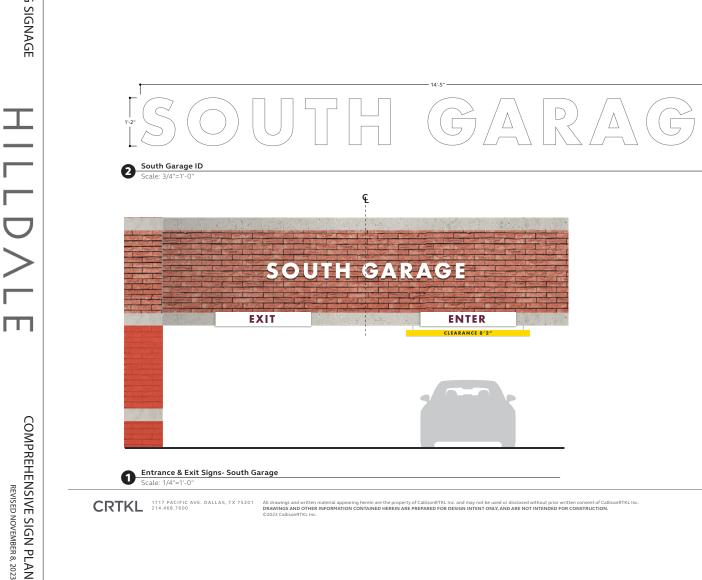
S

PARKING GARAGE SIGNAGE & WAYFINDING 98% DESIGN DEVELOPMENT PACKAGE

	PROJECT NOTIBER		
	010-220005.01		
	DATE	ITEM	
	03.24.2023	98% DD	
	ISSUE DATE 03.24.2023 SHEET TITLE		
	POL-PARKING GARAGE		

IDENTITY North Garage

17



POI- PARKING GARAGE IDENTITY (POX

South Garage QTY: 2

GENERAL NOTES:

- 1 M01

(P01)

- 1. 2" thick fabricated reverse channel letters (halo -lit) mounted to garage facade. Pins, distance, and placement to be recommended by signage fabricator
- 2. Sign fabricator is responsible for engineering appropriate attachment method for stable and secure mounting of sign. All signs should be free of visible adhesives or exposed fasteners.

Side

3

Ο zΠ

Σ I

S

PARKING GARAGE SIGNAGE & WAYFINDING 98% DESIGN DEVELOPMENT PACKAGE

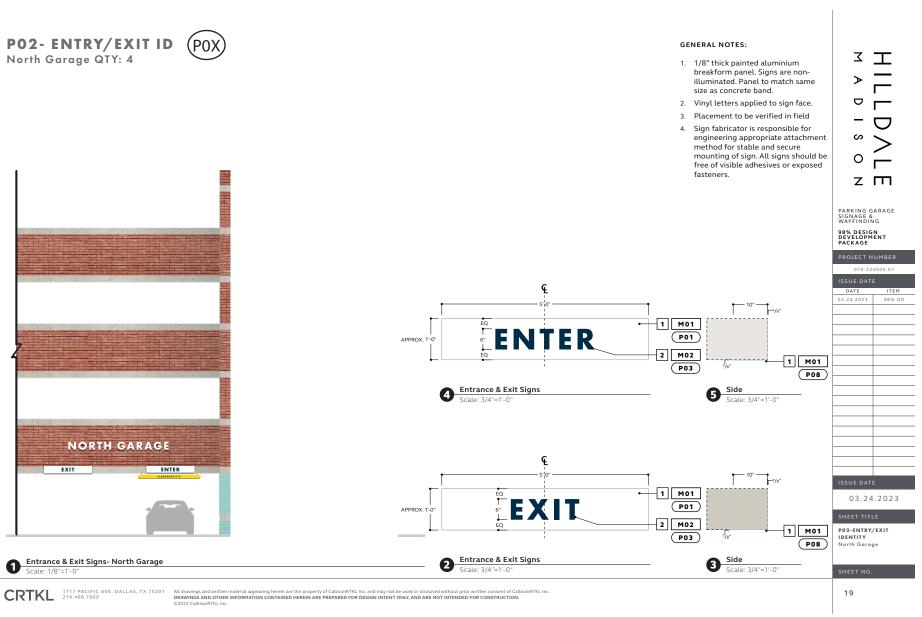
010-220005.01 DATE ITEM 03.24.2023 98% DD

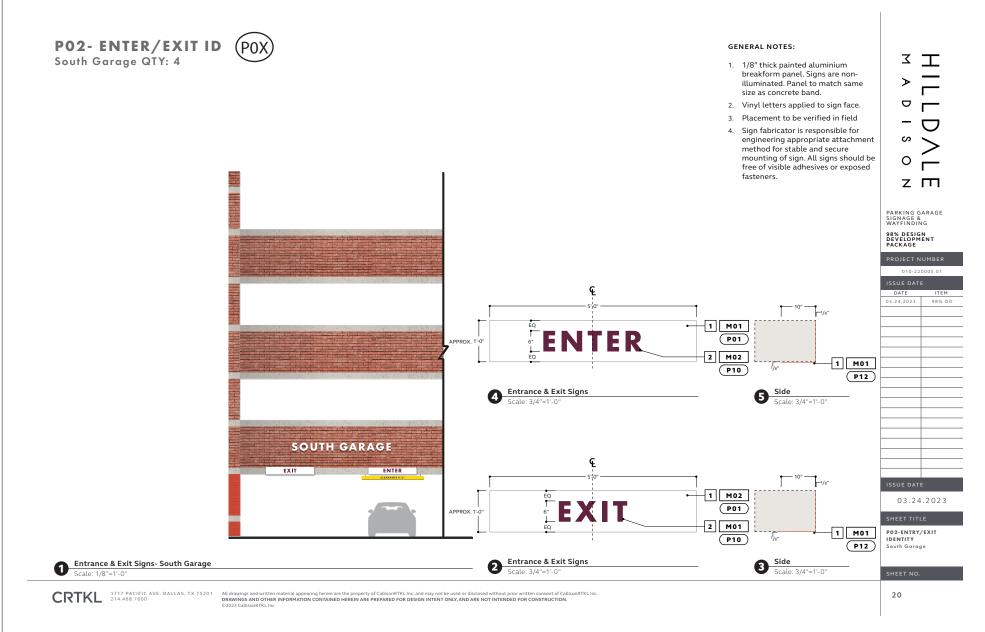
03.24.2023

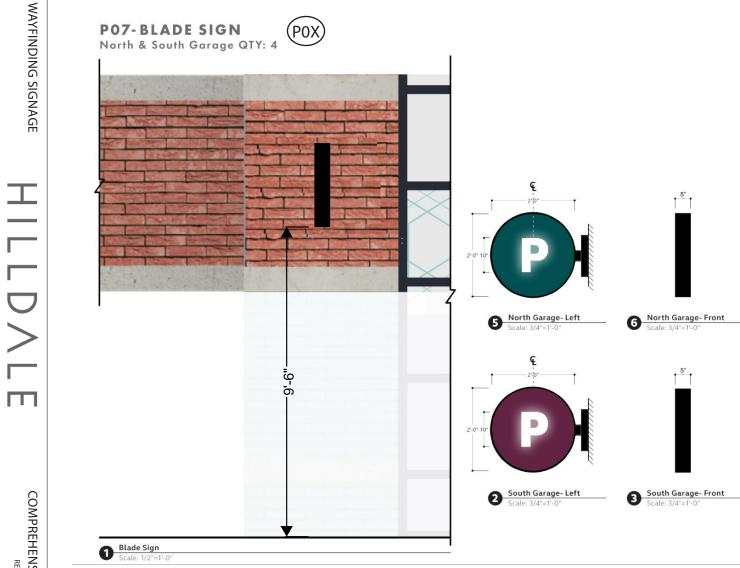
P01-PARKING GARAGE

IDENTITY South Garage


18







CRTKL 1717 PACIFIC AVE. DALLAS, TX 75201 214.468.7600 All drawings and written material appearing herein are the property of CallisonRTKLInc. and may not be used or disclosed without prior written consent of CallisonRTKLInc. DRAWINGS AND OTHER INFORMATION CONTAINED HEREIN ARE PREPARED FOR DESIGN INTENT ONLY, AND ARE NOT INTENDED FOR CONSTRUCTION. ©2023 CallisonRTKL Inc.



0" 2'-0

D" 2'-0

Σ T

GENERAL NOTES:

fasteners.

1. Fabricated blade sign with internal illumination.

Placement to be verified in field.

Sign fabricator is responsible for

method for stable and secure

£

North Garage- Right

South Garage- Right

Scale: 3/4"=1'-0"

£

2'-0"

Scale: 3/4"=1'-0"

Ø

4

03.24.2023

P07 GLOBE LIGHT/ BLADE SIGN North & South Garage



N. Midvale Blvd Southern Access Monument Ground Sign




ŀ

ILLDALE

N. Midvale Blvd Central Access Monument Ground Sign



N. Midvale Blvd Northern Access Monument Ground Sign



LL

DALE

N. Segoe Road Monument Ground Sign



N. Midvale Blvd & University Ave Intersection Fountain & Sign



Price Place Lower Level Entrance Lower Level Tenant Directory Sign

D/

F



Arboretum Park Between Building A & B

Left: Directory Ground Sign <u>Right:</u> Tenant Wayfinding Ground Sign





HILLDALE

Shorewood Park Between Building C & D

<u>Left:</u> Directory Ground Sign <u>Right:</u> Tenant Wayfinding Ground Sign



Shorewood Park Garage Entry Wall Sign





Shorewood Park Projecting Sign

HILLDALE



Arboretum Park Garage Entry Wall Sign





LLDALE

┝

Arboretum Park Projecting Sign



NEW PROPOSED UPPER LEVEL SIGNAGE

BUILDING 500 North Elevation