

Rutledge Street Reconstruction

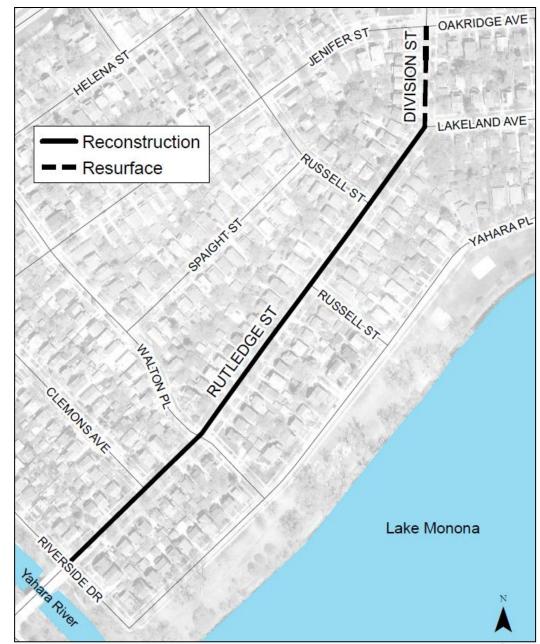
Transportation Commission
City of Madison Engineering Division
January 17, 2024



- Project Location
- Meeting Purpose
- Proposed Street Design
- Proposed Street Design Options
- Questionnaire Results



Project Location

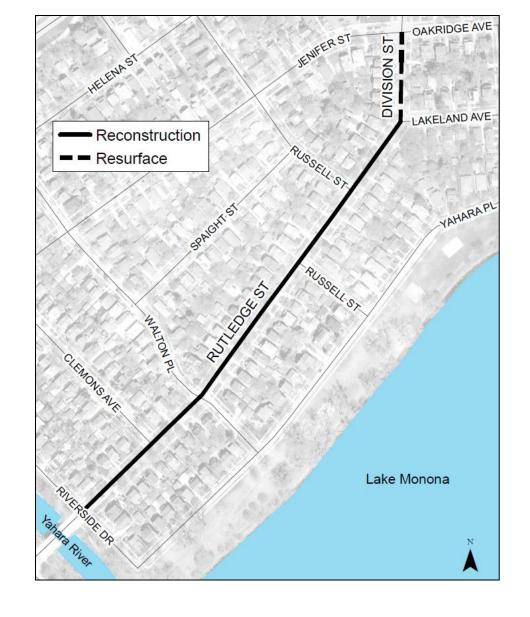


- Project Location
- Meeting Purpose
- Proposed Street Design
- Proposed Street Design Options
- Questionnaire Results



Meeting Purpose

- To inform the commission regarding the upcoming project and the street layout options
- Inform the commission about public meeting and the questionnaire results
- To gain feedback on the commissions preferred option design

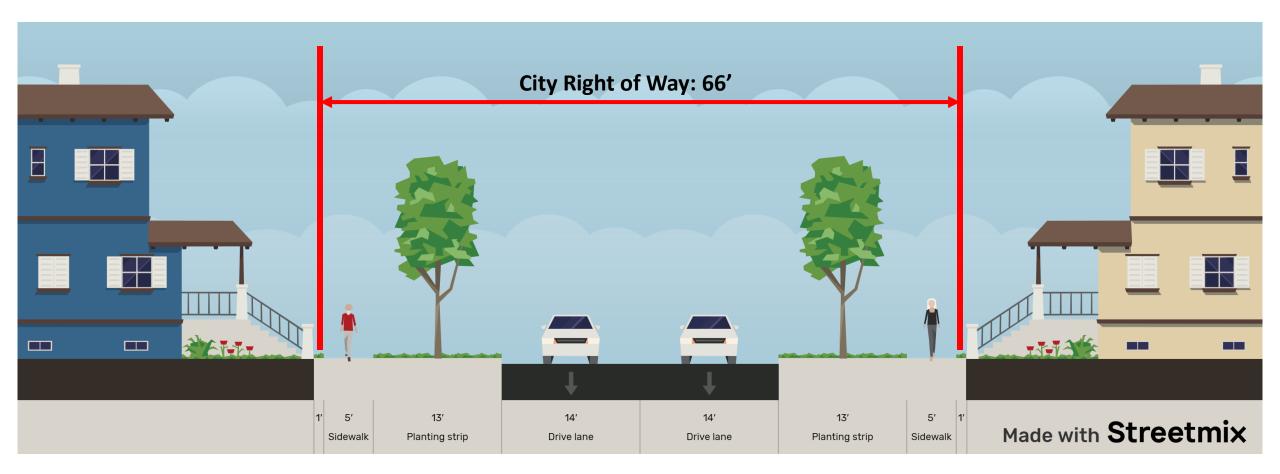




- Project Location
- Meeting Purpose
- Proposed Street Design
- Proposed Street Design Options
- Questionnaire Results

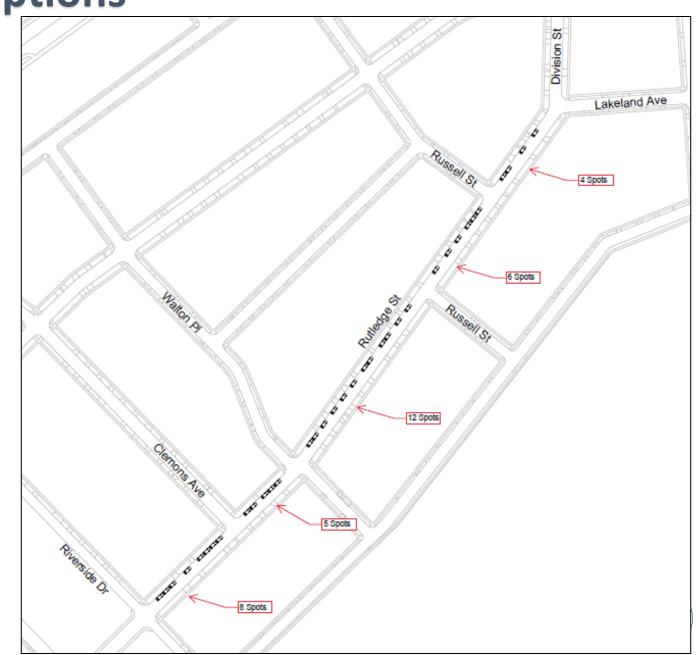


Option 1A – Riverside Drive to Division Street

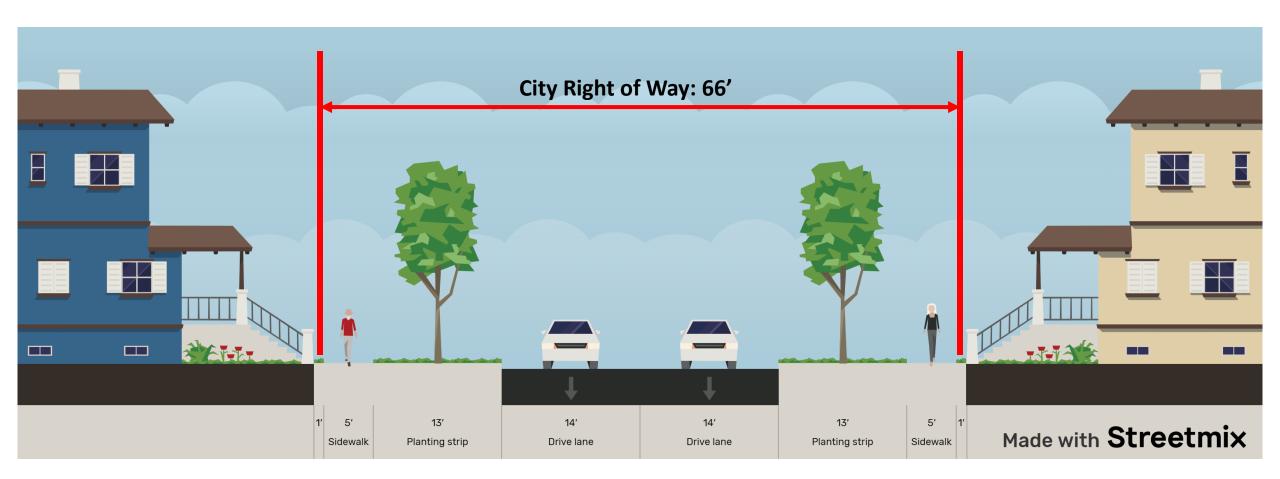




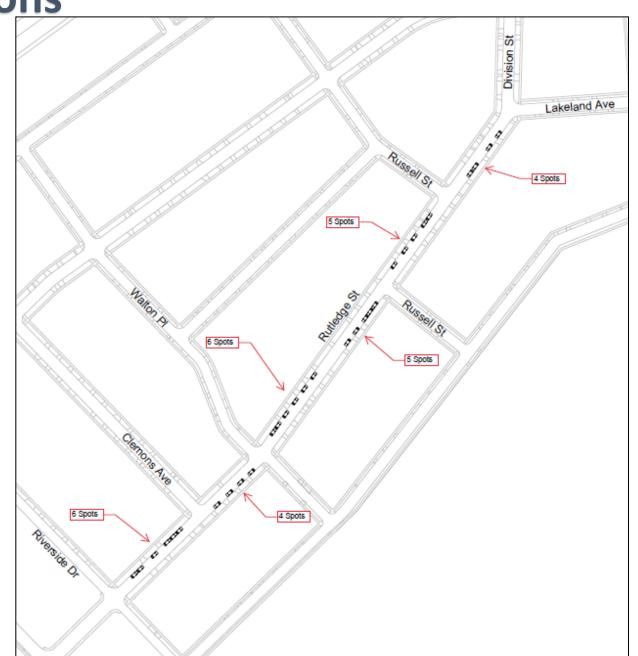
- Option 1A Riverside Drive to Division Street
 - 14' vehicles lanes with curb & gutter
 - Replace driveway aprons
 - Spot replacement for sidewalks
 - Maintain trees in the right of way
 - On street parking will remain the same
 - Fitting 35 cars
 - Publics preferred option



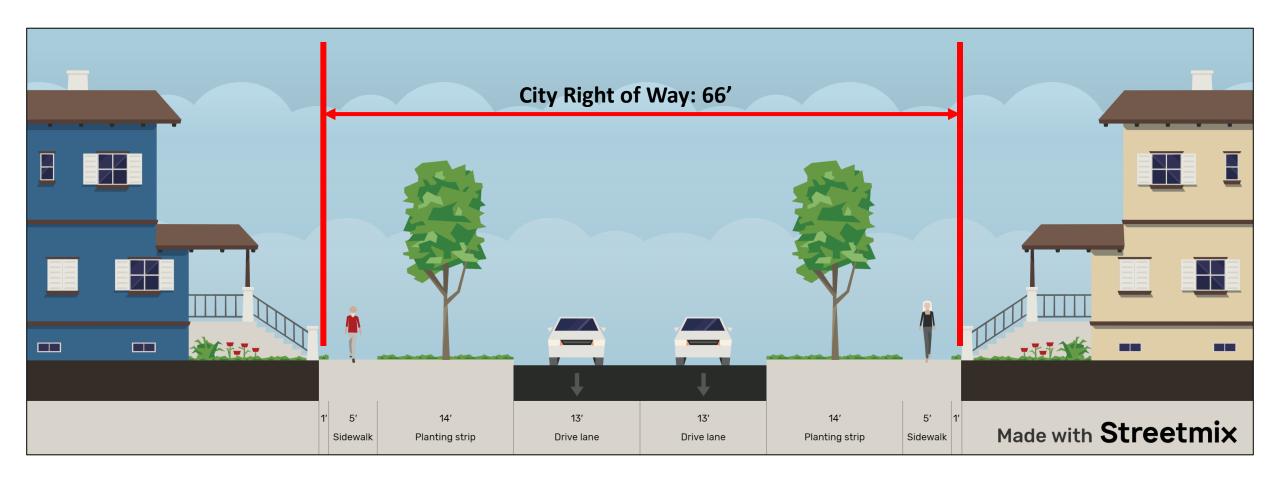
Option 1B – Riverside Drive to Division Street



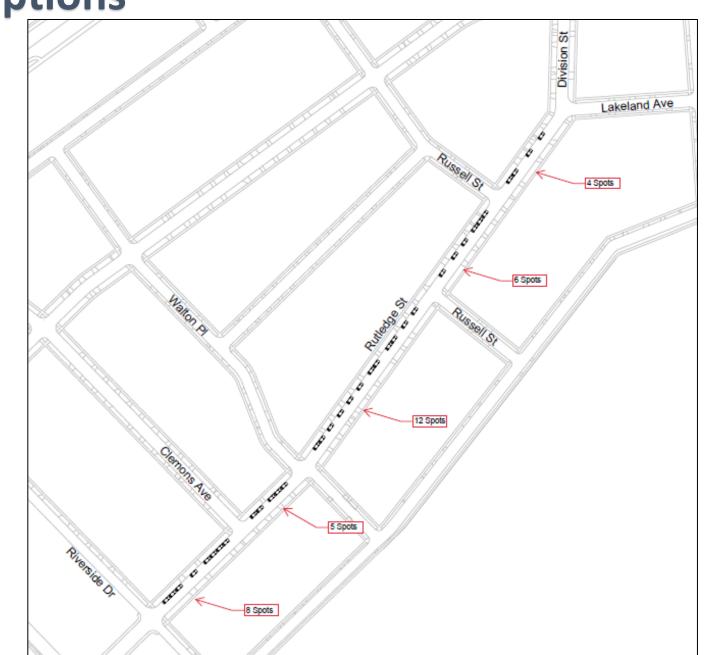
- Option 1B: Riverside Drive to Division Street
 - 14' vehicle lanes with curb & gutter
 - Replace driveway aprons
 - Spot replacement for sidewalk as needed
 - Maintain trees on the right of way
 - On street parking alternating per block
 - Fitting 25 cars per block
 - Traffic calming




Option 2A – Riverside Drive to Division Street



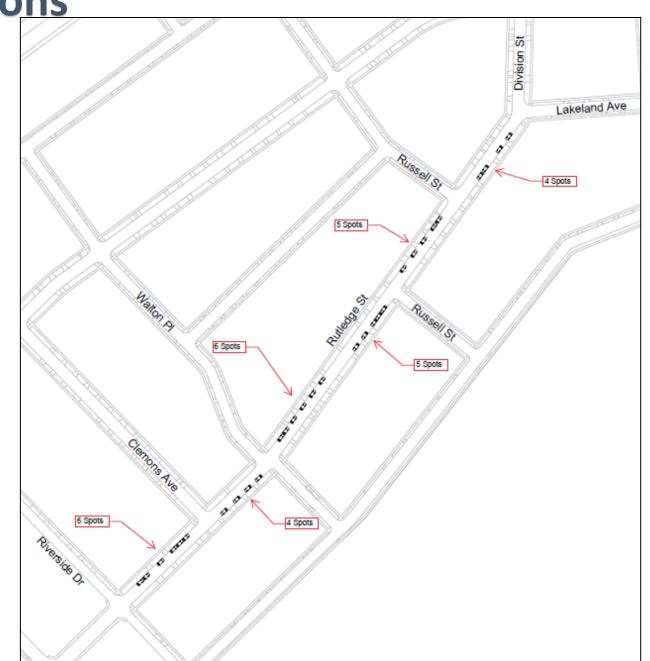
- Option 2A Riverside Drive to Division
 Street
 - 13' vehicles lanes with curb & gutter
 - Spot replacement of sidewalk as needed
 - Replace driveway aprons
 - On street parking on one side
 - Fitting 35 cars
 - Maintain trees in the right of way
 - Narrow street for lowering vehicle speeds
 - Provides and addition 1' space for terraces on each side




Option 2B – Riverside Drive to Division Street



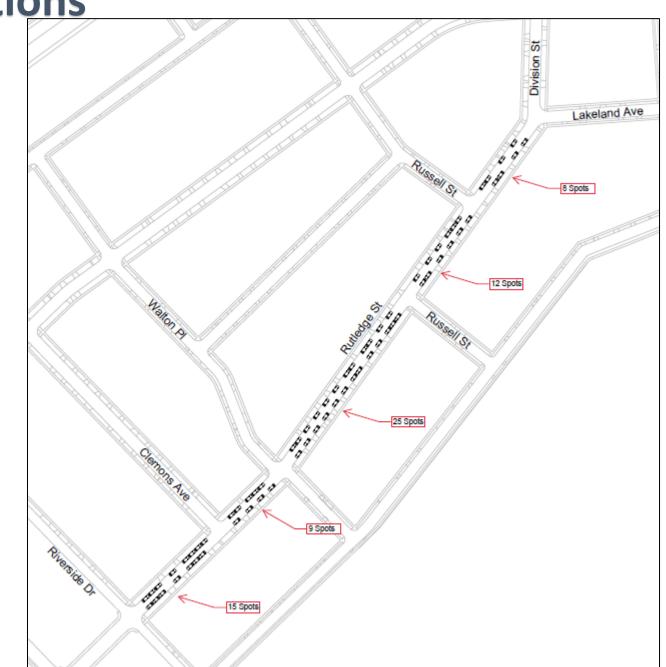
- Option 2B: Riverside Drive to Division Street
 - 13' vehicle lanes with curb & gutter
 - Replace driveway aprons
 - Spot replacement for sidewalk as needed
 - Narrow street for lowering vehicle speeds
 - Provides and addition 1' space for terraces on each side
 - Maintain the trees in the right of way
 - On street parking alternating per block
 - Fitting 25 cars per block
 - Traffic calming



Option 1C – Riverside Drive to Division Street



- Option 1C Riverside Drive to Division Street
 - 14' vehicles lanes with curb & gutter
 - Replace driveway aprons
 - Spot replacement for sidewalks
 - Maintain trees in the right of way
 - On street parking on both sides
 - Fitting 69 cars
 - A new option not presented to the public
 - Came from a request from Monona to join Metro
 - City engineering preferred option

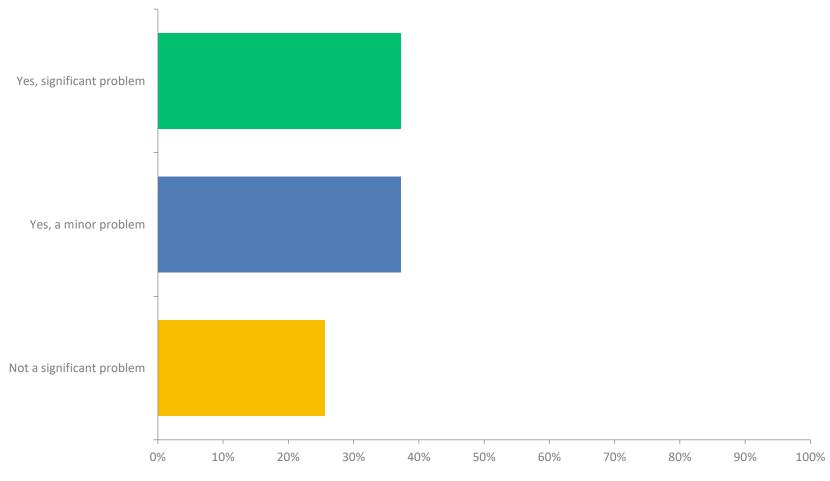


- Project Location
- Meeting Purpose
- Proposed Street Design
- Proposed Street Design Options
- Questionnaire Results



Questionnaire Results

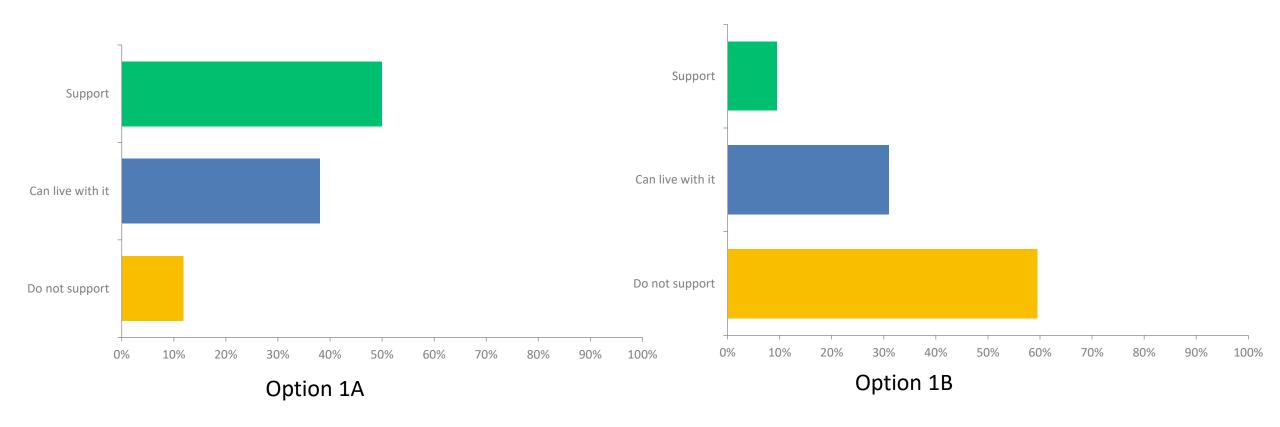
- Speeding concerns on Rutledge St results
 - 46 responses





Questionnaire Results

- Design options results
 - 46 responses





Questionnaire Results

- Design options results
 - 46 responses

