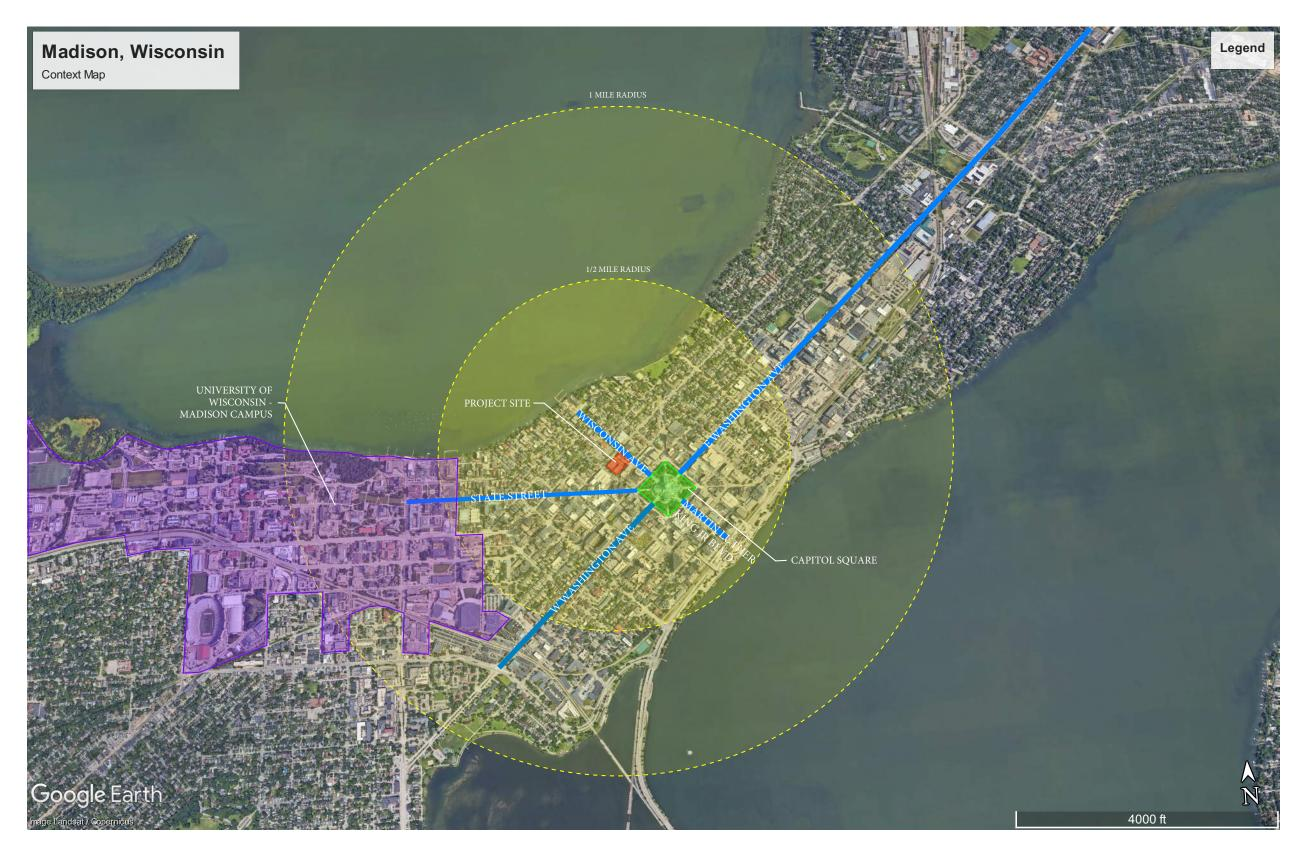






CONTEXT MAP







LOCATOR MAP







CONTEXTUAL SITE - ADJACENT PROPERTIES



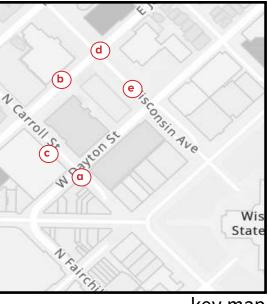












key map

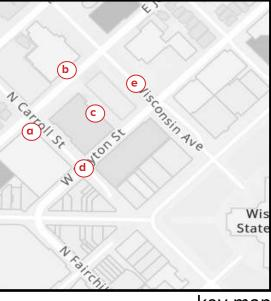


CONTEXTUAL SITE - MADISON COLLEGE









key map



SITE PLAN

DESIGN COMMENTS/RESPONSES:

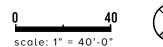
- HIGH TRAFFIC/CONGESTION ON JOHNSON - REMOVED LAY-BY
 - SWAPPED LOADING AND GARAGE ENTRY
- ELEVATE THE PEDESTRIAN EXPERIENCE ALONG JOHNSON STREET

- REMOVED LAY-BY

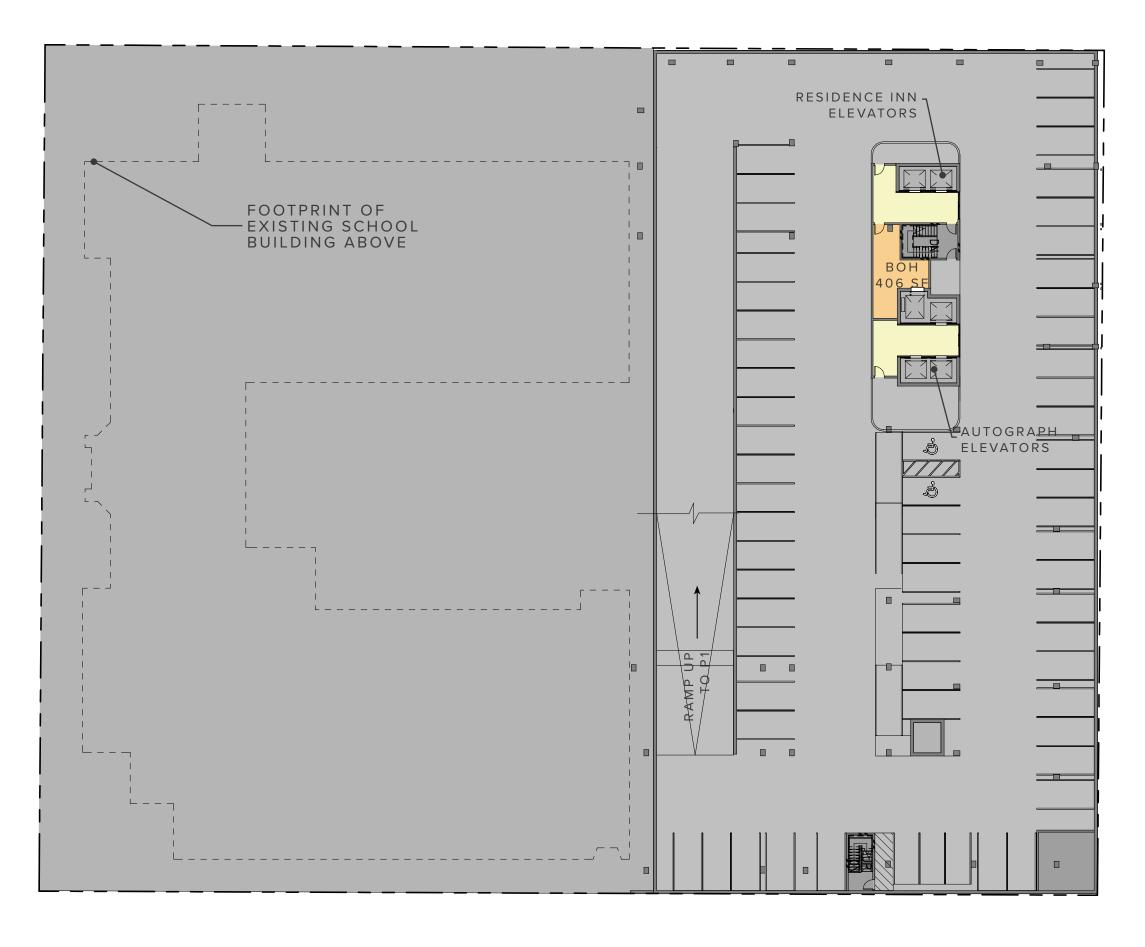
- ENHANCED PLANTINGS AND TREES
- BUS STOP SEATING WITH CANOPY
- DROP-OFF/ARRIVAL ON WISCONSIN AVE
 - REDUCED LENGTH OF DRIVE AISLE
 - ENHANCED PLANTINGS AND TREES
 - IMPROVED PEDESTRIAN EXPERIENCE



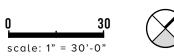




LEVEL P2 Floor plan









LEVEL P1 / BASEMENT FLOOR PLAN







COOPER CARRY

GROUND LEVEL FLOOR PLAN



scale: 1" = 30'-0"

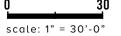


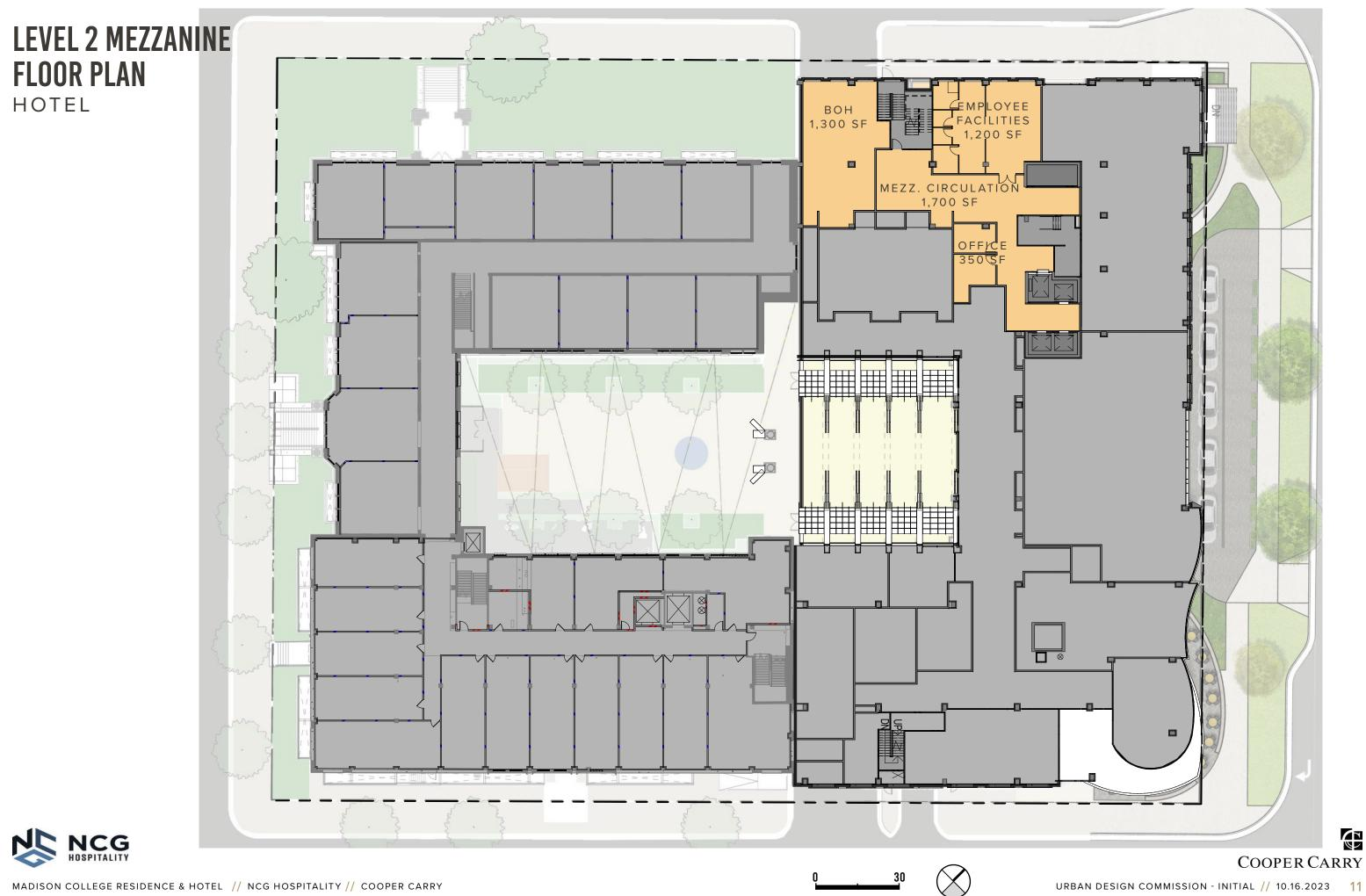


LEVELS 2-4 FLOOR PLAN MULTI-FAMILY

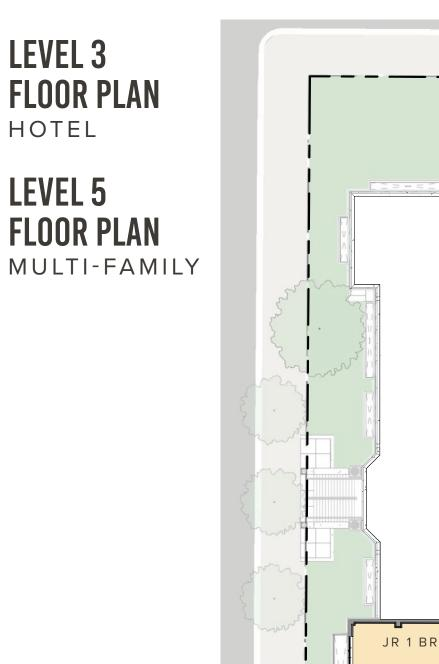




















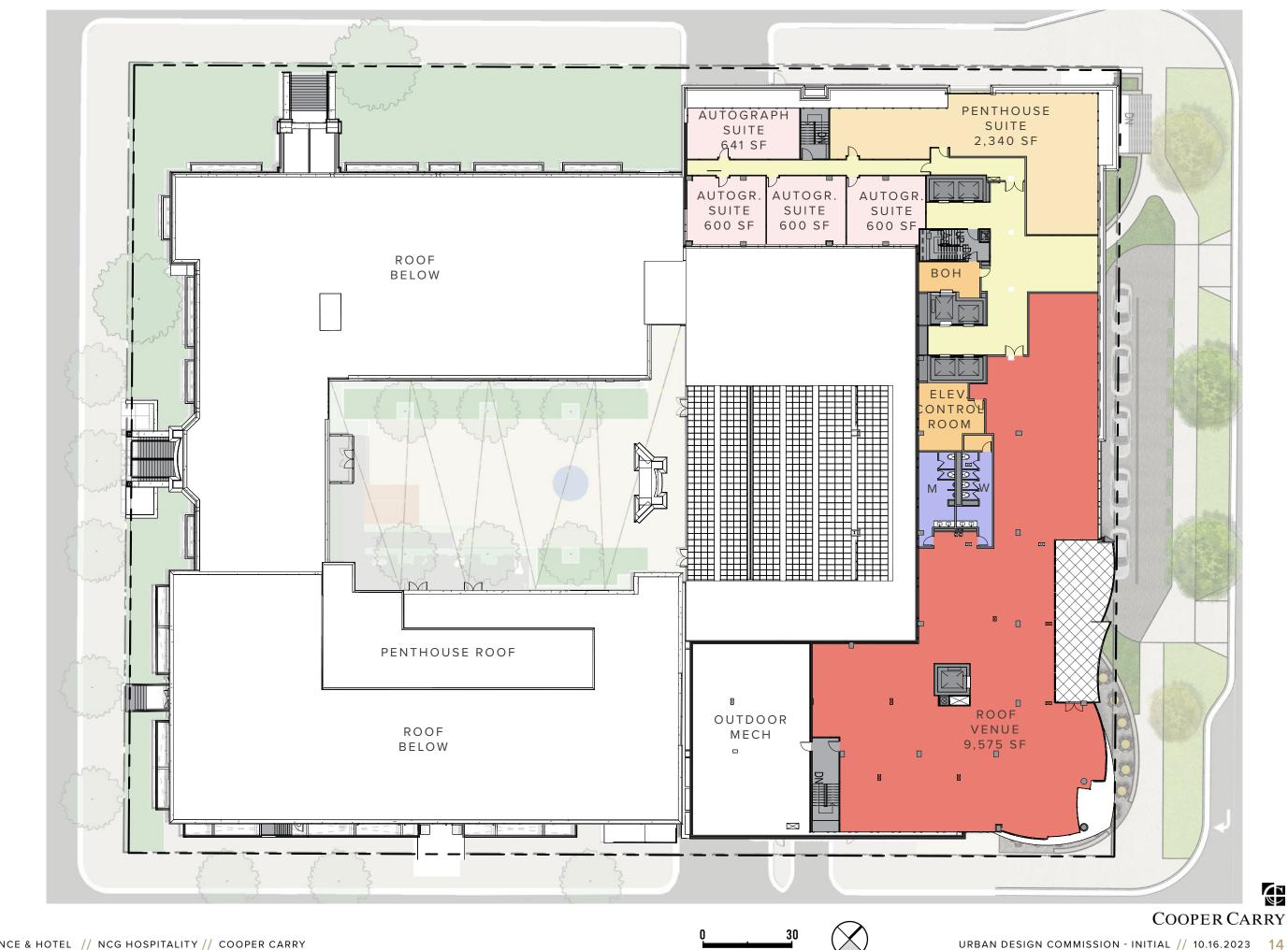
LEVELS 4-10 FLOOR PLAN HOTEL

LEVEL 6 FLOOR PLAN MULTI-FAMILY











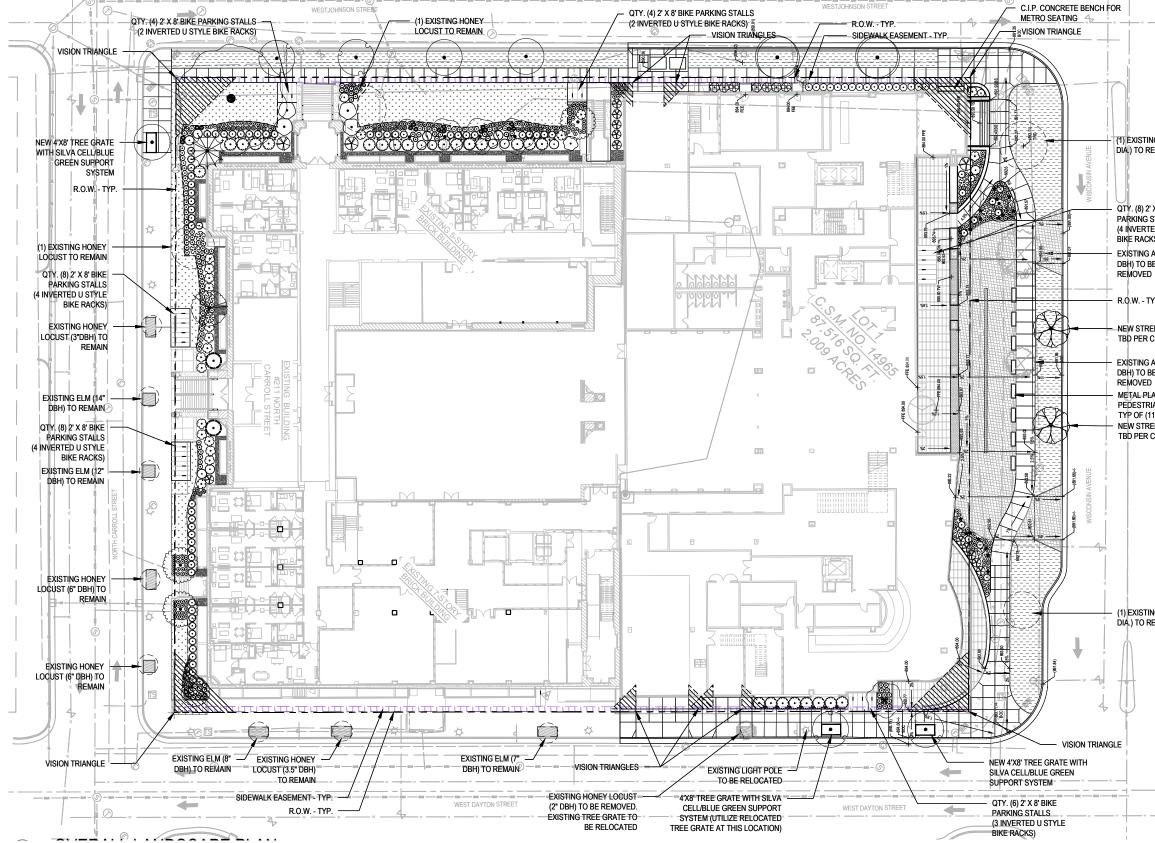
LEVEL 11

HOTEL

FLOOR PLAN



OVERALL LANDSCAPE PLAN



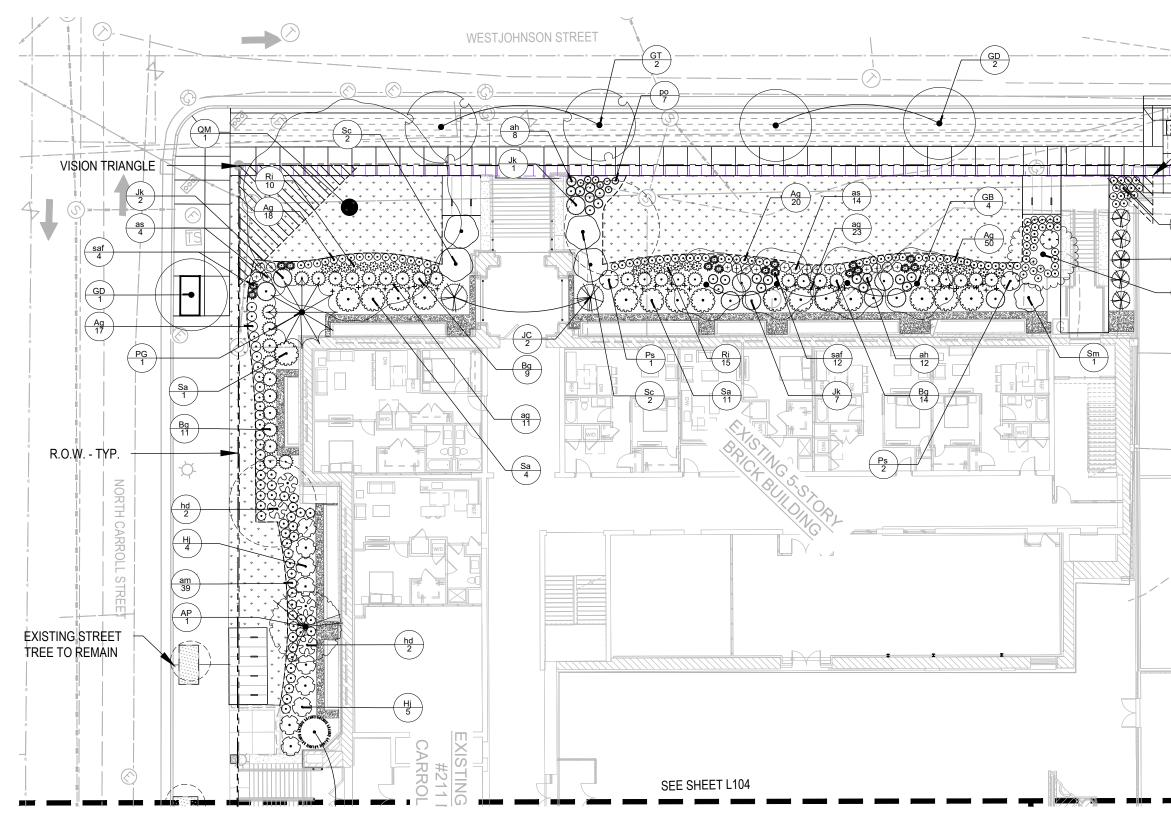


40

4	
GASH (28" MAIN	
T	
8' BIKE ALLS	
D U STYLE	
SH (28"	
) <u> </u>	
T TREE. SPECIE: TY FORESTRY	
SH (18"	
NTERS / N BARRICADE -	
T TREE. SPECIE:	
TY FORESTRY	
	GEND
	LE:N/A
	Bluegrass Lawn Sod
	Sod Lawn Terrace with 36" Depth
	Sod Lawn Terrace with 36" Depth Topsoil
	Sod Lawn Terrace with 36" Depth
	Sod Lawn Terrace with 36" Depth Topsoil Stone Mulch Maintenance Edge Decorative Tile Concrete Paver -
	Sod Lawn Terrace with 36" Depth Topsoil Stone Mulch Maintenance Edge Decorative Tile Concrete Paver - Pedestrian
	Sod Lawn Terrace with 36" Depth Topsoil Stone Mulch Maintenance Edge Decorative Tile Concrete Paver -
3 ASH (XX" MAIN	Sod Lawn Terrace with 36" Depth Topsoil Stone Mulch Maintenance Edge Decorative Tile Concrete Paver - Pedestrian
	Sod Lawn Terrace with 36" Depth Topsoil Stone Mulch Maintenance Edge Decorative Tile Concrete Paver - Pedestrian Concrete Paver - Vehicular
	Sod Lawn Terrace with 36" Depth Topsoil Stone Mulch Maintenance Edge Decorative Tile Concrete Paver - Pedestrian Concrete Paver - Vehicular Accent Concrete Paver - Vehicular 4'x8' Bike Parking Stall with Inverted
	Sod Lawn Terrace with 36" Depth Topsoil Stone Mulch Maintenance Edge Decorative Tile Concrete Paver - Pedestrian Concrete Paver - Vehicular Accent Concrete Paver - Vehicular 4'x8' Bike Parking Stall with Inverted U Bike Rack 2'x6' Metal Planter with Annual

COOPER CARRY

 \forall



ENLARGED LANDSCAPE PLAN



P

• `



	<u>5.</u>		
Ŀ		-	Ì
	-	-	



20

Honey Locust B&B
tucky Coffeetree B&B
B&B
COM
r B&B
iper B&B
B&B
Arborvitae B&B
CON
llegheny Serviceberry #20
CON
Hug® Black Chokeberry 5 ga
cle Hydrangea 5 ga
oo nya angoa 🤍 o ga
e® Ninebark 5 ga
Rose 5 gai
ac 5 ga
c 5 gai
ida Preston Lilac 5 gai
COM
rood 5 gal
ay's Compact Pfitzer Juniper 5 gai
CON
e 1gai
tal Onion bulb
tal Onion bulb
namental Onion 1 gal

DECIDUOUS TREES CODE QTY BOTANICAL / COMMON NAME

Acer griseur

CONT

CAL/HEIGH

SPACIN

SPACIN

PER PLA

PER PLAT

I EGEND 4

٢

SCALE: 1"=10'-0"

Bluegrass Lawn Sod Sod Lawn Terrace with 36" Depth Topsoil Stone Mulch Maintenance Edae Decorative Tile Concrete Pave Pedestrian Concrete Paver - Vehicular Accent Concrete Paver - Vehicular 4'x8' Bike Parking Stall with Inverted ---U Bike Rack 2'x6' Metal Planter with Annual Plantings by Others Right-of-Way Property Line C Existing Tree to Remain



PLANT SCHEDULE

1 SCALE:N/A							
\bigcirc	UP	2	Ulmus x 'New Horizon' / New Horizon Elm	B&B	3"Cal		
EVERGREEN TREES	CODE	<u>QTY</u>	BOTANICAL / COMMON NAME	CONT	CAL/HEIGHT		
(JC	1	Juniperus chinensis 'Fairview' / Fairview Juniper	B&B	6` HT		
ORNAMENTAL TREES	CODE	<u>QTY</u>	BOTANICAL / COMMON NAME	CONT	CAL/HEIGHT		
\bigcirc	CA	1	Cornus alternifolia / Pagoda Dogwood	#25 CONT.	MULTI-STEM		
DECIDUOUS SHRUBS	CODE	QTY	BOTANICAL / COMMON NAME	CONT	SPACING		
\bigcirc	Aa	7	Aronia arbutifolia 'Brilliantissima' / Brilliant Red Chokeberry	5 gal	PER PLAN		
\odot	Ag	81	Aronia melanocarpa 'UCONNAM012' / Ground Hug® Black Chokeberry	5 gal	PER PLAN		
$\langle \cdot \rangle$	Hj	2	Hydrangea paniculata 'Jane' / Little Lime® Panicle Hydrangea	5 gal	PER PLAN		
\odot	Pd	19	Physocarpus opulifolius 'SMNPOTWG' / Tiny Wine® Gold Ninebark	5 gal	PER PLAN		
EVERGREEN SHRUBS	CODE	<u>QTY</u>	BOTANICAL / COMMON NAME	CONT	SPACING		
$\tilde{\mathbf{O}}$	Bg	8	Buxus x 'Glencoe' / Chicagoland Green® Boxwood	5 gal	PER PLAN		
\odot	Jk	1	Juniperus x pfitzeriana 'Kallay's Compact' / Kallay's Compact Pfitzer Juniper	5 gal	PER PLAN		
PERENNIALS	CODE	QTY	BOTANICAL / COMMON NAME	CONT	SPACING		
S.S	hd	3	Hosta x 'Big Daddy' / Big Daddy Hosta	1 gal	PER PLAN		
×	hi	9	Hosta x 'Island Breeze' / Island Breeze Hosta	1 gal	PER PLAN		

2 LEGEND SCALE: N/A Bluegrass Lawn Sod Sod Lawn Terrace with 36" Depth Topsoil Stone Mulch Maintenance Edge Decorative Tile Concrete Paver Pedestrian Concrete Paver - Vehicular Accent Concrete Paver - Vehicular Accent Concrete Paver - Vehicular V 8' Bike Parking Stall with Inverted U Bike Rack 2'x6' Metal Planter with Annual

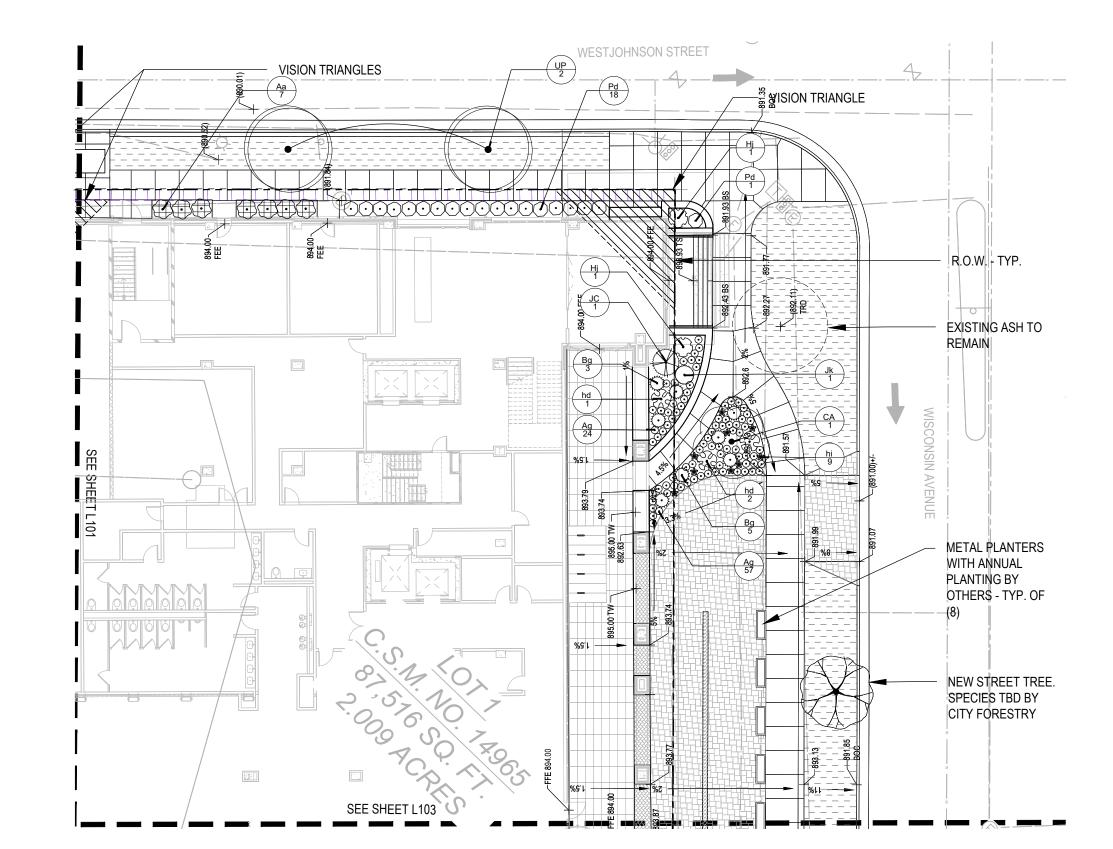
2'x6' Metal Planter with Annual Plantings by Others

Right-of-Way Property Line

Existing Tree to Remain

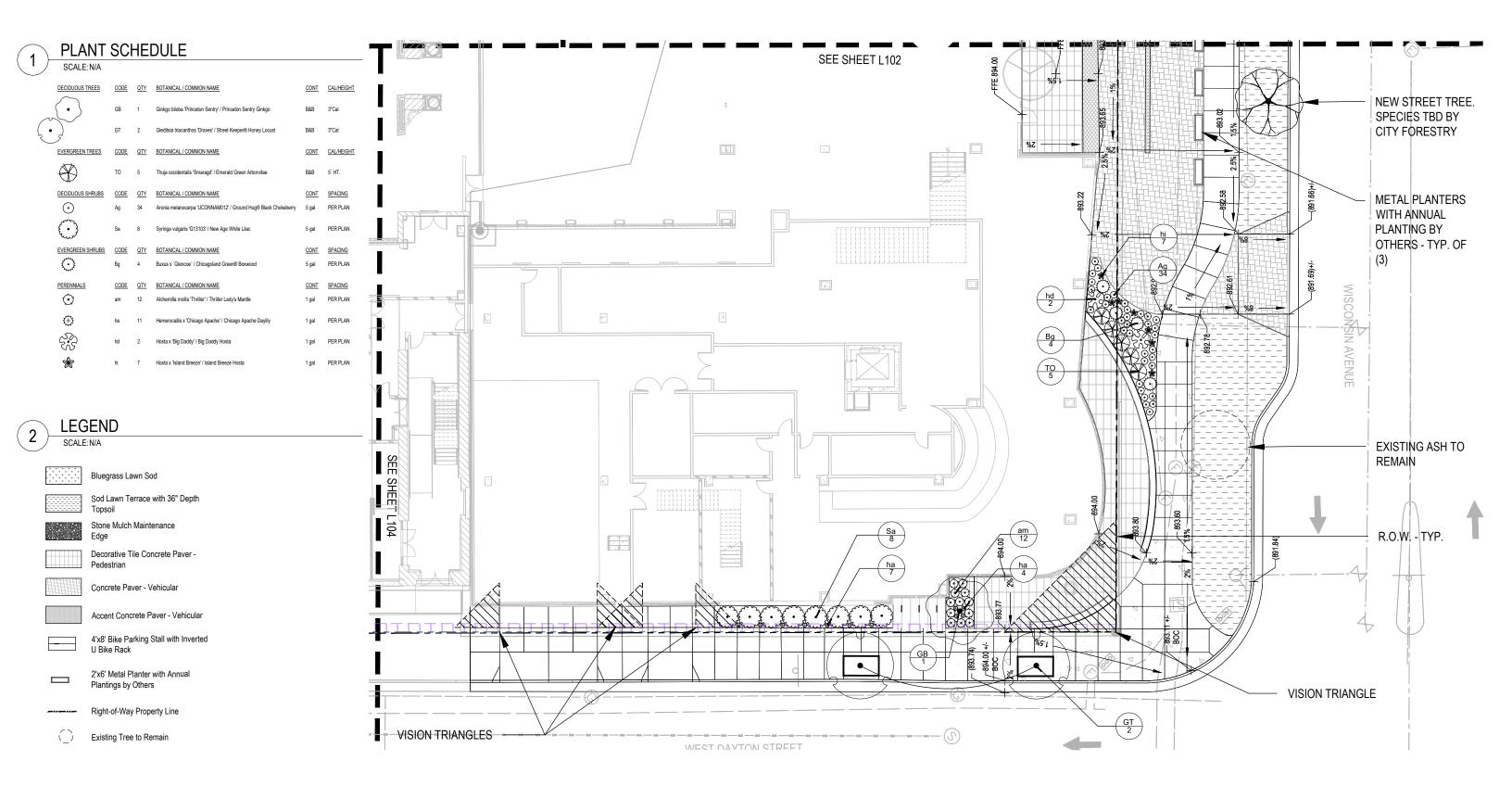
ENLARGED LANDSCAPE PLAN





20

COOPER CARRY

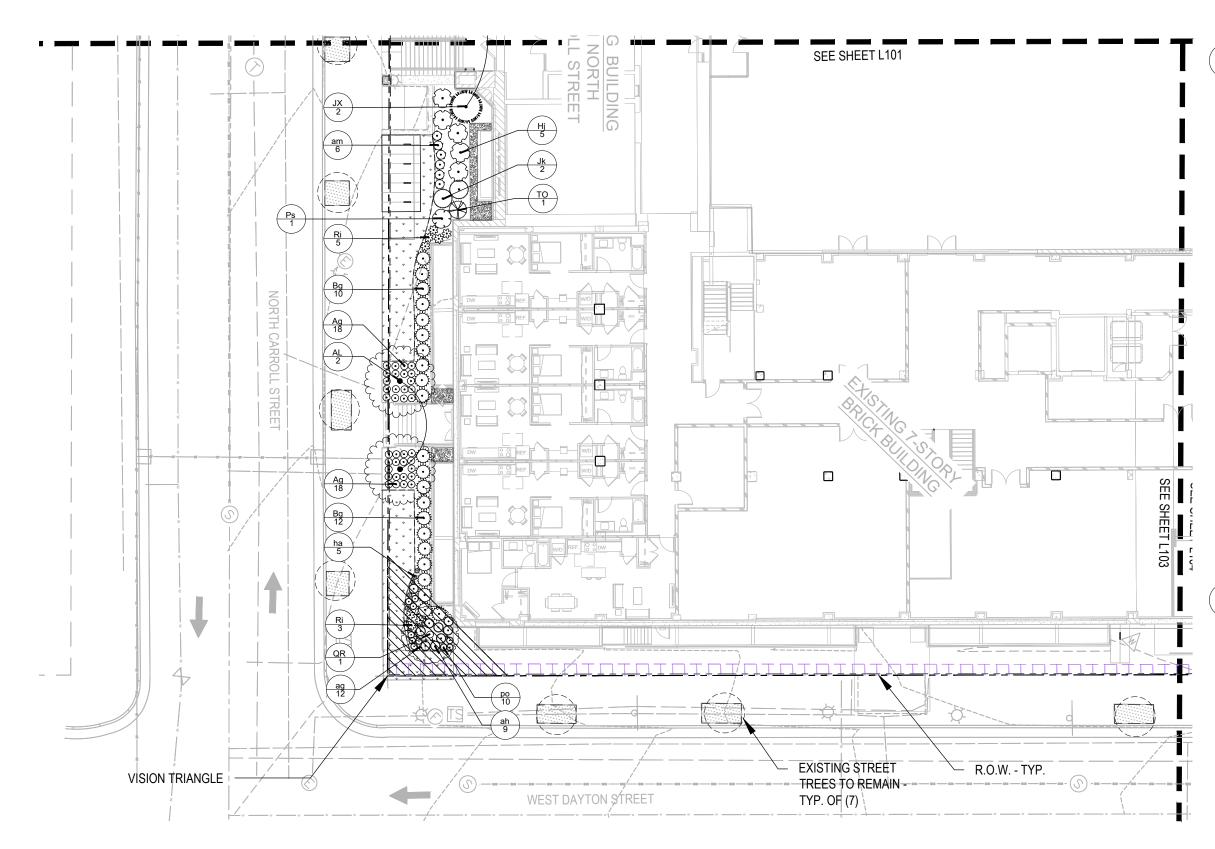


ENLARGED LANDSCAPE PLAN





20



ENLARGED LANDSCAPE PLAN



MADISON COLLEGE RESIDENCE & HOTEL // NCG HOSPITALITY // COOPER CARRY

3	PLANT SCHEDULE
$\mathbf{\mathbf{b}}$	SCALE:N/A

_	JUALL.IN	~				
	DECIDUOUS TREES	CODE	<u>QTY</u>	BOTANICAL / COMMON NAME	CONT	CAL/HEIGHT
	()	QR	1	Quercus robur x bicolor 'Long' / Regal Prince® Oak	B&B	3"Cal
	EVERGREEN TREES	CODE	<u>QTY</u>	BOTANICAL / COMMON NAME	CONT	CAL/HEIGHT
	AND A CONTRACT OF A CONTRACT O	JX	1	Juniperus x 'J.N Select Blue' / Star Power® Juniper	B&B	6` HT
ð	5	TO	1	Thuja occidentalis 'Smaragd' / Emerald Green Arborvitae	B&B	5' HT.
	ORNAMENTAL TREES	CODE	<u>QTY</u>	BOTANICAL / COMMON NAME	CONT	CAL/HEIGHT
	E.	AL	2	Amelanchier laevis 'JFS-Arb' / Spring Flurry® Allegheny Serviceberry	#20 CONT.	MULTI-STEM
	DECIDUOUS SHRUBS	CODE	QTY	BOTANICAL / COMMON NAME	CONT	SPACING
	\odot	Ag	36	Aronia melanocarpa 'UCONNAM012' / Ground Hug® Black Chokeberry	5 gal	PER PLAN
	$\langle \cdot \rangle$	Hj	5	Hydrangea paniculata 'Jane' / Little Lime® Panicle Hydrangea	5 gal	PER PLAN
		Ps	1	Physocarpus opulifolius 'Seward' / Summer Wine® Ninebark	5 gal	PER PLAN
	ŝ	Ri	8	Rosa x 'Chewnicebell' / Oso Easy Italian Ice® Rose	5 gal	PER PLAN
	EVERGREEN SHRUBS	CODE	<u>QTY</u>	BOTANICAL / COMMON NAME	CONT	SPACING
	\odot	Bg	22	Buxus x 'Glencoe' / Chicagoland Green® Boxwood	5 gal	PER PLAN
	\odot	Jk	2	Juniperus x pfitzeriana 'Kallay's Compact' / Kallay's Compact Pfitzer Juniper	5 gal	PER PLAN
	PERENNIALS	CODE	QTY	BOTANICAL / COMMON NAME	CONT	SPACING
	\odot	am	6	Alchemilla mollis 'Thriller' / Thriller Lady's Mantle	1 gal	PER PLAN
	\$	ag	12	Allium x 'Globemaster' / Globemaster Ornamental Onion	bulb	PER PLAN
	\odot	ah	9	Amsonia hubrichtii / Arkansas Bluestar	1 gal	PER PLAN
	()	ha	5	Hemerocallis x 'Chicago Apache' / Chicago Apache Daylily	1 gal	PER PLAN
	\odot	ро	10	Penstemon digitalis 'Blackbeard' / Blackbeard Beardtongue	1 gal	PER PLAN



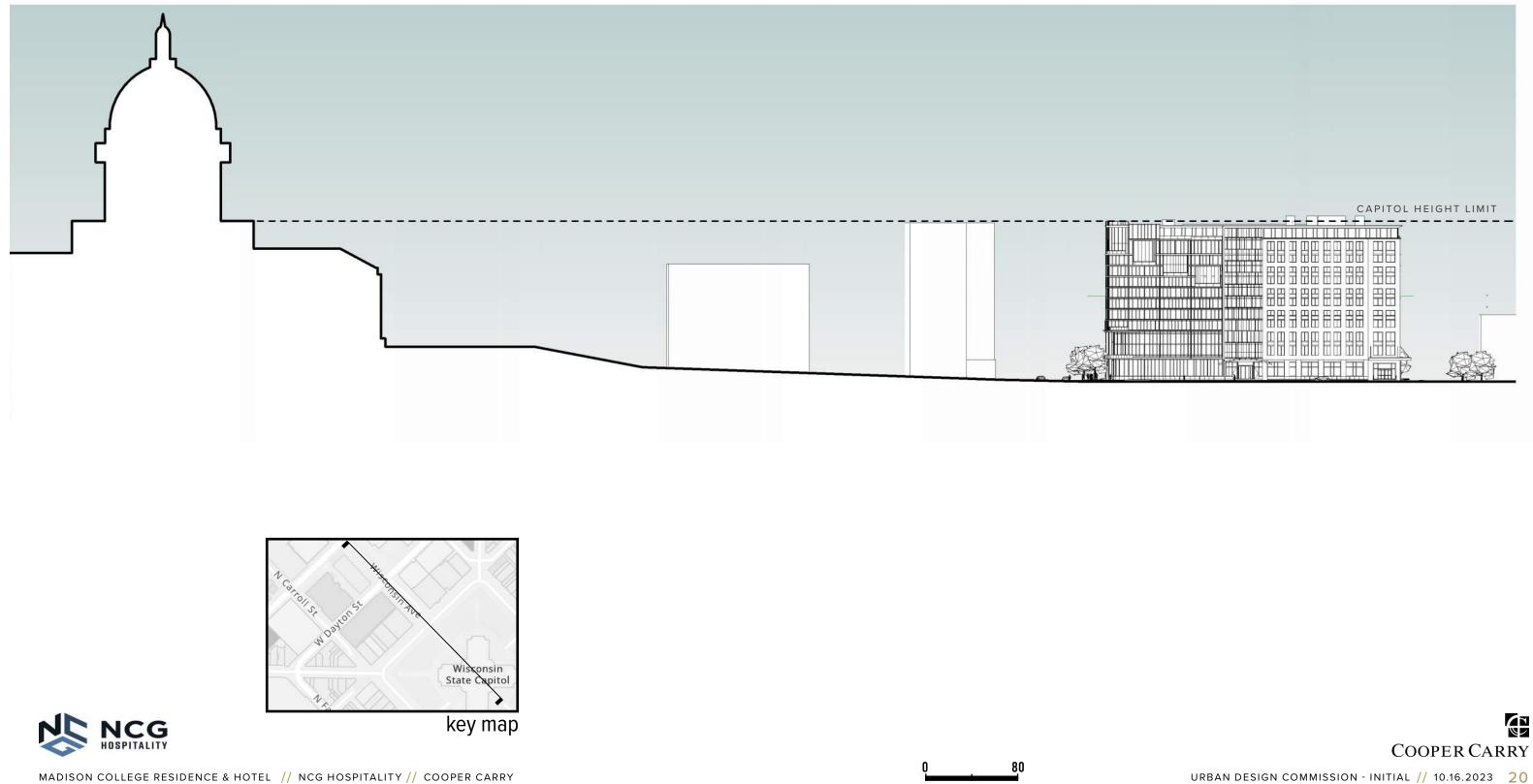
20

LEGEND SCALE: N/A

Bluegrass Lawn Sod Sod Lawn Terrace with 36" Depth Topsoil Stone Mulch Maintenance Edge Decorative Tile Concrete Paver -Pedestrian Concrete Paver - Vehicular Accent Concrete Paver - Vehicular 4'x8' Bike Parking Stall with Inverted U Bike Rack ____ 2'x6' Metal Planter with Annual Plantings by Others Right-of-Way Property Line \bigcirc Existing Tree to Remain

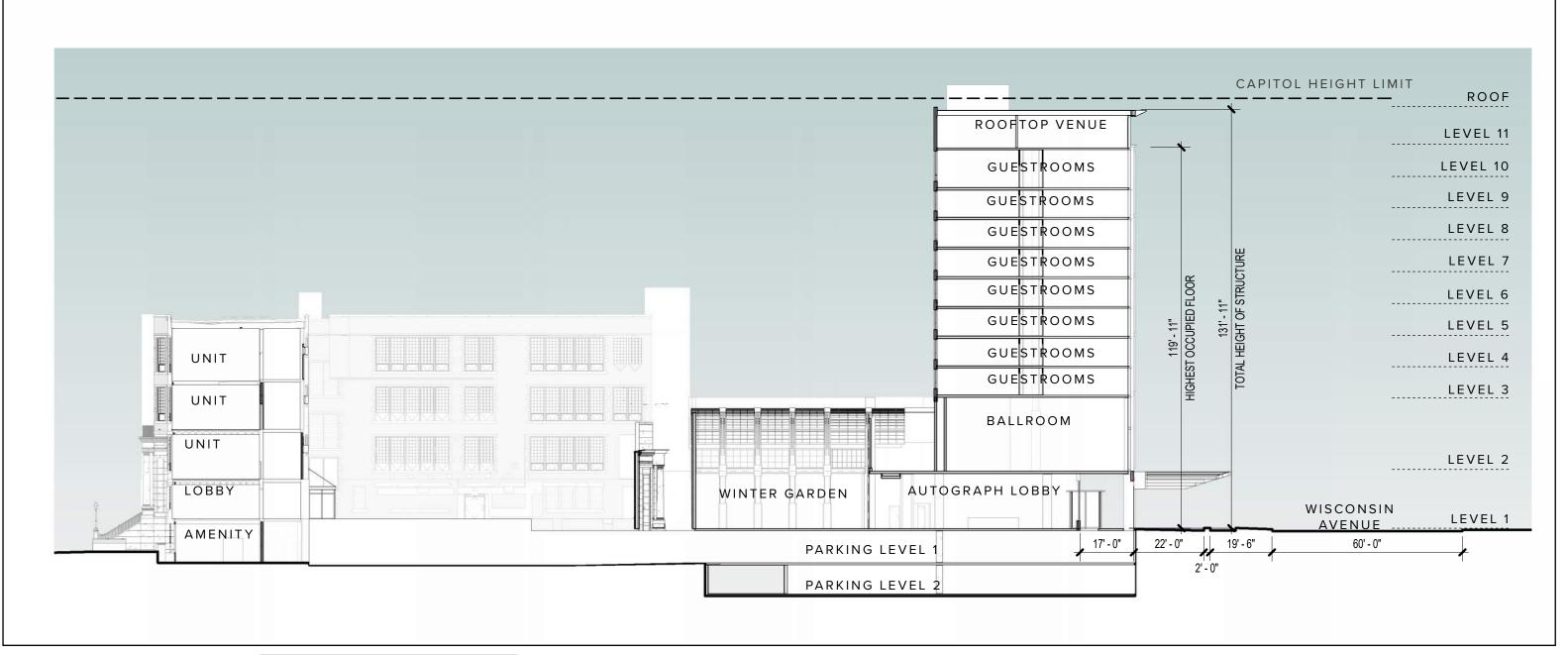


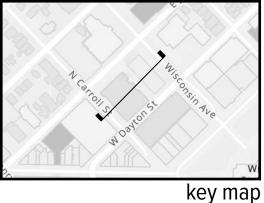
CONTEXTUAL SECTION



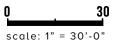
scale: 1" = 80'-0"

SITE SECTION





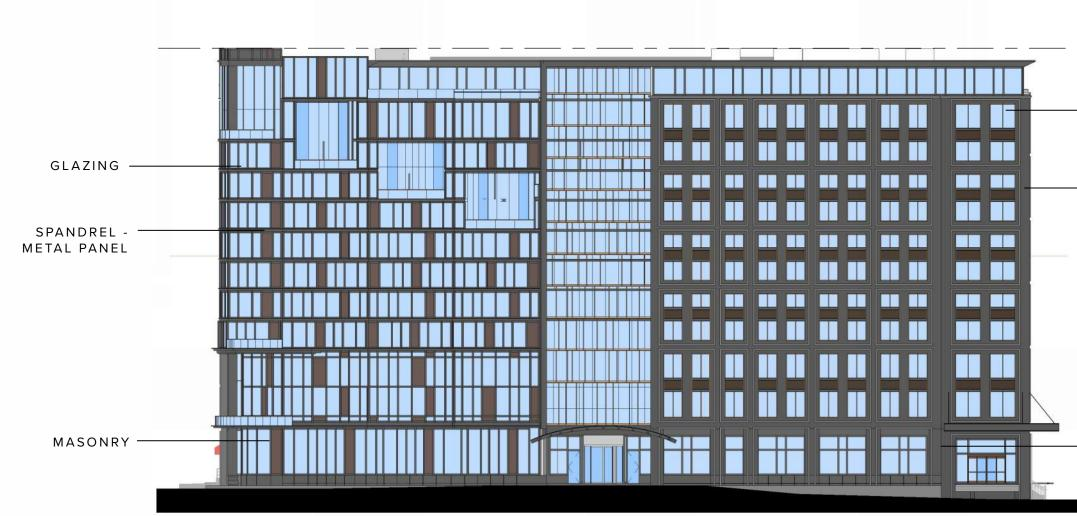


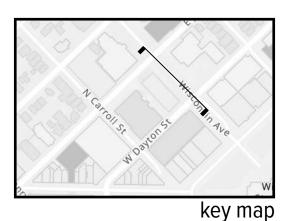






WISCONSIN AVE








masonry



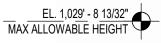
spandrel metal panel



MADISON COLLEGE RESIDENCE & HOTEL // NCG HOSPITALITY // COOPER CARRY

NCG HOSPITALITY

N



GLAZING

MASONRY

MASONRY

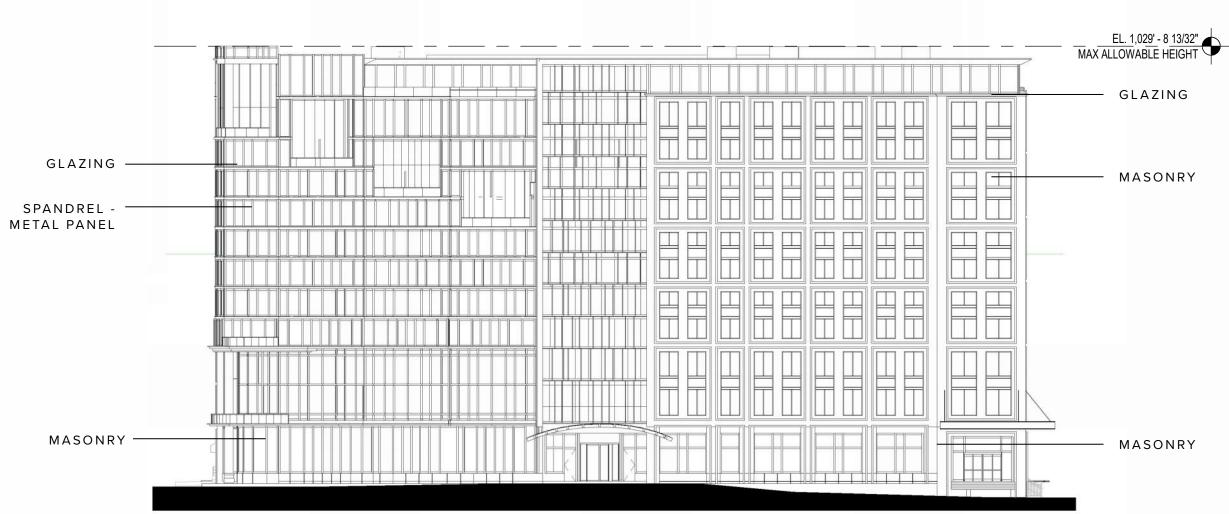


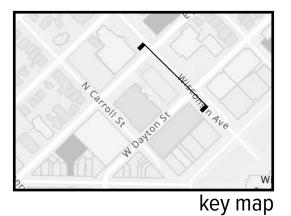
COOPER CARRY

URBAN DESIGN COMMISSION - INITIAL // 10.16.2023 22



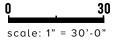
WISCONSIN AVE







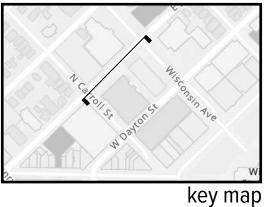






JOHNSON STREET








masonry



spandrel metal panel



MADISON COLLEGE RESIDENCE & HOTEL // NCG HOSPITALITY // COOPER CARRY

NCG

N

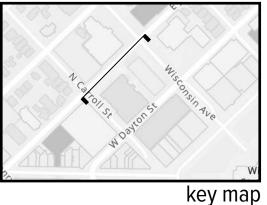


glazing

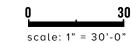
COOPER CARRY

JOHNSON STREET









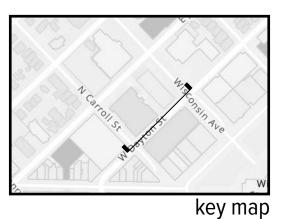
MADISON COLLEGE RESIDENCE & HOTEL // NCG HOSPITALITY // COOPER CARRY





DAYTON STREET








masonry



spandrel metal panel



MADISON COLLEGE RESIDENCE & HOTEL // NCG HOSPITALITY // COOPER CARRY

NCG

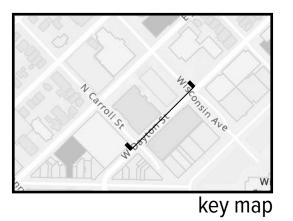
N



URBAN DESIGN COMMISSION - INITIAL // 10.16.2023 26

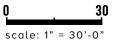
DAYTON STREET







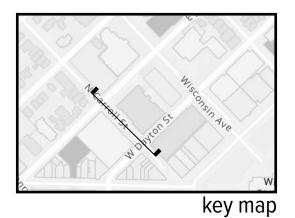






CARROLL STREET








masonry



spandrel metal panel



MADISON COLLEGE RESIDENCE & HOTEL // NCG HOSPITALITY // COOPER CARRY

NCG

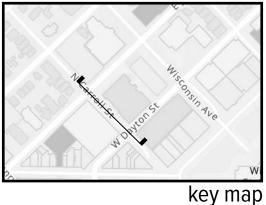
NC





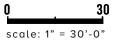
CARROLL STREET



















URBAN DESIGN COMMISSION - INITIAL // 10.16.2023 30















NORTHWEST PERSPECTIVE



MADISON COLLEGE RESIDENCE & HOTEL // NCG HOSPITALITY // COOPER CARRY



URBAN DESIGN COMMISSION - INITIAL // 10.16.2023 33

ELEVATION PROGRESS

WISCONSIN AVE & DAYTON STREET



CURRENT

DESIGN COMMENTS/RESPONSES:


• DISJOINTED FACADE / MULTIPLE BUILDINGS GROUPED TOGETHER - REFINED MASSING AND MATERIALITY





ELEVATION PROGRESS

WISCONSIN AVE



6/23 PRESENTATION

CURRENT

DESIGN COMMENTS/RESPONSES:

• GLAZING AT GRADE AND LOSS OF PEDESTRIAN SCALE - REMOVED THE DOUBLE-HEIGHT EXPRESSION CREATING A MASSING MORE SUITABLE AT THE PEDESTRIAN SCALE





ELEVATION PROGRESS

WISCONSIN AVE & JOHNSON STREET



6/23 PRESENTATION

CURRENT

DESIGN COMMENTS/RESPONSES:

• JOHNSON STREET TREATED AS A BACKDOOR - MODIFIED TOWER MASSING AND ADDED CANOPY THAT TURNS THE CORNER CREATING A SECOND FRONT DOOR





URBAN DESIGN COMMISSION - INITIAL // 10.16.2023 36