

2023

27.

티

Plotted:

Zach

User:

0F 6

CSM

Layout:

Madison/dwg\231023\_CSM.dwg

Applegate Rd,

Revive

File: W: \2023\231023\_GBA -

PREPARED BY:

300 EAST FRONT STREET MOUNT HOREB, WI 53572 w.wyserengineering.com PREPARED FOR:

GBA ARCHITECTURE & DESIGN 2248 DEMING WAY MIDDLETON, WI 53562

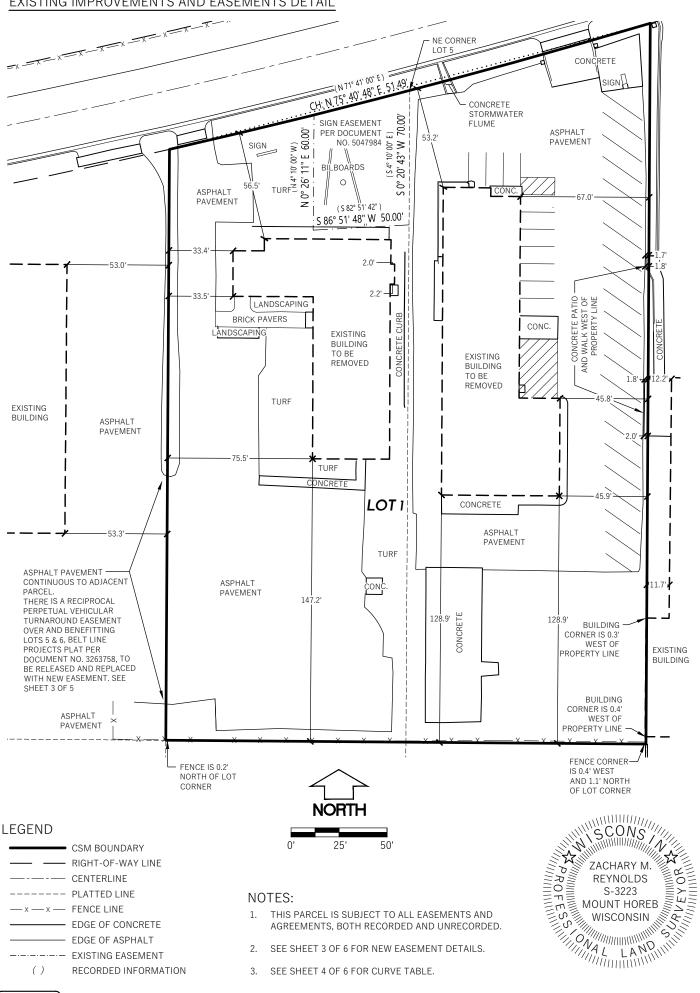
SURVEYED BY: MAL ZMR DRAWN BY: APPROVED BY: ZMR

SEE SHEET 4 OF 6 FOR CURVE TABLE.

PROJECT NO: 231023 SHEET NO: 1 of 6

VOL. \_ PAGE \_ DOC. NO. C.S.M. NO.

# CERTIFIED SURVEY MAP NO. A CONSOLIDATION OF LOTS 4 AND 5, BELTLINE PROJECTS PLAT, RECORDED IN VOLUME 16 OF PLATS ON PAGE 27 AS DOCUMENT NO. 874258, BEING A PART OF THE SOUTHWEST QUARTER OF THE SOUTHWEST QUARTER, AND PART OF THE SOUTHEAST QUARTER OF THE SOUTHWEST QUARTER OF SECTION 35, TOWNSHIP 7 NORTH, RANGE 9 EAST, CITY OF MADISON, DANE COUNTY, WISCONSIN. EXISTING IMPROVEMENTS AND EASEMENTS DETAIL LOT 5



-x - FENCE LINE - EDGE OF CONCRETE EDGE OF ASPHALT EXISTING EASEMENT

- THIS PARCEL IS SUBJECT TO ALL EASEMENTS AND AGREEMENTS, BOTH RECORDED AND UNRECORDED.
- SEE SHEET 3 OF 6 FOR NEW EASEMENT DETAILS.
- SEE SHEET 4 OF 6 FOR CURVE TABLE.

www.wyserengineering.com

()

PREPARED BY: 300 EAST FRONT STREET MOUNT HOREB, WI 53572

RECORDED INFORMATION

GBA ARCHITECTURE & DESIGN 2248 DEMING WAY MIDDLETON, WI 53562

PREPARED FOR:

ZMR DRAWN BY: APPROVED BY: ZMR PROJECT NO: 231023 SHEET NO: 2 of 6

VOL. \_ \_PAGE \_ DOC. NO. C.S.M. NO.

Madison\dwg\231023\_CSM.dwg g. Revive File: W:\2023\231023\_GBA -

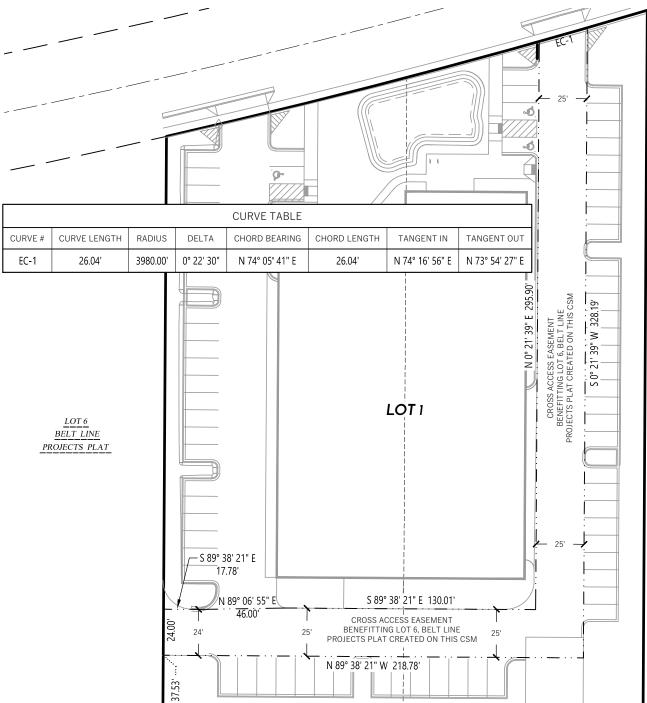
2023 Jun 27, 2

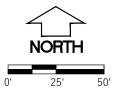
Plotted:

Zach

User:

CSM 2 OF 6





### **LEGEND**

CSM BOUNDARY RIGHT-OF-WAY LINE

> - CENTERLINE PLATTED LINE

> > PROPOSED IMPROVEMENTS EASEMENT CREATED PER THIS CSM

() RECORDED INFORMATION

#### NOTES:

- THIS PARCEL IS SUBJECT TO ALL EASEMENTS AND AGREEMENTS, BOTH RECORDED AND UNRECORDED.
- SEE SHEET 4 OF 6 FOR CURVE TABLE.
- PROPOSED SITE IMPROVEMENTS SHOWN IN GRAY.

PREPARED BY:

300 EAST FRONT STREET MOUNT HOREB, WI 53572 www.wyserengineering.com

PREPARED FOR: GBA ARCHITECTURE & DESIGN 2248 DEMING WAY MIDDLETON, WI 53562

ZMR DRAWN BY: APPROVED BY: ZMR PROJECT NO: 231023 SHEET NO: 3 of 6

VOL. \_ \_PAGE \_ DOC. NO. C.S.M. NO.

ZACHARY M.

REYNOLDS

S-3223

MOUNT HOREB

WISCONSIN

WISCONSIN

AL

LAN

MAL

LAN

MINIMAL

MINI

Jun 27, 2023 – 11:21am Plotted: Zach User: CSM 3 OF 6 Madison/dwg\231023\_CSM.dwg Applegate Rd, Revive

File: W:\2023\231023\_GBA -

## CERTIFIED SURVEY MAP NO.

A CONSOLIDATION OF LOTS 4 AND 5, BELT LINE PROJECTS PLAT, RECORDED IN VOLUME 16 OF PLATS ON PAGE 27 AS DOCUMENT NO. 874258, BEING A PART OF THE SOUTHWEST QUARTER OF THE SOUTHWEST QUARTER, AND PART OF THE SOUTHEAST QUARTER OF THE SOUTHWEST QUARTER OF SECTION 35, TOWNSHIP 7 NORTH, RANGE 9 EAST, CITY OF MADISON, DANE COUNTY, WISCONSIN.

CURVE TABLE										
CURVE #	CURVE LENGTH	RADIUS	DELTA	CHORD BEARING CHORD LENG		TANGENT IN	TANGENT OUT			
C-1	258.93'	3980.00'	3° 43′ 39"	N 75° 18' 09" E	258.89'	N 77° 09' 58" E	N 73° 26' 19" E			
C-2	251.39'	3980.00'	3° 37' 08"	N 84° 27' 59" E	921.06'	N 86° 16′ 34″ E	N 82° 39' 25" E			
C-3	253.62'	3980.00'	3° 39' 04"	N 80° 49' 53" E	921.67'	N 82° 39' 25" E	N 79° 00' 21" E			
C-4	127.79'	3980.00'	1° 50' 23"	N 78° 05' 10" E	127.79'	N 79° 00' 21" E	N 77° 09' 58" E			
( )	127.84'	*3880.00'	1° 53' 16"	N 73° 25' 48" E	127.83'					
( ^ )				N 73° 39' E	127.9'					
C-5	128.88'	3980.00'	1° 51' 19"	N 76° 14' 19" E	128.88'	N 77° 09' 58" E	N 75° 18' 39" E			
( ^ )				N 71° 41' E	128.9'					
C-6	130.05'	3980.00'	1° 52' 20"	N 74° 22' 29" E	130.04'	N 75° 18' 39" E	N 73° 26' 19" E			
( ^ )				N 69° 36' E	130.2'					
( ^ ^ )	130.13'	*3880.00'	1° 55' 18"	N 74° 19' 22" E	130.13'					
C-7	131.22'	3980.00'	1° 53' 21"	N 72° 29' 39" E	131.22'	N 73° 26′ 19″ E	N 71° 32' 59" E			
( )	131.44'	*3880.00'	1° 56' 27"	N 67° 41' 20" E	131.43'					
( ^ )				N 67° 53' E	131.4'					
( ^ ^ ^ )		*3880.00'		N 71° 49' 24" E	131.40'					
C-8	67.06'	3980.00'	0° 57' 56"	N 71° 04' 01" E	67.06'	N 71° 32' 59" E	N 70° 35' 03" E			
( )	66.56'	*3880.00'	0° 58′ 58″	N 66° 13' 38" E	66.56'					
( ^ )				N 66° 42' E	66.6'					

- ( ) PER DANE CO. RECORDS SURVEY MAP NO. 2004-01233
- ( ^ ) PER BELT LINE PROJECTS PLAT
- ( ^^ ) PER DANE CO. RECORDS SURVEY MAP NO. 2016-01540
- (^^^) PER CSM 1354

\* NOTE: RESURVEYS OF RECORD SHOW THE RADIUS OF THE SOUTHERLY R/W OF APPLEGATE ROAD AS 3880.00. HOWEVER, THE REFERENCE LINE FOR THE INITIAL WEST BELT LINE HIGHWAY R/W TAKINGS IS 3820' PER DOCUMENT NOS. 808155 & 808156. THE SOUTHERLY R/W IS 160' GREATER THAN THE REFERENCE LINE, SO THE SOUTHERLY RADIUS OF APPLEGATE ROAD R/W IS 3980.00' PER BELT LINE PROJECTS PLAT.

# LEGAL DESCRIPTION


LOTS 4 AND 5, BELT LINE PROJECTS PLAT, RECORDED IN VOLUME 16 OF PLATS ON PAGE 27 AS DOCUMENT NO. 874258, BEING A PART OF THE SOUTHWEST QUARTER OF THE SOUTHWEST QUARTER OF THE SOUTHWEST QUARTER OF SECTION 35, TOWNSHIP 7 NORTH, RANGE 9 EAST, CITY OF MADISON, DANE COUNTY, WISCONSIN.

SAID PARCEL CONTAINS 85,062 SQUARE FEET OR 1.95 ACRES.

#### SURVEYOR'S CERTIFICATE

I, ZACHARY M. REYNOLDS, WISCONSIN PROFESSIONAL LAND SURVEYOR S-3223, DO HEREBY CERTIFY THAT BY DIRECTION OF GBA ARCHITECTURE & DESIGN, I HAVE SURVEYED, DIVIDED, AND MAPPED THE LANDS DESCRIBED HEREON AND THAT THE MAP IS A CORRECT REPRESENTATION IN ACCORDANCE WITH THE INFORMATION PROVIDED. I FURTHER CERTIFY THAT THIS CERTIFIED SURVEY MAP IS IN FULL COMPLIANCE WITH CHAPTER 236.34 OF THE WISCONSIN STATUTES AND THE SUBDIVISION REGULATIONS OF THE CITY OF MADISON AND DANE COUNTY, WISCONSIN.

ZACHARY M. REYNOLDS, S-3223 WISCONSIN PROFESSIONAL LAND SURVEYOR DATE





PREPARED BY:

300 EAST FRONT STREET MOUNT HOREB, WI 53572 www.wyserengineering.com PREPARED FOR:

GBA ARCHITECTURE & DESIGN 2248 DEMING WAY MIDDLETON, WI 53562 SURVEYED BY: MAL
DRAWN BY: ZMR
APPROVED BY: ZMR

PROJECT NO: 231023
SHEET NO: 4 of 6

VOL. \_\_\_\_\_\_PAGE \_\_\_\_\_

DOC. NO. \_\_\_\_\_

C.S.M. NO. \_\_\_\_

CERTIFIED SURVEY MAP NO
A CONSOLIDATION OF LOTS 4 AND 5, BELT LINE PROJECTS PLAT, RECORDED IN VOLUME 16 OF PLATS ON PAGE 27 AS DOCUMENT NO. 874258, BEING A PART OF THE SOUTHWEST QUARTER OF THE SOUTHWEST QUARTER, AND PART OF THE SOUTHEAST QUARTER OF THE SOUTHWEST QUARTER OF SECTION 35, TOWNSHIP 7 NORTH, RANGE 9 EAST, CITY OF MADISON, DANE COUNTY, WISCONSIN.
OWNER'S CERTIFICATE
DUGGAN LAND INTERESTS II, LLC, AS OWNER, WE HEREBY CERTIFY THAT WE CAUSED THE LANDS DESCRIBED HEREON TO BE SURVEYED, DIVIDED MAPPED AND DEDICATED AS SHOWN. I ALSO CERTIFY THAT THIS CERTIFIED SURVEY MAP IS REQUIRED BY S. 236.34 OF THE WISCONSIN STATE STATUES TO BE SUBMITTED TO THE CITY OF MADISON FOR APPROVAL.
BY:
JOSH DUGGAN, MANAGING MEMBER DUGGAN LAND INTERESTS II, LLC
STATE OF WISCONSIN) SS DANE COUNTY ) SS
PERSONALLY CAME BEFORE ME THIS DAY OF, 2023, THE ABOVE NAMED
MANAGING MEMBER FOR DUGGAN LAND INTERESTS II, LLC, JOSH DUGGAN, TO ME KNOWN TO BE THE PERSON WHO EXECUTED THE FOREGOING INSTRUMENT, AND ACKNOWLEDGED THE SAME.
NOTARY PUBLIC, STATE OF WISCONSIN  MY COMMISSION EXPIRES
CONSENT OF MORTGAGEE  FORTIFI BANK, A BANKING ASSOCIATION DULY ORGANIZED AND EXISTING UNDER AND BY VIRTUE OF THE LAWS OF THE STATE OF WISCONSIN, MORTAGAGEE OF THE ABOVE DESCRIBED LAND, DOES HEREBY CONSENT TO THE SURVEY, DIVIDING, MAPPING AND DEDICATION OF THE LAND DESCRIBED ON THIS CERTIFIED SURVEY MAP AND DOES HEREBY CONSENT TO THE OWNER'S CERTIFICATE.  BY:    Dave Mils   Senior vice President, Business Banking Fortifi Bank    STATE OF WISCONSIN) SS DANE COUNTY ) SS
PERSONALLY CAME BEFORE ME THIS DAY OF, 2023, THE ABOVE
NAMED BANKING ASSOCIATION, FORTIFI BANK, SENIOR VICE PRESIDENT, BUSINESS BANKING, DAVE MILS, TO ME KNOWN TO BE THE PERSON WHO EXECUTED THE FOREGOING INSTRUMENT, AND ACKNOWLEDGED THE SAME.
NOTARY PUBLIC, STATE OF WISCONSIN  MY COMMISSION EXPIRES
SCONS  ZACHARY M.  REYNOLDS  S-3223  WISCONSIN  WISCONSIN  ALLAN  ALLAN  MINIMAL  LAN  MINIMAL  LAN  MINIMAL  LAN  MINIMAL  LAN  MINIMAL  LAN  MINIMAL  LAN  MINIMAL  MINIMAL

File: W:\2023\231023\_GBA - Revive, Applegate Rd, Madison\dwg\231023\_GSM-Sheets.dwg Layout: CSM 5 of 6 User: Zach Plotted: Jun 27, 2023 - 12:40pm

WYSER ENGINEERING

PREPARED FOR: GBA ARCHITECTURE & DESIGN 2248 DEMING WAY MIDDLETON, WI 53562

SURVEYED BY: MAL
DRAWN BY: ZMR
APPROVED BY: ZMR

PROJECT NO: 231023

SHEET NO: 5 of 6

VOL. \_\_\_\_\_PAGE \_\_\_\_\_

DOC. NO. \_\_\_\_


C.S.M. NO. \_\_\_\_

<b>CERTIFIED</b>	SURVEY MAP NO.	
CLNIIIILD	JUNYET MATTAU.	

A CONSOLIDATION OF LOTS 4 AND 5, BELT LINE PROJECTS PLAT, RECORDED IN VOLUME 16 OF PLATS ON PAGE 27 AS DOCUMENT NO. 874258, BEING A PART OF THE SOUTHWEST QUARTER OF THE SOUTHWEST QUARTER, AND PART OF THE SOUTHEAST QUARTER OF THE SOUTHWEST QUARTER OF SECTION 35, TOWNSHIP 7 NORTH, RANGE 9 EAST, CITY OF MADISON, DANE COUNTY, WISCONSIN.

MADISON COMM	ON COUNCIL CERTIFIC	CATE			
RESOLVED THAT THE	S CERTIFIED SURVEY MAP L	OCATED IN TH	E CITY OF MADISON WAS HE	ERBY APPROVED BY ENA	CTMENT
NUMBER	, FILE ID NUMBER		, ADOPTED ON THIS	DAY OF	, 2023.
DATED THIS	DAY OF	, 2023.			
MARIBETH WITZEL-B	EHL, CITY CLERK,				
CITY OF MADISON					
CITY OF MADISO	N PLAN COMMISSION	CERTIFICAT	E		
APPROVED FOR RECO	ORDING PER THE SECRETAF AN COMMISSION.	RY OF THE			
MATTHEW WACHTER	·,	DATE:			
SECRETARY OF THE I	PLAN COMMISSION				







File:

300 EAST FRONT STREET MOUNT HOREB, WI 53572 www.wyserengineering.com PREPARED FOR:

GBA ARCHITECTURE & DESIGN 2248 DEMING WAY MIDDLETON, WI 53562

SURVEYED BY: DRAWN BY:

ZMR ZMR APPROVED BY:

231023 PROJECT NO: SHEET NO: 6 of 6