# STREET USE PERMIT APPLICATION

EVENT INFORMATION			
Name of Event:			
Event Organizer/Sponsor:			
	ales Tax Exemption Number: ES#: Tax Exempt Number:	🗌 Yes	🗌 No
Address:			
City/State/Zip:			
Primary Contact:	Work Phone:		
Email:	Phone During Event:		
Website:	FAX:		
Secondary Contact:	Work Phone:		
Email:	Phone During Event:		
Annual Event?		🗌 Yes	🗌 No
Charitable Event? If Yes, Name of charity to receive donations:		🗌 Yes	🗌 No
Estimated Attendance:	(CERTIFICATE OF INSURANC	CE MAY BE RE	QUIRED)
Public Amplification? (not allowed after 11 p.m.): Hours: to		🗌 Yes	🗌 No
EVENT CATEGORY         Run/Walk       Music/Concert         Other:       Community / Neighborhood Event series	al 🗌 Rally 🗌 Parking (i.e	e., bagging r	neters)
LOCATION REQUESTED			
<ul> <li>Capitol Square (note specific blocks below)</li> <li>30 on the Square (aka top of 100 block of State Street Street Names and Block Numbers: No street closure:</li> </ul>		ed below)	
EVENT DATE(S)/SCHEDULE			
Date(s) of Event:see attached schedule	Event Start and End Times:		
Rain Date (if any):	Set-Up Start Time:		
	Take-Down Start Time and End Times:	STREETS RE	OPENED
Will sponsor apply for temporary class B license to serve If class B license is denied, will the event(s) occur?	or sell beer/wine for this event?	☐ Yes ☐ Yes	□ No □ No
By initialing, I/we waive the 21-day decision requ	irement.		
APPLICATION SIGNATURE			
BY SIGNING THIS APPLICATION, THE "EVENT ORGANIZER/SPONS CITY AND ITS OFFICERS, OFFICIALS, EMPLOYEES AND AGENTS I	OR" LISTED ABOVE AGREES TO INDEMNIFY, DEFEI HARMLESS AGAINST ALL CLAIMS, LIABILITY, LOSS,	ND, AND HOLE DAMAGE, OR	D THE

CITY AND ITS OFFICERS, OFFICIALS, EMPLOYEES AND AGENTS HARMLESS AGAINST ALL CLAIMS, LIABILITY, LOSS, DAMAGE, OR EXPENSE INCURRED BY THE CITY ON ACCOUNT OF ANY INJURY TO OR DEATH OF ANY PERSON OR ANY DAMAGE TO PROPERTY CAUSED BY OR RESULTING FROM THE ACTIVITIES FOR WHICH THE PERMIT IS GRANTED.

Date Park Reservatin Time	Event Time	Park	NRT	Street Use Location	Street Use Need	Porta-Potty Needed Primary Contact	Secondary Contact
		Aldo Leopold	Leopold	Traceway Dr. and Luann Ln 40 ft each way from the			
20-Jun 3:00 - 8:30 p.m.	5:00 - 8:00 p.m.			intersection (northside only)	No Parking Signs	Yes	
		Aldo Leopold	Leopold	Traceway Dr. between Pike Dr. and Luann Ln. (northside			
18-Jul 3:00 - 8:30 p.m.	5:00 - 8:00 p.m.	•		only)	No Parking Signs	Yes	
		Aldo Leopold	Leopold	Traceway Dr. between Pike Dr. and Luann Ln. (northside			
1-Aug 3:00 - 8:30 p.m.	5:00 - 8:00 p.m.			only) Traceway Dr. between Pike	No Parking Signs	Yes	
		Aldo Leopold	Leopold	Dr. and Luann Ln. (northside			
15-Aug 3:00 - 8:30 p.m.	5:00 - 8:00 p.m.			only)	No Parking Signs	Yes	
26-Jun 3:00 - 8:30 p.m.	5:00 - 8:00 p.m.	Allied	Allied	Gene Park Place (eastside of street)	No Parking Signs	Yes	
	·						
10-Jul 3:00 - 8:30 p.m.	5:00 - 8:00 p.m.	Allied	Allied	Gene Park Place (eastside of street)	No Parking Signs	Yes	
24-Jul 3:00 - 8:30 p.m.	5:00 - 8:00 p.m.	Allied	Allied	Gene Park Place (eastside of street)	No Parking Signs	Yes	
				Gene Park Place (eastside of			
7-Aug 3:00 - 8:30 p.m.	5:00 - 8:00 p.m.	Allied	Allied Teresa Ter/	street)	No Parking Signs Nothing needed -	Yes	
17-Jul 3:00 - 8:30 p.m.	5:00 - 8:00 p.m.	Elver	PEPR	Circle drive area in front of shelter - marked no parking	marked no parking w/ room for fire lane		
		Elver	Teresa Ter/	Circle drive area in front of	Nothing needed - marked no parking		
31-Jul 3:00 - 8:30 p.m.	5:00 - 8:00 p.m.		PEPR	shelter - marked no parking	w/ room for fire lane		
		Elver	Teresa Ter/	Circle drive area in front of	Nothing needed - marked no parking		
14-Aug 3:00 - 8:30 p.m.	5:00 - 8:00 p.m.		PEPR	shelter - marked no parking	w/ room for fire lane	-	
			Teresa Ter/				
5-Jul 3:00 - 8:30 p.m.	5:00 - 8:00 p.m.	Hammersley	PEPR	6114 Hammersley Rd	No Parking Signs	Yes	
			Teresa Ter/ PEPR				
19-Jul 3:00 - 8:30 p.m.	5:00 - 8:00 p.m.	Hammersley	FLFK	6114 Hammersley Rd	No Parking Signs	Yes	
			Teresa Ter/ PEPR				
2-Aug 3:00 - 8:30 p.m.	5:00 - 8:00 p.m.	Hammersley		6114 Hammersley Rd	No Parking Signs	Yes	
			Teresa Ter/ PEPR				
16-Aug 3:00 - 8:30 p.m.	5:00 - 8:00 p.m.	Hammersley		6114 Hammersley Rd	No Parking Signs	Yes	
28-Jun 3:00 - 8:30 p.m.	5:00 - 8:00 p.m.	Meadowood	Balsum/Russ	Leland Dr. from Thrush Ln to Balsum Rd (westside only)	No Parking Signs	Yes	
20 Juli 5.00 0.50 p.m.	5.00 0.00 p.m.	Meddowood	balsanijitasse		No Farking Signs		
12-Jul 3:00 - 8:30 p.m.	5:00 - 8:00 p.m.	Meadowood	Balsum/Russe	Leland Dr. from Thrush Ln to Balsum Rd (westside only)	No Parking Signs	Yes	
				Leland Dr. from Thrush Ln to			
26-Jul 3:00 - 8:30 p.m.	5:00 - 8:00 p.m.	Meadowood	Balsum/Russe	Balsum Rd (westside only)	No Parking Signs	Yes	
				Leland Dr. from Thrush Ln to			
9-Aug 3:00 - 8:30 p.m.	5:00 - 8:00 p.m.	Meadowood	Balsum/Russe	Balsum Rd (westside only) Snowy Owl Dr from Horned	No Parking Signs	Yes	
C Hul 2:00 - 0:20	5-00 0-00 a m	Owl Creek	Owl Creek	Owl Dr to Great Gray Dr.	No Darking Cines	N	
6-Jul 3:00 - 8:30 p.m.	5:00 - 8:00 p.m.	Owl Creek	Owl Creek	(westside only) Snowy Owl Dr from Horned	No Parking Signs	Yes	
20-Jul 3:00 - 8:30 p.m.	5:00 - 8:00 p.m.			Owl Dr to Great Gray Dr. Snowy Owl Dr from Horned	No Parking Signs	Yes	
3-Aug 3:00 - 8:30 p.m.	5:00 - 8:00 p.m.	Owl Creek	Owl Creek	Owl Dr to Great Gray Dr. (westside only)	No Parking Signs	Yes	
5 Nog 5.00 - 0.00 p.m.	5.00 0.00 p.m.	0.10	0.15	Snowy Owl Dr from Horned	i anding aigina		
17-Aug 3:00 - 8:30 p.m.	5:00 - 8:00 p.m.	Owl Creek	Owl Creek	Owl Dr to Great Gray Dr. (westside only)	No Parking Signs	Yes	
					Nothing needed -		
20 Jun 2000 0 20	5.00 0.00	Penn	South	Fisher St. from Dane St. to	marked no parking		
29-Jun 3:00 - 8:30 p.m.	5:00 - 8:00 p.m.			Buick st.	w/ room for fire lane		
		Penn	South	Fisher St. from Dane St. to	Nothing needed - marked no parking		
13-Jul 3:00 - 8:30 p.m.	5:00 - 8:00 p.m.			Buick st.	w/ room for fire lane		
		Penn	South		Nothing needed -		
27-Jul 3:00 - 8:30 p.m.	5:00 - 8:00 p.m.		Journ	Fisher St. from Dane St. to Buick st.	marked no parking w/ room for fire lane		
		Penn	South	Fisher St. from Dane St. to	Nothing needed - marked no parking		
10-Aug 3:00 - 8:30 p.m.	5:00 - 8:00 p.m.		Brentwood/	Buick st. Trailsway- from Brentwood	w/ room for fire lane Nothing needed -	-	
28-lup 2:00 - 9:30 s m	5-00 - 8-00 s m	Warner (Brentwood neigh. on Trailsway)	Northport	Prkwy & Monterary Dr.	marked no parking w/ room for fire lane	Vor	
28-Jun 3:00 - 8:30 p.m.	5:00 - 8:00 p.m.	Warner (Brentwood	Corridor Brentwood/	(northside only) Trailsway- from Brentwood	Nothing needed -	103	
12-Jul 3:00 - 8:30 p.m.	5:00 - 8:00 p.m.	neigh. on Trailsway)	Northport Corridor	Prkwy & Monterary Dr. (northside only)	marked no parking w/ room for fire lane	Yes	
		Warner (Brentwood	Brentwood/	Trailsway- from Brentwood Prkwy & Monterary Dr.	Nothing needed -		
	5 00 0	neigh. on Trailsway)	Northport Corridor	(northside only)	marked no parking		
26-Jul 3:00 - 8:30 p.m.	5:00 - 8:00 p.m.				w/ room for fire lane	res	

9-Aug 3:00 - 8:30 p.m.	5:00 - 8:00 p.m.	Warner (Brentwood neigh. on Trailsway)		Trailsway- from Brentwood Prkwy & Monterary Dr. (northside only)	Nothing needed - marked no parking w/ room for fire lane	Yes
27-Jun 3:00 - 8:30 p.m.	5:00 - 8:00 p.m.	Worthington	Darbo	Rosemary Ave. between Worthington Ave. to Webb Ave. (eastside only)	No Parking Signs	Yes
11-Jul 3:00 - 8:30 p.m.	5:00 - 8:00 p.m.	Worthington	Darbo	Rosemary Ave. between Worthington Ave. to Webb Ave. (eastside only)	No Parking Signs	Yes
25-Jul 3:00 - 8:30 p.m.	5:00 - 8:00 p.m.	Worthington	Darbo	Rosemary Ave. between Worthington Ave. to Webb Ave. (eastside only)	No Parking Signs	Yes
8-Aug 3:00 - 8:30 p.m.	5:00 - 8:00 p.m.	Worthington	Darbo	Rosemary Ave. between Worthington Ave. to Webb Ave. (eastside only)	No Parking Signs	Yes

# **Allied Park**

### Partners

Greeter Table
Food Cart #1
MSCR fit2go
Dream Bus
Art Cart
REAP
Clerks Office - Voter Reg.
Fire Lane Clearance

### Mondays

Set-up 4:30p, Event 5-8p

6/26/2023 7/10/2023 7/24/2023 8/7/2023



# **Brentwood Parks Alive**

Brentwood Parks Alive Site Map Key

Dreambus
Art Cart

🖑 Fire Lane Clearance

💐 Food Cart

NPC Food Table - 10x10 tent

🔷 DJ Table

🗳 Dane Co Trash Lab

次 Fit 2 Go

Clerks Office Table

🔷 Food Cart

🔷 Girls Inc. games

🔷 MPL & Art

Untitled layer

Wednesdays Set-up 4:30p, Event 5-8p 6/28/2023 7/12/2023 7/26/2023



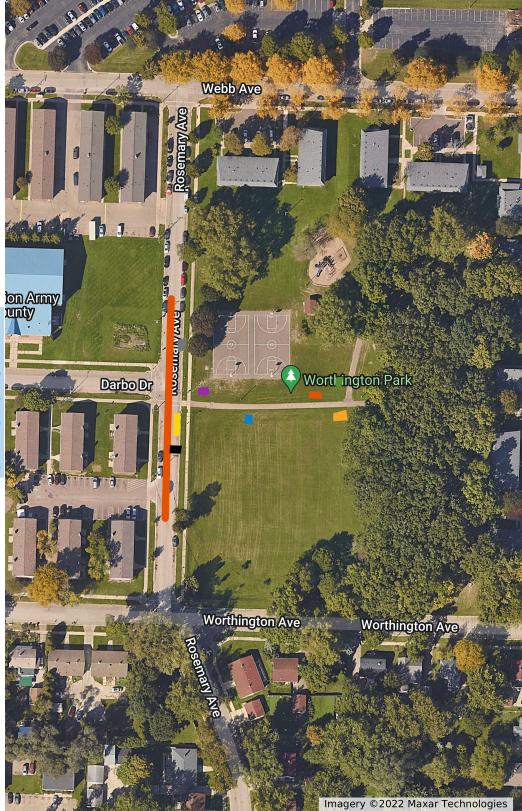
# **Darbo-Worthington Park**

## Partners

 Food Truck #1
 Greeter
 MSCR fit2go
 Dream Bus
 Art Cart
 Food Truck #2
 Fire Lane Clearance
 REAP
 REAP
 Clerks Office - Voter Registration

6/27/2023 7/11/2023 7/25/2023

8/8/2023



# Hammersley Park

### Untitled layer

# Movie in the park set up space Food cart #1 food cart #2 DJ

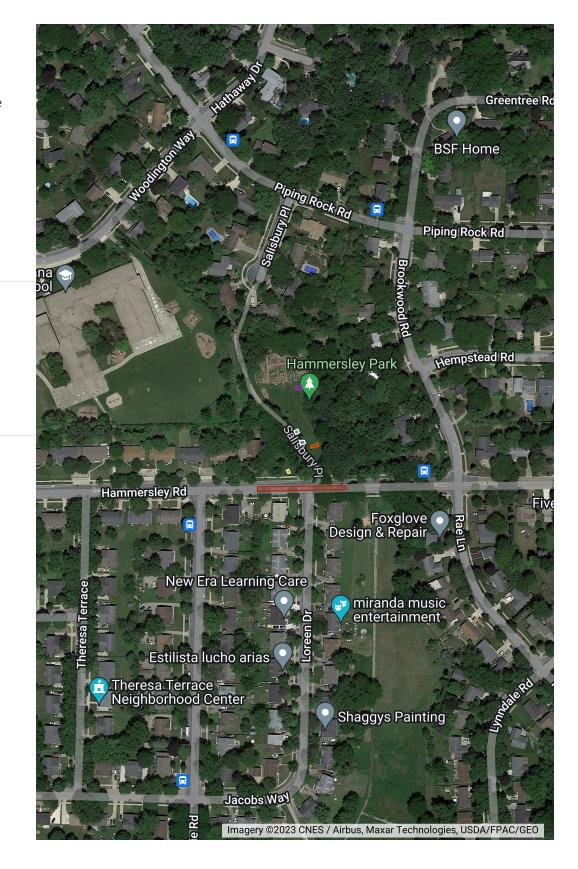
### Untitled layer

toilets

Ŷ

fire lane clearance

5-8pm July 5 July 19 August 2 August16



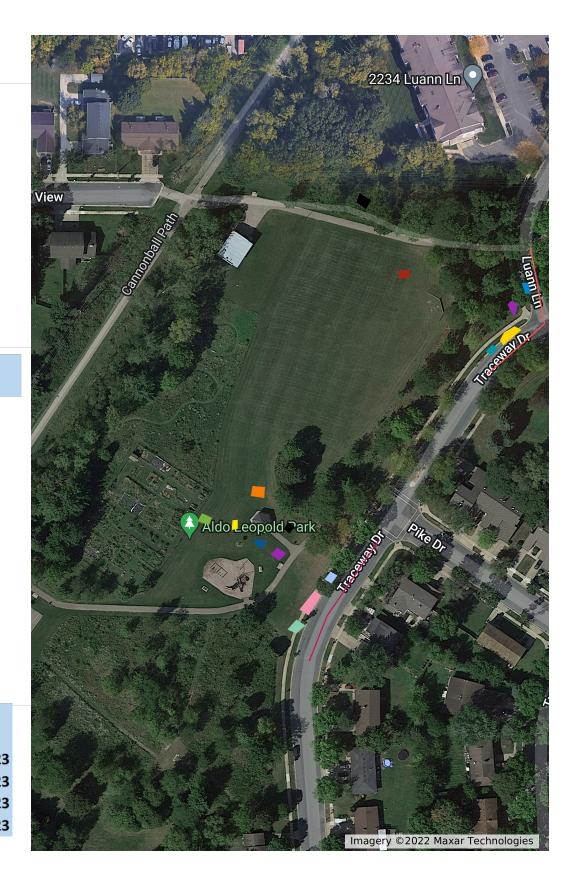
# Leopold park

Untitled layer

Partners - June 21 st Event mscr table - Fit 2 Go dream bus food cart #1 food cart #2 food cart #2 food cart #2 Clerks office - Voter Registration fire Lane Clearance

Dream Bus - july 5th
 Food Cart #1 - July 5th
 Fit 2 go - learn to garden
 Food Cart #2 - July 5th
 Greeter Table - July 5th
 MSCR Fit2Go - July 5th
 MSCR Fit2Go - July 5th
 Art Cart - July 5th
 Art Cart - July 5th
 REAP
 Fire Lane

Tuesdays Set-up 4:30p, Event 5-8p 6/20/2023 7/18/2023 8/1/2023 8/15/2023



# **Meadowood Park**

### partners

🔷 greeter 🔷 Movie Food Cart 1 Food Cart 2 🔷 Dane County Trash Lab Art Cart MSCR Fit2Go Clerk's Office 🔷 Madison Reading Project 🞝 DЛ **A**Library MSCR Girls Inc. Trace Paint Fire Lane Clearance Fire Lane Clearance Porta Potty

# Wednesdays

### Set-up 4:30p, Event 5-8p

6/28/2023 7/12/2023 7/26/2023 8/9/2023

Wednesdays Set-up 4:30p, Event 5-8p 6

6/28/2023 7/12/2023 7/26/2023 8/9/2023




# **Owl Cree Parks Alive site map**

# Untitled layer

- <br/>
  Øream Bus
- 凚 Food Cart
- 凚 Fit 2 Go
- 🗳 Dane Co Trash Lab
- 🧳 Fire Lane
- 🗳 MSCR activities
- 💐 Clerks Office
- ኞ Face Painting & Art
- 凚 Movie Screen
- 🔷 Ice Cream

# Thursdays Set-up 4:30p, Event 5-8p

7/6/2023 7/20/2023 8/3/2023 8/17/2023



# Penn Park

### Partners

🔷 greeter 🔷 Dream Bus 🎝 Madison Reading Project Storytellers Art Cart  $\mathcal{L}$ Maydm/Independence School/UW Partner/DJ Ľ Vaccination Clinic - Public Health 27 Edgewood Partner Concession Stand Clerk's Office MSCR Fit2Go/MSCR Activity 4 Fire Lane Clearance Food Cart 1 Food Cart 2 Thursdays

Set-up 4:30p, Event 5-8p 6/29/2023 7/13/2023 7/27/2023 8/10/2023

