SYCAMORE PARK MASTER PLANNING UPDATE EFFORT



Board of Park Commissioners 04/19/2023

SYCAMORE PARK



MASTER PLAN PROCESS



Solicit feedback and comments from Board of Park Commissioners

Public Input Meeting #1

Public Input Meeting #2

Public Input Meeting #3

Board of Park
Commissioners

Informational – April 19th

Potential Adoption – May 17th

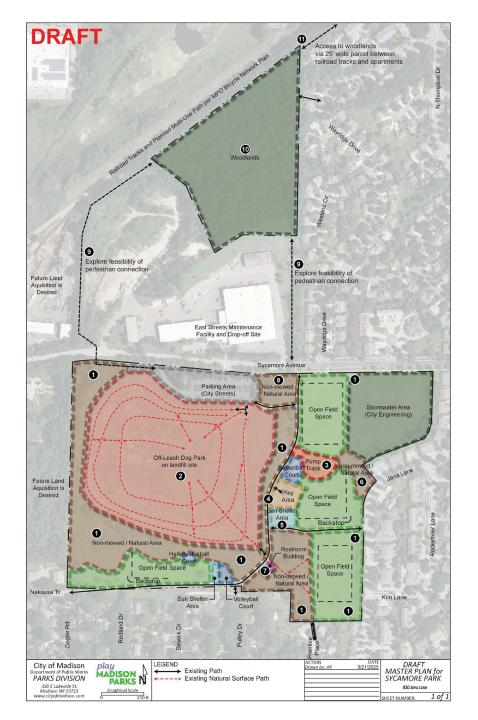


MASTER PLAN

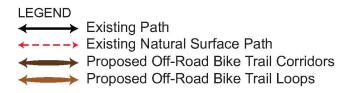
Sycamore Park Master Plan

List of Master Plan Improvements

- Off-road mountain bike trails. Trail segments to be designed for varying abilities and also intended for use by existing mountain bike teams from Madison East and Madison Lafollete High Schools.
- Improvements to existing dog park including trail stabilization, add seperated entrance to small dog area, add dual gate entrance to existing entrance in southeast corner, add lighting focused on entrance area, explore adding alternatives to add shade in summer and wind block in winter.
- 3 Area for asphalt pump track.
- 4 Drainage improvements for section of path adjacent to playground and basketball court.
- 5 Area for new sun shelter including new accessible path from main bike/pedestrian path.
- 6 Non-mowed / naturalized area with native grasses and forbs.
- New restroom building to include restrooms, water access, and lighting.
- 8 Non-mowed / naturalized area with native grasses and forbs.
- Potential trail connections from Sycamore Ave. to the woodland parcel. The eastern connection is preferred as the most direct route. However, both options should be explored and creating both connections would create a beneficial loop for bike and pedestrian connectivity.
- Evaluate existing social trails and build purpose-built hiking trails and mountain biking trails. Develop a management plan for the woodlands.
- 11 Improve access and signage to woodlands from N Thompson Drive.



MASTER PLAN






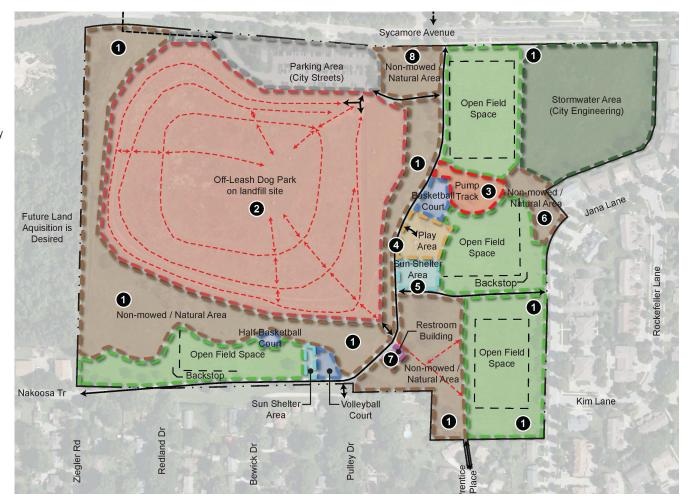
0

Off-road mountain bike trails. Trail segments to be designed for varying abilities and also intended for use by existing mountain bike teams from Madison East and Madison Lafollete High Schools.

MASTER PLAN (SOUTH)

- Off-road mountain bike trails. Trail segments to be designed for varying abilities and also intended for use by existing mountain bike teams from Madison East and Madison Lafollete High Schools.
- Improvements to existing dog park including trail stabilization, add seperated entrance to small dog area, add dual gate entrance to existing entrance in southeast corner, add lighting focused on entrance area, explore adding alternatives to add shade in summer and wind block in winter.
- 3 Area for asphalt pump track.
- 4 Drainage improvements for section of path adjacent to playground and basketball court.
- Area for new sun shelter including new accessible path from main bike/pedestrian path.
- 6 Non-mowed / naturalized area with native grasses and forbs.
- New restroom building to include restrooms, water access, and lighting.
- 8 Non-mowed / naturalized area with native grasses and forbs.





MASTER PLAN (NORTH)

- Potential trail connections from Sycamore Ave. to the woodland parcel. The eastern connection is preferred as the most direct route. However, both options should be explored and creating both connections would create a beneficial loop for bike and pedestrian connectivity.
- Evaluate existing social trails and build purpose-built hiking trails and mountain biking trails. Develop a management plan for the woodlands.
- Improve access and signage to woodlands from N Thompson Drive.

