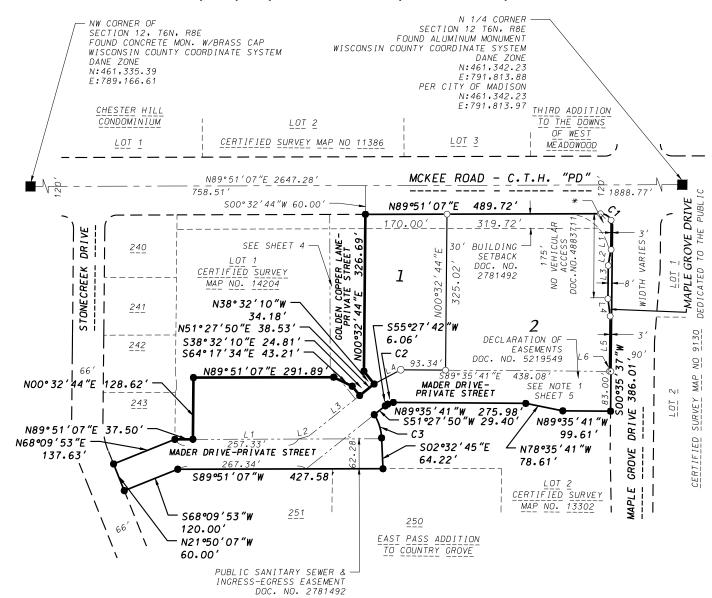
LOT 2, CERTIFIED SURVEY MAP NO. 14204, AND A PORTION OF MCKEE ROAD, VACATED BY THE CITY OF MADISON, RES-_____, DOC. NO._____, LOCATED IN THE NW1/4 OF THE NW1/4 SECTION 12, T6N, R8E, CITY OF MADISON, DANE COUNTY, WISCONSIN



		<u></u>	URVE TABL	<u> </u>			
CURVE NUMBER	RADIUS (FEET)	CHORD (FEET)	ARC (FEET)	CHORD BE AR I NG	CENTRAL ANGLE	TANGENT BEARING	LOT AREAS
1 LOT 2 ROW	25.00 25.00 25.00	35.58 25.90 12.25	39.59 27.22 12.37	S44°46′38″E S58°57′21″E S13°35′06″E	90° 44′30″ 62°23′04″ 28°21′26″		LOT 1 - 52,292 SQ. FT.
2 3	20.50 98.50	12.31 50.93	12.50 51.51	\$72°56′00″W \$17°31′38″F	35°56′38″ 29°57′46″	IN-532°30′31°	LOT 2 - 228,142 SQ. FT.

PUBLIC STREET EASEMENT & PRIVATE STORMWATER MANAGEMENT EASEMENT LINE TABLE

LINE	BEARING & LENGTH
L 1	S89°51′07″W - 219.79′
L2	S73°40′01″W - 22.84′
L 3	S51°27′50″W - 135.20′
L4	S61°57′45″W - 62.76′
L5	S38°32′10″E - 24.81′
L6	S64°17′34″E - 43.21′
L 7	N89°51′07″E - 291.89′
L8	NOO°32′44″E - 128.62′
L 9	N51°27′50″E - 181.60′
110	S89°51'07"W - 160.24

D'ONOFRIO KOTTKE AND ASSOCIATES, INC.

7530 Westward Way, Madison, WI 53717 Phone: 608.833.7530 • Pax: 608.833.1089

YOUR NATURAL RESOURCE FOR LAND DEVELOPMENT

<u>LEGEND</u> FOUND 3/4" IRON REBAR

O PLACED 3/4"X18" IRON REBAR (WT.=1.5LBS./FT.)

GRID NORTH
WISCONSIN COUNTY
COORDINATE SYSTEM
DANE ZONE THE NORTH
LINE OF THE NW1/4
SEC. 12, T6N, R8E
BEARS N89°51'07"E
0 200

Scale 1" = 200'

SHEET 1 OF 7

MAPLE GROVE	
RIGHT-OF-WAY LINE	TABLE

L1 - S00°35'37"W 61.00' L2 - S09°10'29"W 34.00' L3 - S00°35'37"W 69.00' L4 - S07°23'23"E 36.00' L5 - S00°35'37"W 115.62'

L5 - S00°35′37″W 115.62 L6 - S89°35′41″E 3.00′

* PUBLIC RIGHT-OF-WAY VACATED BY CITY OF MADISON RES-____ RECORDED AS DOC. NO.

DATE: November 22, 2022

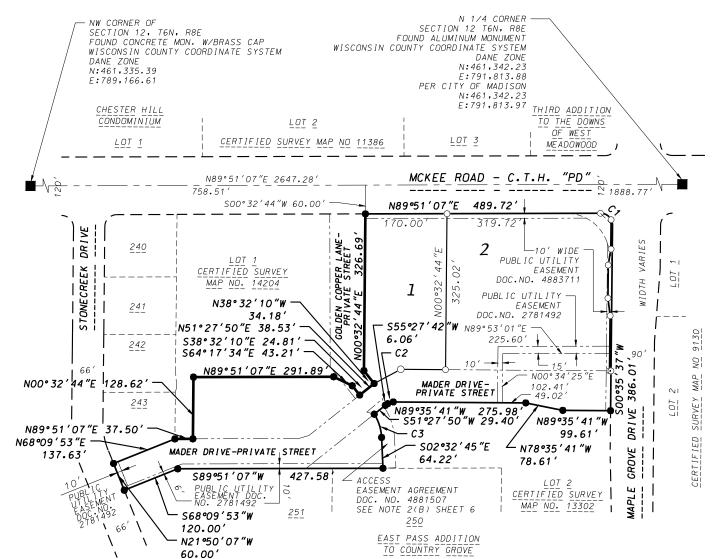
F.N.: 22-07-105

C.S.M. NO.

DOC. NO.

SHEET.

LOT 2, CERTIFIED SURVEY MAP NO. 14204, AND A PORTION OF MCKEE ROAD, VACATED BY THE CITY OF MADISON, RES-_____, DOC. NO._____, LOCATED IN THE NW1/4 OF THE NW1/4 SECTION 12, T6N, R8E, CITY OF MADISON, DANE COUNTY, WISCONSIN







7530 Westward Way, Madison, WI 53717 Phone: 608.833.7530 • Pax: 608.833.1089

YOUR NATURAL RESOURCE FOR LAND DEVELOPMENT

GRID NORTH
WISCONSIN COUNTY
COORDINATE SYSTEM
DANE ZONE THE NORTH
LINE OF THE NW1/4
SEC. 12, T6N, R8E
BEARS N89°51'07"E
0 200

	_		
Scale	1 "	=	200′

SHEET 2 OF 7

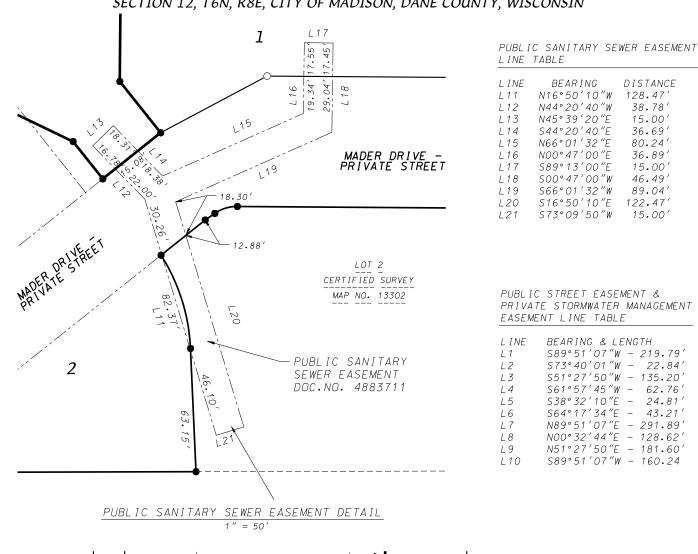
DATE: November 22, 2022

F.N.: 22-07-105

C.S.M. NO.

DOC. NO. SHEET _______

LOT 2, CERTIFIED SURVEY MAP NO. 14204, AND A PORTION OF MCKEE ROAD, VACATED BY THE CITY OF MADISON, RES-_____, DOC. NO._____, LOCATED IN THE NW1/4 OF THE NW1/4 SECTION 12, T6N, R8E, CITY OF MADISON, DANE COUNTY, WISCONSIN



1 240 GOLDEN COPPER LANE-PRIVATE STREET LOT 1 CERTIFIED SURVEY MAP NO. 14204 1 1 N38°32′10″W 1 241 34.18 N51°27′50″E 38.53′ S38°32′10″E 24.81 S64°17′34″E 43.21 S55°27'42|"W 2 6.06 242 - C2 66 ′ N89°51'07"E NOO° 32' 44"E 128.62' MADER DRIVE PRIVATE STREET 243 N89°35′41″W 275.98′ — S51°27′50″W 29.40′ N89°35′41″W N89°51'07"E 37.50 99.61 - C.3 N68°09′53″E ∠_{N78°35′41″W} S02°32′45″E MADER DRIVE-PRIVATE STREET 137.63 64.22 78.61 S89°51′07″W 427.58 LOT 2 CERTIFIED SURVEY MAP NO. 13302 S68°09′53″W 120.00′ 251 250 66' PRIVATE STORMWATER MANAGEMENT EAST PASS ADDITION
TO COUNTRY GROVE N21°50'07"W 60.00' PRIVATE STORMWATER -MANAGEMENT EASEMENT DOC.NOS. 4881506, 4883711 5219396, 5219490 AND 5219549 EASEMENT DOC.NOS. 4881506, 4883711 5219396, PRIVATE STORMWATER MANAGEMENT EASEMENT DETAIL 5219490 AND 5219549

D'ONOFRIO KOTTKE AND ASSOCIATES, INC.

7530 Westward Way, Madison, WI 53717 Phone: 608.833.7530 • Rux: 608.833.1089 YOUR NATURAL RESOURCE FOR LAND DEVELOPMENT GRID NORTH
WISCONSIN COUNTY COORDINATE SYSTEM
DANE ZONE THE NORTH LINE OF THE
NW1/4
SEC. 12, T6N, R8E
BEARS N89°51'07"E
200

Scale 1" = 200'
SHEET 3 OF 7

DATE: November 22, 2022

F.N.: 22-07-105

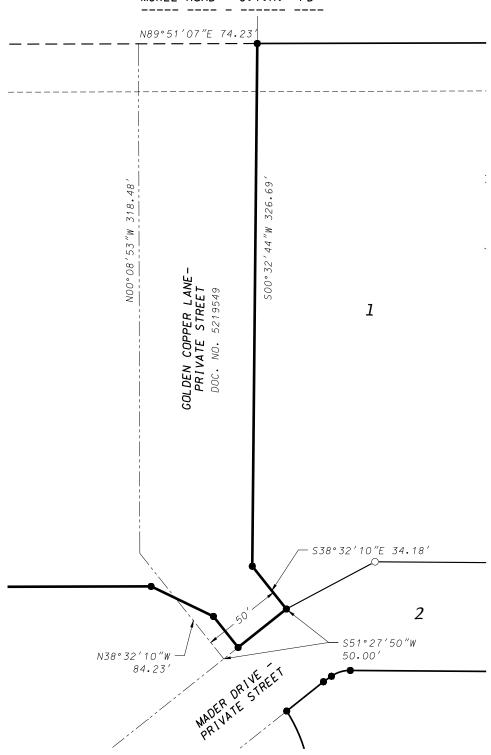
C.S.M. NO. _____

DOC. NO. _____

VOL. SHEET_____

LOT 2, CERTIFIED SURVEY MAP NO. 14204, AND A PORTION OF MCKEE ROAD, VACATED BY THE CITY OF MADISON, RES-____, DOC. NO.____, LOCATED IN THE NW1/4 OF THE NW1/4 SECTION 12, T6N, R8E, CITY OF MADISON, DANE COUNTY, WISCONSIN

MCKEE ROAD - C.T.H. "PD"





PRIVATE STREET DETAIL

GRID NORTH
WISCONSIN COUNTY
COORDINATE SYSTEM
DANE ZONE THE NORTH
LINE OF THE NW1/4
SEC. 12, T6N, R8E
BEARS N89°51'07"E

Scale 1" = 60'

SHEET 4 OF 7

D'ONOFRIO KOTTKE AND ASSOCIATES, INC.

7530 Westward Way, Madison, WI 53717 Phone: 608.833.7530 • Fax: 608.833.1089

YOUR NATURAL RESOURCE FOR LAND DEVELOPMENT

LOT 2. CERTIFIED SURVEY MAP NO. 14204, AND A PORTION OF MCKEE ROAD, VACATED BY THE CITY OF ___, DOC. NO._ LOCATED IN THE NW1/4 OF THE NW1/4 MADISON, RES-_ SECTION 12, T6N, R8E, CITY OF MADISON, DANE COUNTY, WISCONSIN

SURVEYORS CERTIFICATE			
	CHIDILENODO	OCOTIC	ICATE

I. Brett T. Stoffregan, Professional Land Surveyor S-2742, do hereby certify that this Certified Survey Map is in fu compliance with Chapter 236.34 of the Wisconsin Statutes and the Subdivision Regulations of the City of Madison, Dane County, Wisconsin, and under the direction of the Owners listed below, I have surveyed, divided and mapped the land described herein and that the map is a correctly dimensioned representation of the exterior boundaries and division of the land surveyed. Said land is described as follows: Certified Survey Map is in full

Lot 2, Certified Survey Map No. 14204, recorded in Volume 96 of Certified Survey Maps on pages 149–155 as Document Number 5221948 in the Dane County Register of Deeds Office and a portion of McKee Road vacated by the City of Madison, RES-_____, Document Number _____, located in the NW1/4 of the NW1/4 of Section 12, T6N, R8E, City of Madison, Dane County, Wisconsin to-wit:

Commencing at the Northwest corner of said Section 12; thence N89°51′07″E, 758.51 feet along the North line of said NW1/4; thence S00°32′44″W, 60.00 feet to the point of the beginning being on the South right-of-way line of McKee Road - County thence S00°32′44″W. 60.00 feet to the point of the beginning being on the South right-of-way line of McKee Road - County Highway "PD": thence N89°51′07″E. 489.72 feet along said South right-of-way line to a point of curve; thence Southeasterly along a curve to the right which has a radius of 25.00 feet and a chord which bears S44°46′38″E. 35.58 feet to a point on the West right-of-way line of Maple Grove Drive; thence S00°35′37″W. 386.01 feet along said West right-of-way line to the Northwest corner of Lot 2. Certified Survey Map No. 13302; thence N89°35′41″W. 99.61 feet along the North line of said Lot 2; thence N78°35′41″W. 78.61 feet along said North line; thence N89°35′41″W. 275.98 feet along the North line to a point of curve; thence Southwesterly along said North line along a curve to the right which has a radius of 20.50 feet and a chord which bears S72°56′00″W. 12.31 feet; thence S52°27′42″W. 6.06 feet along said North line; thence S51°27′50″W. 29.40 feet along said North line to a point of curve at the Northwest corner of said Lot 2; thence Southerly along the West line of said Lot 2 along a curve to the right which has a radius of 98.50 feet and a chord which bears S17°31′38″E. 50.93 feet; thence S02°32′45″E. 64.22 feet along the West line of said Lot 2 to a point on the North line of Lot 250. East Pass Addition to Country Grove; thence S89°51′07″W. 427.58 feet along the North line of Lots 250 and 251. East Pass Addition to Country Grove; thence S89°51′07″W. 427.58 feet along the North line of Lots 250 and 251. East Pass Addition to Country Grove; thence S89°51′07″W. 427.58 feet along the North line of Lots 250 and 251. East Pass Addition to Country Grove; thence S89°51′07″W. 427.58 feet along the North line of Lots 250 and 251. East Pass Addition to Country Grove; thence S89°51′07″W. 427.58 feet along the North line of Said Lot 243. East Pass Addition to Country Grove; thence N89°51′07″E. 37.50 feet along the Southerly line of Said Lot 1: thence N00°32′44″E. 128.62 feet along said Southerly line; the along the Southerly line of said Lot 1; thence NO0°32′44″E. 128.62 feet along said Southerly line; thence N89°51′07″E. 291.89 feet along said Southerly line; thence S64°17′34″E. 43.21 feet along said Southerly line; thence S38°32′10″E. 24.81 feet along said Southerly line; thence N51°27′50″E. 38.53 feet along said Southerly line to the Southeast corner of said Lot 1; thence N38°32′10″W, 34.18 feet along the East line of said Lot 1; thence N00°32′44″E, 326.69 feet along said East line to the point of beginning.
Containing 285.886 square feet (6.563 acres).

Dated	this	day	of		2023.
Duieu	11113_	00y	-	 •	2020.

Brett T. Stoffregan, Professional Land Surveyor, S-2742

D'ONOFRIO KOTTKE AND ASSOCIATES, INC. 7530 Westward Way, Madison, WI 53717

Phone: 608,833,7530 • Fax: 608,833,1089 YOUR NATURAL RESOURCE FOR LAND DEVELOPMENT

DATE:	November 22, 2022
F.N.:	22-07-105
C.S.M.	NO
DOC. N	/O•
5 OF 7 VOL.	SHEET

LOT 2. CERTIFIED SURVEY MAP NO. 14204, AND A PORTION OF MCKEE ROAD, VACATED BY THE CITY OF ___, DOC. NO._ ____, LOCATED IN THE NW1/4 OF THE NW1/4 MADISON, RES-___ SECTION 12, T6N, R8E, CITY OF MADISON, DANE COUNTY, WISCONSIN

NOTES

- Ingress-Egress Easement over Lot 1, CSM 13302 for the benefit of Lot 2, CSM 13302 and Lots 250 & 251, East Pass Addition to Country Grove subject to Easement Agreement recorded as Document No. 2792220 amended by Document No. 5156035.
- 2. This Certified Survey is subject to the following recorded instruments:

 - amended by Doc. No. 5156035.

 - a. Declaration of Reciprocal Stormwater Easements recorded as Document No. 4881506.
 b. Access Easement Agreement recorded as Document No. 4881507; amended by Doc. No.
 c. Stormwater Drainage Easement recorded as Document No. 4881508
 d. The Terms and Conditions contained in the Planned Unit Development
 13-32 General Development Plan, Cross Country Neighborhood Southwest Corner of County Highway PD and Maple Grove Drive recorded on May 21, 1997 as Document No. 2855373.

 - of County Highway PD and Maple Grove Drive recorded on May 21, 1997 as
 Document No. 2855373.

 e. Planned Development Specific Implementation Plan recorded as Doc. No. 4768114.

 f. Planned Development General Development Plan recorded as Doc. No. 4845727.

 g. Note set forth on the recorded plat of East Pass Addition to Country Grove,
 stating: vehicular and pedestrian access shall be provided between Lots 244, 245,
 246 and 247 of this plat so that direct access to all driveways and walkways serving
 any of these lots is available for use by vehicular and pedestrian traffic generated
 in any of the other lots.

 h. Note set forth on the recorded plat of East Pass Addition to Country Grove,
 stating: Lot 247 allowed one driveway access point to Maple Grove Drive. One access
 point along McKee Road between Lot 240 and Maple Grove Drive shall be granted at such
 time as there is a physical median provided on McKee Road which restricts turns at
 this access point to only right turns in and right turns out. The location of this
 access point shall be roughly 700 feet plus or minus from Maple Grove Drive and
 ultimately determined by the City Traffic Engineer.

 i. Declaration of Reciprocal Easements recorded as Document No. 4890745; amended by Doc. No. 5156035.

 j. Declaration of Conditions, Covenants and Restrictions for Maintenance of Stormwater
 Management Measured recorded as Document No. 4919917.

 k. Declaration of Conditions and Covenants recorded as Document No. 5094548.

 l. Declaration of Reciprocal Stormwater Easements recorded as Document No. 5219396, corrected
 by Affidavit of Correction recorded as Document No. 5219490.

 m. Declaration of Easements recorded as Document No. 5219549.

 - m. Declaration of Easements recorded as Document No.
- Lots/buildings within this subdivision/development are subject to impact fees that are due and payable at the time building permit(s) are issued.
- All lots within this Certified Survey Map are subject to public easements for drainage purposes which shall be a minimum of 6 feet in width measured from the property line to the interior of each lot except that the easements shall be 12 feet in width on the perimeter of the plat. EXCEPT where shown otherwise on the face of the plat. For purposes of two (2) or more lots combined for a single development site, or where two (2) or more lots have a shared driveway agreement, the public easement for drainage purposes shall be a minimum of 6 feet in width and shall be measured only from the exterior property lines of the combined lots that create a single development site, or have a shared driveway agreement, except that the easement shall be twelve (12) in width along the perimeter of the plat. Easements shall not be required on property lines shared with greenways or public streets. No buildings, driveways, or retaining walls shall be placed in any easement for drainage purposes. Fences may be placed in the easement only if they do not impede the anticipated flow of water. flow of water

The intra-block drainage easements shall be graded with the construction of each principle structure in accordance with the approved storm water drainage plan on file with the City Engineer and the Zoning Administrator, as amended in accordance with the Madison General Ordinances.

NOTE: In the event of a City of Madison Plan Commission and/or Common Council approved re-division of a previously subdivided property, the underlying public easements for drainage purposes are released and replaced by those required and created by the current approved subdivision.

DATE: _	November 22, 2022
F.N.: _	22-07-105
C.S.M.	NO
DOC. NO) .
VOL	SHEET

LOT 2, CERTIFIED SURVEY MAP NO. 14204, LOCATED IN THE NW1/4 OF THE NW1/4 SECTION 12, T6N, R8E, CITY OF MADISON, DANE COUNTY, WISCONSIN

<u>OWNERS CERTIFICATE</u>	
described on this Certified Survey Map to be su	company, as owner, hereby certify that we caused the land urveyed, divided, mapped and dedicated as represented on at this Certified Survey Map is required by S.236.34 to be
Witness the hand and seal of said owner(s) this	3day of, 2023.
Mad Grove, LLC	
John K. Livesey, Authorized Member	
STATE OF WISCONSIN) COUNTY OF DANE) S.S.	
	, 2023, the above named Limited Liability (s) who executed the foregoing instrument and acknowledged
My Commission ExpiresNot	ary Public Dana County Wisconsin
NOT	ary rubire, bane county, wisconstit
MADISON PLAN COMMISSION CERTIFICATE	
Approved for recording per the Secretary of the	e City of Madison Plan Commission.
Ву:	Date:
Matt Wachter, Secretary of Plan Commission	
MADISON COMMON COUNCIL CERTIFICATE	d to the City of Madison on book one of his Facetone
Number, File I.D. Number , 2023, and that said Enac	d in the City of Madison, was hereby approved by Enactment , adopted thisday of ctment further provided for the acceptance of those lands d Survey Map to the City of Madison for public use,
Dated thisday of	
Maribeth Witzel-Behl, City Clerk, City of Madis	son. Dane County, Wisconsin
mar toern with zer being entry entry entry en maare	Jane County i Industrian
REGISTER OF DEEDS CERTIFICATE	
	, 2023, ato'clockM, and recorded in
Volumeof Certified Survey Maps or	n Pagesas Document Number
Kristi Chlebowski, Dane County Register of Deed	ds
	Newsonha - 22 2222
D'ONOFRIO KOTTKE AND ASSOCIATES, INC.	DATE: <u>November 22, 2022</u> F.N.: <u>22-07-105</u>
7530 Westward Way, Madison, WI 53717 Phone: 608.833.7530 • Fax: 608.833.1089	C.S.M. NO.
YOUR NATURAL RESOURCE FOR LAND DEVELOPMENT	DOC. NO

SHEET 7 OF 7 VOL.____SHEET___

YOUR NATURAL RESOURCE FOR LAND DEVELOPMENT