









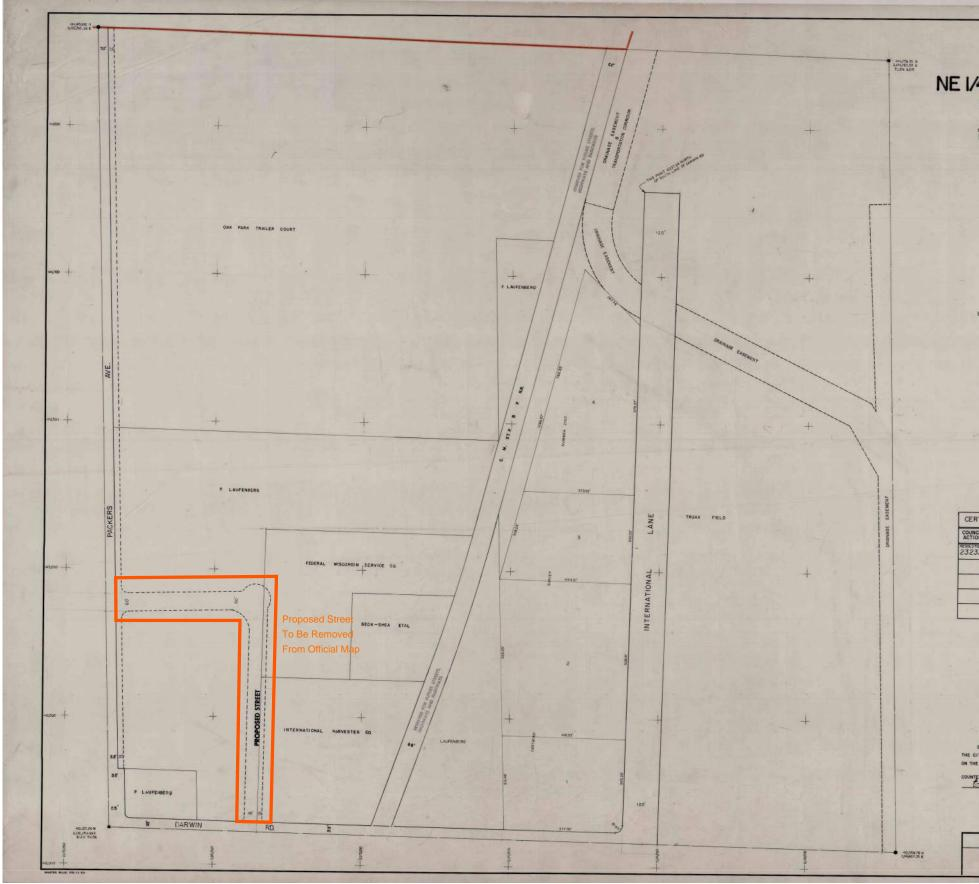








AERIAL IMAGES T-3 2022-10-24 V1.8



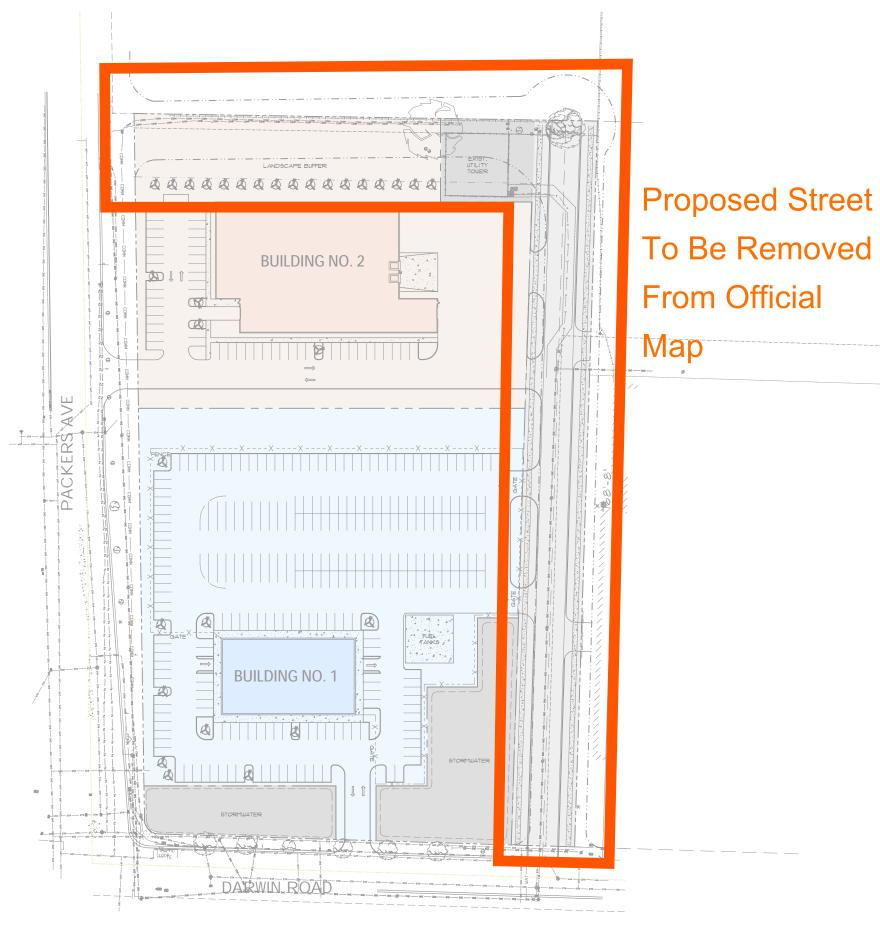




D/	ANE CO	FICIAL MAP OF C. 30 T UNTY, WISCO ALE I' - 100'	8N	0	
3					
	O DENOTES DENOTES DENOTES DENOTES DENOTES	ENGOSED BRONZE CAP NAVEMENT. SECTION LINE 5 /4 SECTION LINE EXISTING STREET AND F PROPOSED STREET LINE COMPANY LINES OF OTHER NUME PROPISITY	SET IN ROPERTY	CONCRETE	
					2.13
Section 20		OF AMENDMENT	TO	OFFICIAL MAP	
NCIL TON	ADOPTED	SIGNED- MAYOR	- Ala	COUNTERSIGNED - CITY CLERK	1 and 1
32	3-28-72	(ullime) By	1/12	Ellen P. Hay	- Mar
			-		
		1 2 2 1			
GITY (F MADISON B	ne official map for a to obligance no. <u>20</u>	PART OF		
CI CI	INED:	AND MAYOR	<u>e</u>		
	INED:	OF MADISON		DRAWN BY(F)MC. BU 3	+ HE
P	CITY LANNING	MAYOR		DRAWN BY: F.W.Z. 200 St DATE: 00-1-105 REVISED:	e na
P	CITY LANNING	OF MADISON DEPARTMENT		DATE: 10-1-15	2 HE

	SITE PLAN	A-1
١	2022-10-24	V1.8
	SCALE 0 25' 50	100'
		202141

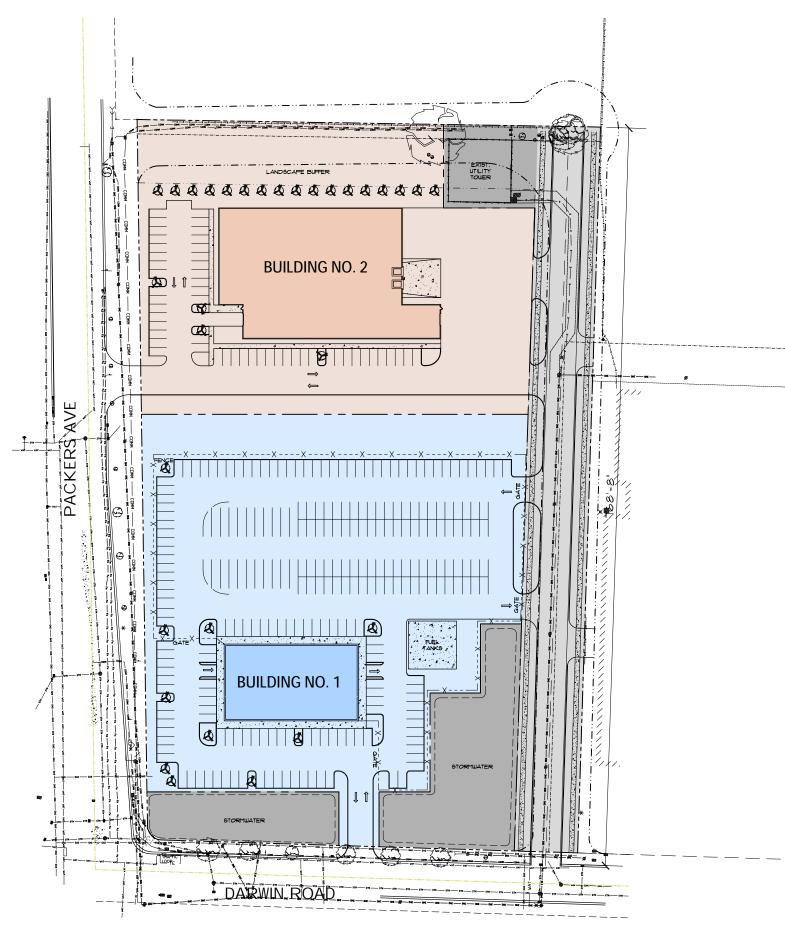
NORTH







	SITE PLAN	A-1
Z	2022-10-24	V1.8
	SCALE 0 25' 50	100
		20214







	SITE PLAN	A-1
Z	2022-10-24	V1.8
	SCALE 55' 50'	100'
J+∠		202141