SHEET NO:

1 of 6

C.S.M. NO.

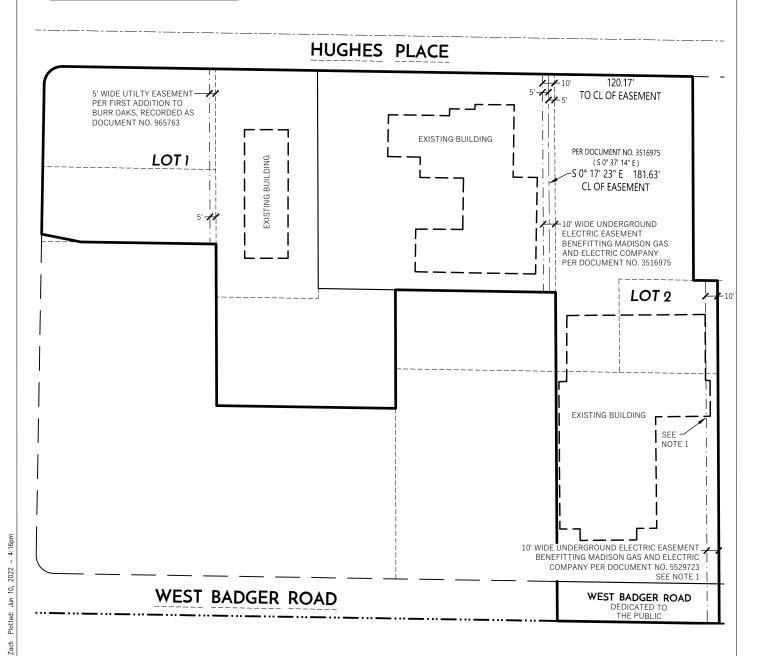
WPW

APPROVED BY:

w.wyserengineering.co

A CONSOLIDATION OF LANDS, BEING LOT 67 AND PART OF LOT 66 OF FIRST ADDITION TO BURR OAKS, RECORDED IN VOLUME 21 OF PLATS ON PAGES 38 AND 39 AS DOCUMENT NO. 965763, LANDS DESCRIBED IN A WARRANTY DEED RECORDED ON DECEMBER 28, 2021 AS DOCUMENT NO. 5800862, LANDS DESCRIBED IN A QUIT CLAIM DEED RECORDED ON SEPTEMBER 2, 1999 AS DOCUMENT NO. 3151893, AND LANDS DESCRIBED IN A WARRANTY DEED RECORDED ON DECEMBER 19, 2005 AS DOCUMENT NO. 4144038, ALL LOCATED IN THE SOUTHEAST QUARTER OF THE NORTHWEST QUARTER SECTION 35, TOWN 7 NORTH, RANGE 9 EAST, CITY OF MADISON, DANE COUNTY, WISCONSIN.

EXISTING EASEMENTS DETAIL



LEGEND

User:

CSM 2 OF

Madison\DWG\220907_CSM.dwq

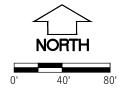
Centro Hispano,

File: W:\2022\220907_EUA -

 CSM BOUNDARY - RIGHT-OF-WAY LINE --- CENTERLINE INTERIOR CSM BOUNDARY - - EXISTING BUILDING ---- PLATTED LINE - EDGE OF CONCRETE - EDGE OF ASPHALT RECORDED INFORMATION ()

NOTES:

- PER NOTE 4 ON EXHIBIT "B" OF THE UNDERGROUND ELECTRIC EASEMENT RECORDED AS DOCUMENT NO. 5529723, THE EASEMENT MAY VARY IN WIDTH (REDUCE) WHERE EXISTING STRUCTURES AS OF 8/19/2019 RESTRICT THE 10' EASEMENT WIDTH.
- THIS PARCEL IS SUBJECT TO ALL EASEMENTS AND AGREEMENTS, BOTH RECORDED AND UNRECORDED.
- SEE SHEET 3 OF 6 FOR FURTHER DETAILS EXISTING IMPROVEMENTS, AND LINE AND CURVE TABLES.



	ZACHARY M. REYNOLDS S-3223 MOUNT HOREB WISCONSIN	CANTILL STATE OF THE STATE OF T
ESS	WISCONSIN	
1////	NAL LAND	SILL



PREPARED BY:

300 EAST FRONT STREET MOUNT HOREB, WI 53572 w.wyserengineering.com PREPARED FOR:

CENTRO HISPANO 810 W. BADGER ROA MADISON, WI 53713

SURVEYED BY: ZMR DRAWN BY:

PROJECT NO: 220907

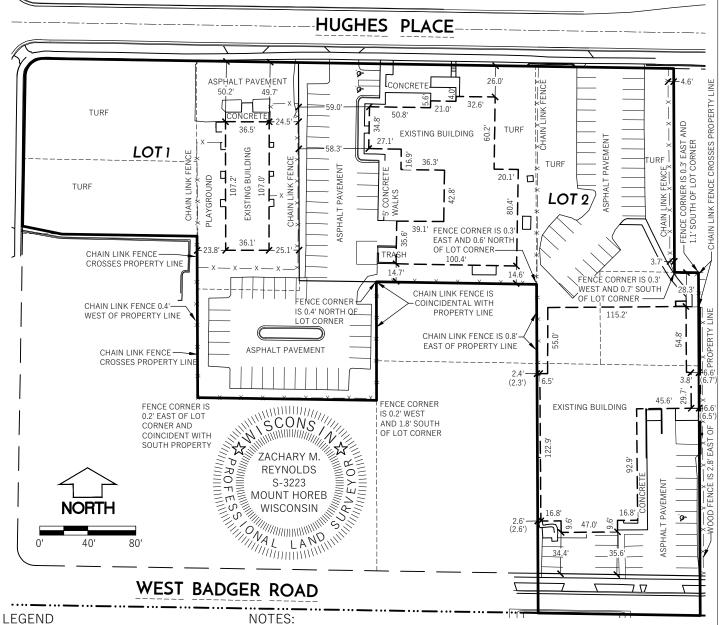
_PAGE _ VOL. _ DOC. NO. C.S.M. NO.

APPROVED BY: WPW

SHEET NO: 2 of 6

A CONSOLIDATION OF LANDS, BEING LOT 67 AND PART OF LOT 66 OF FIRST ADDITION TO BURR OAKS, RECORDED IN VOLUME 21 OF PLATS ON PAGES 38 AND 39 AS DOCUMENT NO. 965763, LANDS DESCRIBED IN A WARRANTY DEED RECORDED ON DECEMBER 28, 2021 AS DOCUMENT NO. 5800862, LANDS DESCRIBED IN A QUIT CLAIM DEED RECORDED ON SEPTEMBER 2, 1999 AS DOCUMENT NO. 3151893, AND LANDS DESCRIBED IN A WARRANTY DEED RECORDED ON DECEMBER 19, 2005 AS DOCUMENT NO. 4144038, ALL LOCATED IN THE SOUTHEAST QUARTER OF THE NORTHWEST QUARTER SECTION 35, TOWN 7 NORTH, RANGE 9 EAST, CITY OF MADISON, DANE COUNTY, WISCONSIN.

EXISTING IMPROVEMENTS DETAIL



2022 0,

п Plotted:

Zach

User:

3 OF

CSM

Layout:

Madison\DWG\220907_CSM.dwq

Centro

File: W: \2022\220907_EUA -

CSM BOUNDARY RIGHT-OF-WAY LINE

CENTERLINE

SECTION/OUARTER LINE

 EXISTING BUILDING ---- PLATTED LINE

EDGE OF CONCRETE

EDGE OF ASPHALT

RECORDED AS BUILDING TIES PER D'ONOFRIO KOTTKE AND ASSOCIATES SURVEY NO. 96-0922 FILED AT THE DANE COUNTY SURVEYOR'S OFFICE

				CURVE TABLE			
CURVE #	CURVE LENGTH	RADIUS	DELTA	CHORD BEARING	CHORD LENGTH	TANGENT IN	TANGENT OUT
C-1	23.55'	15.00'	89° 57' 27"	N 45° 56' 20" E	21.21'	N 0° 57' 37" E	S 89° 04' 57" E
()	23.54'		90° 04'	N 45° 21' 00" E	21.20'	N 0° 23' E	S 89° 41'

PER FIRST ADDITION TO BURR OAKS

LINE TABLE				
BEARING	DISTANCE			
S 0° 05' 29" E	98.84'			
S 0° 37' 14" E				
N 89° 07' 05" W	112.59'			
N 89° 01' 05" W				
N 89° 37' W				
N 78° 33' 41" W	33.42'			
N 78° 45' 30" W	33.54'			
N 0° 57' 37" E	124.93'			
N 0° 23' E				
S 89° 04′ 43" E	20.00'			
S 89° 28' 09" E				
S 89° 05′ 59" E	62.14'			
S 89° 29' 27" E	62.29'			
	S 0° 05' 29" E S 0° 37' 14" E N 89° 07' 05" W N 89° 01' 05" W N 78° 33' 41" W N 78° 45' 30" W N 0° 57' 37" E N 0° 23' E S 89° 04' 43" E S 89° 28' 09" E S 89° 05' 59" E			

- PER WARRANTY DEED DOCUMENT NO. 4144038
- PFR CSM 13016
- PER FIRST ADDITION TO BURR OAKS PER QUIT CLAIM DEED DOCUMENT 4787355

PREPARED BY: 300 EAST FRONT STREET MOUNT HOREB, WI 53572

PREPARED FOR: CENTRO HISPANO 810 W. BADGER ROA MADISON, WI 53713

SURVEYED BY: ZMR DRAWN BY: APPROVED BY: WPW

PROJECT NO: 220907 SHEET NO: 3 of 6

_PAGE _ VOL. _ DOC. NO. C.S.M. NO.

w.wyserengineering.com

THIS PARCEL IS SUBJECT TO ALL EASEMENTS AND

SEE SHEET 4 OF 5 FOR LINE AND CURVE TABLES.

AGREEMENTS, BOTH RECORDED AND UNRECORDED.

		CLIBY		D A I A
7 601	161617	SURVI	- V BAA	DAIL
CERI	IFIFIJ	JURVI	- 1 IVIA	IP INC.

A CONSOLIDATION OF LANDS, BEING LOT 67 AND PART OF LOT 66 OF FIRST ADDITION TO BURR OAKS, RECORDED IN VOLUME 21 OF PLATS ON PAGES 38 AND 39 AS DOCUMENT NO. 965763, LANDS DESCRIBED IN A WARRANTY DEED RECORDED ON DECEMBER 28, 2021 AS DOCUMENT NO. 5800862, LANDS DESCRIBED IN A QUIT CLAIM DEED RECORDED ON SEPTEMBER 2, 1999 AS DOCUMENT NO. 3151893, AND LANDS DESCRIBED IN A WARRANTY DEED RECORDED ON DECEMBER 19, 2005 AS DOCUMENT NO. 4144038, ALL LOCATED IN THE SOUTHEAST QUARTER OF THE NORTHWEST QUARTER SECTION 35, TOWN 7 NORTH, RANGE 9 EAST, CITY OF MADISON, DANE COUNTY, WISCONSIN.

LEGAL DESCRIPTION

A CONSOLIDATION OF LANDS, BEING LOT 67 AND PART OF LOT 66 OF FIRST ADDITION TO BURR OAKS, RECORDED IN VOLUME 21 OF PLATS ON PAGES 38 AND 39 AS DOCUMENT NO. 965763, LANDS DESCRIBED IN A WARRANTY DEED RECORDED ON DECEMBER 28, 2021 AS DOCUMENT NO. 5800862, LANDS DESCRIBED IN A QUIT CLAIM DEED RECORDED ON SEPTEMBER 2, 1999 AS DOCUMENT NO. 3151893, AND LANDS DESCRIBED IN A WARRANTY DEED RECORDED ON DECEMBER 19, 2005 AS DOCUMENT NO. 4144038, ALL LOCATED IN THE SOUTHEAST QUARTER OF THE NORTHWEST QUARTER SECTION 35, TOWN 7 NORTH, RANGE 9 EAST, CITY OF MADISON, DANE COUNTY, WISCONSIN. DESCRIBED MORE PARTICULARLY AS FOLLOWS:

COMMENCING AT THE WEST QUARTER CORNER OF AFORESAID SECTION 35, THENCE ALONG THE SOUTH LINE OF THE NORTHWEST QUARTER OF SAID SECTION 35, ALSO BEING THE CENTERLINE OF WEST BADGER ROAD, SOUTH 89 DEGREES 05 MINUTES 59 SECONDS EAST, 2240.97 FEET TO THE SOUTHWEST CORNER OF LANDS DESCRIBED AS PARCEL A IN A WARRANTY DEED RECORDED ON DECEMBER 19, 2005 AS DOCUMENT NO. 4144038 AND THE POINT OF BEGINNING:

THENCE ALONG THE WEST LINE OF SAID LANDS DESCRIBED IN DOCUMENT NO. 4144038, NORTH 00 DEGREES 17 MINUTES 23 SECONDS WEST, 273.88 FEET TO A CORNER OF LANDS DESCRIBED IN A QUIT CLAIM DEED RECORDED ON SEPTEMBER 2, 1999 AS DOCUMENT NO. 3151893; THENCE ALONG SAID LANDS DESCRIBED IN DOCUMENT NO. 3151893, NORTH 89 DEGREES 05 MINUTES 59 SECONDS WEST, 133.43; THENCE CONTINUING ALONG SAID LANDS DESCRIBED IN DOCUMENT NO. 3151893, SOUTH 00 DEGREES 05 MINUTES 29 SECONDS EAST, 98.84 FEET TO A CORNER OF LOT 1 OF CERTIFIED SURVEY MAP NO. 13016 RECORDED IN VOLUME 89 OF CERTIFIED SURVEY MAPS ON PAGES 127-132 AS DOCUMENT NO. 4714890 (CSM 13016); THENCE ALONG SAID LOT 1 OF CSM 13016, AND CONTINUING ALONG SAID LANDS DESCRIBED IN DOCUMENT NO. 3151893, NORTH 89 DEGREES 05 MINUTES 59 SECONDS WEST, 149.13 FEET; THENCE CONTINUING ALONG SAID LOT 1 OF CSM 13016, AND SAID LANDS DESCRIBED IN DOCUMENT NO. 3151893, NORTH 00 DEGREES 13 MINUTES 09 SECONDS WEST. 134.58 FEET TO THE SOUTHEAST CORNER OF LOT 66 OF FIRST ADDITION TO BURR OAKS, RECORDED IN VOLUME 21 OF PLATS ON PAGES 38-39 AS DOCUMENT 965763; THENCE ALONG THE SOUTH LINE OF SAID LOT 66 AND CONTINUING ALONG SAID LOT 1 OF CSM 13016, NORTH 89 DEGREES 07 MINUTES 05 SECONDS WEST, 112.59 FEET TO THE EASTERNMOST POINT OF LANDS DESCRIBED AS A PART SAID LOT 66 IN A QUIT CLAIM DEED RECORDED ON AUGUST 29, 2011 AS DOCUMENT NO. 4787355; THENCE ALONG SAID LANDS DESCRIBED IN DOCUMENT NO. 4787355, NORTH 78 DEGREES 33 MINUTES 41 SECONDS WEST, 33.42 FEET TO A POINT ON THE EAST RIGHT-OF-WAY OF CYPRESS WAY; THENCE ALONG SAID EAST RIGHT-OF-WAY OF CYPRESS WAY, NORTH 00 DEGREES 57 MINUTES 37 SECONDS EAST, 124.93 FEET TO THE START OF A TANGENT CURVE; THENCE CONTINUING ALONG SAID EAST RIGHT-OF-WAY OF CYPRESS WAY, 23.55 FEET ALONG THE ARC OF A CURVE TO THE RIGHT, HAVING A RADIUS OF 15.00 FEET, THE CHORD BEARS NORTH 45 DEGREES 56 MINUTES 20 SECONDS EAST, 21.21 FEET TO A POINT ON THE SOUTH RIGHT-OF-WAY OF HUGHES PLACE; THENCE ALONG SAID RIGHT-OF-WAY OF HUGHES PLACE, SOUTH 89 DEGREES 04 MINUTES 57 SECONDS EAST, 525.19 FEET TO THE NORTHEAST CORNER OF LANDS DESCRIBED AS PARCEL C IN A WARRANT DEED RECORDED ON DECEMBER 19, 2005 AS DOCUMENT NO. 4144038; THENCE ALONG SAID LANDS DESCRIBED IN DOCUMENT NO. 4144038, SOUTH 00 DEGREES 13 MINUTES 53 SECONDS EAST, 169.81 FEET TO A POINT ON THE NORTH LINE OF LANDS DESCRIBED AS PARCEL B IN A WARRANTY DEED RECORDED ON DECEMBER 19, 2005 AS DOCUMENT NO. 4144038; THENCE CONTINUING ALONG SAID LANDS DESCRIBED IN DOCUMENT NO. 4144038, SOUTH 89 DEGREES 04 MINUTES 43 SECONDS EAST, 20.00 FEET TO THE NORTHEAST CORNER OF SAID LANDS DESCRIBED AS PARCEL B; THENCE CONTINUING ALONG SAID LANDS DESCRIBED IN DOCUMENT NO. 4144038, SOUTH 00 DEGREES 17 MINUTES 23 SECONDS EAST, 285.65 FEET TO A POINT ON THE CENTERLINE OF WEST BADGER ROAD, ALSO BEING THE SOUTH LINE OF THE NORTHWEST QUARTER OF AFORESAID SECTION 35; THENCE ALONG THE CENTERLINE OF WEST BADGER ROAD AND SAID SOUTH LINE OF THE NORTHWEST QUARTER OF SECTION 35, NORTH 89 DEGREES 05 MINUTES 59 SECONDS WEST, 135.00 FEET BACK TO THE POINT OF BEGINNING.

SAID PARCEL CONTAINS 145,397 SQUARE FEET OR 3.34 ACRES.

SURVEYOR'S CERTIFICATE

I, ZACHARY M. REYNOLDS, WISCONSIN PROFESSIONAL LAND SURVEYOR S-3223, DO HEREBY CERTIFY THAT BY DIRECTION OF NEWCOMB CONSTRUCTION COMPANY, INC., I HAVE SURVEYED, DIVIDED, AND MAPPED THE LANDS DESCRIBED HEREON AND THAT THE MAP IS A CORRECT REPRESENTATION IN ACCORDANCE WITH THE INFORMATION PROVIDED. I FURTHER CERTIFY THAT THIS CERTIFIED SURVEY MAP IS IN FULL COMPLIANCE WITH CHAPTER 236.34 OF THE WISCONSIN STATUTES AND THE SUBDIVISION REGULATIONS OF THE CITY OF MADISON AND DANE COUNTY, WISCONSIN.

ZACHARY M. REYNOLDS, S-3223	
WISCONSIN PROFESSIONAL LAND SURVEYOR	

DATE





PREPARED BY:

300 EAST FRONT STREET MOUNT HOREB, WI 53572 www.wyserengineering.com PREPARED FOR: CENTRO HISPANO 810 W. BADGER ROAI MADISON, WI 53713

DRAWN BY: ZMR
APPROVED BY: WPW

PROJECT NO: 220907 SHEET NO: 4 of 6 VOL. ______PAGE ______

DOC. NO. _____

C.S.M. NO. ____

SURVEYED BY: MAL

APPROVED BY: WPW

DRAWN BY:

ZMR

_PAGE _

VOL. _

DOC. NO.

C.S.M. NO.

PROJECT NO:

SHEET NO:

220907

5 of 6

CERTIFIED SURVEY MAP NO.

File: W:\2022\220907_EUA - Centro Hispano, Madison\DWC\220907_CSM.dwg Loyout: CSM 5 OF 6 User: Zach Plotted: Jun 10, 2022 - 3:46pm

PREPARED BY:

300 EAST FRONT STREET MOUNT HOREB, WI 53572

www.wyserengineering.com

PREPARED FOR:

CENTRO HISPANO

810 W. BADGER ROA MADISON, WI 53713

PROJECT NO:

SHEET NO:

ZMR

DRAWN BY:

APPROVED BY: WPW

220907

6 of 6

M AS

KRISTI CHLEBOWSKI, REGISTER OF DEEDS

CERTIFIED SURVEY MAP NO.

A CONSOLIDATION OF LANDS, BEING LOT 67 AND PART OF LOT 66 OF FIRST ADDITION TO BURR OAKS, RECORDED IN VOLUME 21 OF PLATS ON PAGES 38 AND 39 AS DOCUMENT NO. 965763, LANDS DESCRIBED IN A WARRANTY DEED RECORDED ON DECEMBER 28, 2021 AS DOCUMENT $NO.\ 5800862,\ LANDS\ DESCRIBED\ IN\ A\ QUIT\ CLAIM\ DEED\ RECORDED\ ON\ SEPTEMBER\ 2,\ 1999\ AS\ DOCUMENT\ NO.\ 3151893,\ AND\ LANDS\ DESCRIBED\ IN\ A\ QUIT\ CLAIM\ DEED\ RECORDED\ ON\ SEPTEMBER\ 2,\ 1999\ AS\ DOCUMENT\ NO.\ 3151893,\ AND\ LANDS\ DESCRIBED\ IN\ A\ QUIT\ CLAIM\ DEED\ RECORDED\ ON\ SEPTEMBER\ 2,\ 1999\ AS\ DOCUMENT\ NO.\ 3151893,\ AND\ LANDS\ DESCRIBED\ IN\ A\ QUIT\ CLAIM\ DEED\ RECORDED\ ON\ SEPTEMBER\ 2,\ 1999\ AS\ DOCUMENT\ NO.\ 3151893,\ AND\ LANDS\ DESCRIBED\ IN\ A\ QUIT\ CLAIM\ DEED\ RECORDED\ ON\ SEPTEMBER\ 2,\ 1999\ AS\ DOCUMENT\ NO.\ 3151893,\ AND\ LANDS\ DESCRIBED\ IN\ A\ QUIT\ CLAIM\ DEED\ RECORDED\ ON\ SEPTEMBER\ 2,\ 1999\ AS\ DOCUMENT\ NO.\ 3151893,\ AND\ LANDS\ DESCRIBED\ IN\ A\ QUIT\ CLAIM\ DEED\ RECORDED\ ON\ SEPTEMBER\ 2,\ 1999\ AS\ DOCUMENT\ NO.\ 3151893,\ AND\ LANDS\ DESCRIBED\ DEED\ DE$ DESCRIBED IN A WARRANTY DEED RECORDED ON DECEMBER 19, 2005 AS DOCUMENT NO. 4144038, ALL LOCATED IN THE SOUTHEAST

2022 0, 'n Plotted: Zach User: CSM 6 OF Layout: Madison\DWG\220907_CSM.dwq Hispano, Centro 220907 EUA -

CENTRO HISPANO 810 W. BADGER ROA MADISON, WI 53713

300 EAST FRONT STREET MOUNT HOREB, WI 53572

www.wyserengineering.com