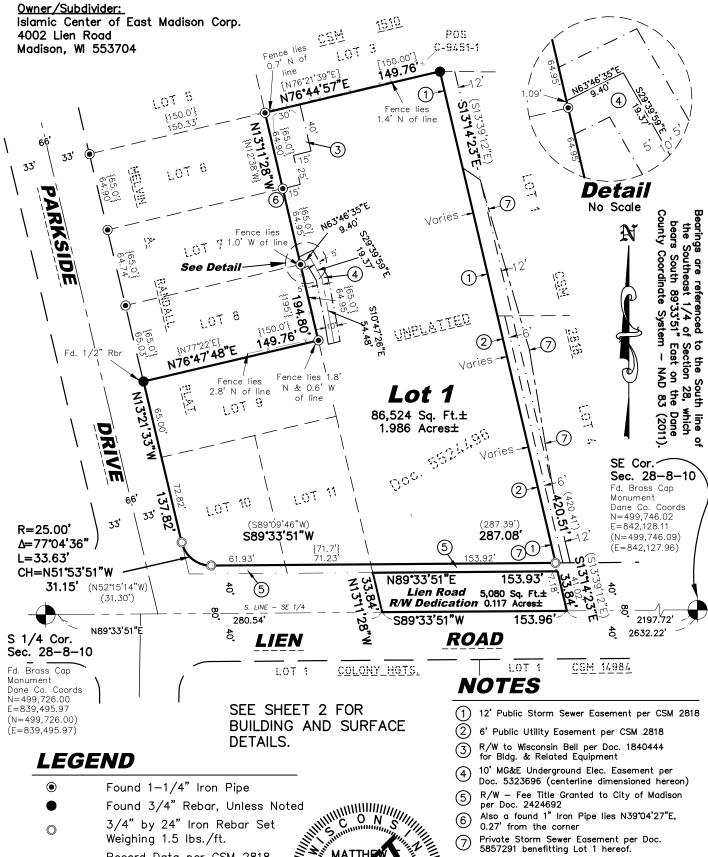


DANE COUNTY **CERTIFIED SURVEY MAP #**

Lot 9 and a part of Lots 10 and 11 of the Melvin A. Randall Plat and a part of the SW 1/4 of the SE 1/4, all of Section 28, T8N., R10E., City of Madison, Dane County, Wisconsin.

C.S.M. No. Doc. No.

Vol. _____ Page _




- Record Data per CSM 2818 or Deeds of Record (303.63')
- Record Data per
- {303.63'} Melvin A. Randall Plat
- [303.63'] Record Data per CSM 1510

Boundary Line Existing R/W Line Platted Lot Line Section Line

> – Existing Easement Limits - Street Centerline





QUAM ENGINEERING, LLC

4604 SIGGLEKOW ROAD - SUITE A McFARLAND, WI 53558 608-838-7750 www.quamengineering.com Project # IC-06-19

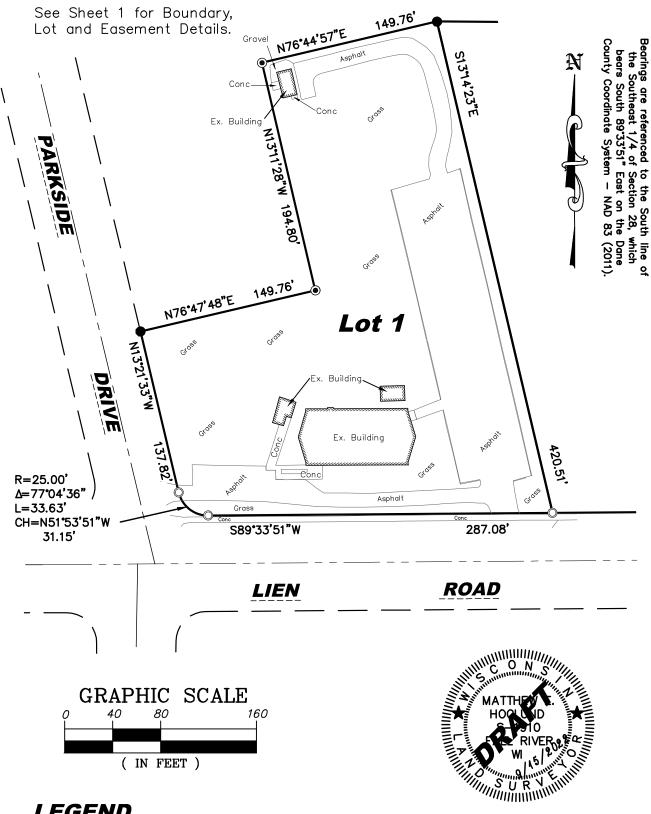
SHEET 1 OF 5



DANE COUNTY CERTIFIED SURVEY MAP

Lot 9 and a part of Lots 10 and 11 of the Melvin A. Randall Plat and a part of the SW 1/4 of the SE 1/4, all of Section 28, T8N., R10E., City of Madison, Dane County, Wisconsin.

BUILDING & SURFACE DETAILS



LEGEND

Found 1-1/4" Iron Pipe

Found 3/4" Rebar, Unless Noted

3/4" by 24" Iron Rebar Set 0

Weighing 1.5 lbs./ft.

Boundary Line

Existing R/W Line Section Line

- Street Centerline

QUAM ENGINEERING, LLC

4002 Lien Road

Madison, WI 553704

Owner/Subdivider:
Islamic Center of East Madison Corp.

4604 SIGGLEKOW ROAD - SUITE A McFARLAND, WI 53558
608-838-7750 www.quamengineering.com
Project # IC-06-19

SHEET 2 OF 5



Drawn By: MEH Project # IC-06-19

DANE COUNTY CERTIFIED SURVEY MAP

Lot 9 and a part of Lots 10 and 11 of the Melvin A. Randall Plat and a part of the SW 1/4 of the SE 1/4, all of Section 28, T8N., R10E., City of Madison, Dane County, Wisconsin.

SURVEYOR'S CERTIFICATE:

I, Matthew E. Hoglund, Registered Land Surveyor, do hereby certify to the best of my knowledge and belief that I have surveyed, divided, and mapped the following Certified Survey, bLot 9 and a part of Lots 10 and 11 of the Melvin A. Randall Plat, recorded in Volume 13 of Plats on Page 4 as Document No. 763928 of Dane County Records and part of the Southwest one-quarter of the Southeast one-quarter of Section 28, Township 8 North, Range 10 East, City of Madison, Dane County, Wisconsin, being more particularly described as follows:

COMMENCING the South one-quarter corner of said Section 28; thence, along the South line of said Southeast one-quarter, North 89°33'51" East, 434.51 feet to its intersection with the Southeasterly prolongation of the Westerly line of Certified Survey Map No. 2818; thence, along said Southeasterly prolongation, North 13°14'23" West, 41.02 feet to the **POINT OF BEGINNING** lying on the Northerly right-of-way of Lien Road per Document No. 2424692;

thence, along said Northerly right-of-way line, South 89°35'51" West, 287.08 feet to the beginning of a tangent curve, being concave Northeasterly, having a radius of 25.00 feet and a chord which bears North 51°53'51" West, 31.15 feet;

thence Northwesterly, 33.63 feet along the arc of said curve through a central angle of 77°04'36" to the Point of Tangency thereof, lying on the Easterly right-of-way line of Parkside Drive;

thence, along said Easterly right-of-way line, North 13°21'33" West, 137.82 feet to the Northwest corner of aforesaid Lot 9;

thence, along the Northerly line of said Lot 9, North 76°47'48" East, 149.76 feet to the Northeast corner of said Lot 9;

thence, along the Easterly line of said Melvin A. Randall Plat, North 13°11'28" West, 194.80 feet to the Northeast corner of Lot 6 of said Melvin A. Randall Plat, said corner also being the Southwest corner of Lot 3 of Certified Survey Map No. 1510;

thence, along the Southerly line of said Lot 3, North 76°44'57" East, 149.76 feet to the Northwest corner of Lot 1 of aforesaid Certified Survey Map No. 2818;

thence, along aforesaid Westerly line of Certified Survey Map No. 2818, South 13°14'23" East, 420.51 feet to the **POINT OF BEGINNING**;

TOGETHER WITH that part of the Southwest one-quarter of the Southeast one-quarter of Section 28, Township 8 North, Range 10 East, City of Madison, Dane County, Wisconsin, being more particularly described as follows:

COMMENCING at the South one-quarter corner of said Section 28; thence, along the South line of said Southeast one-quarter, North 89°33'51" East, 280.54 feet to the Southeast corner of aforesaid Melvin A. Randall Plat and the **POINT OF BEGINNING**;

thence, along the Easterly line of said Plat, North 13°11'28" West, 33.84 feet to the South line of Document No. 2424692;

thence, along last said South line, North 89°33'51" East, 153.93 feet to its intersection with aforesaid Southeasterly prolongation of the Westerly line of Certified Survey Map No. 2818;

thence, along said Southeasterly prolongation, South 13°14'23" East, 33.84 feet to said South line of the Southeast one-quarter;

thence, along last said South line, South 89°33'51" West, 153.96 feet to the POINT OF BEGINNING.

Said parcel contains 91,604 square feet or 2.103 acres, more or less, and is subject to all easements and agreements, if any, of record and/or fact.

I further certify, to the best of my knowledge and belief, that this map is a correct representation of all exterior boundaries of the land surveyed and the subdivision thereof made; that I have made such survey, land division, and map by the direction of Oumar Keita of the Islamic Center of East Madison Corporation, the owner of said land; that I have fully complied with the provisions of Chapter 236.34 of the Wisconsin State Statutes and the City of Madison Subdivision Regulations in surveying, dividing, and mapping the same.

Drawn By: MEH Project # IC-06-19

DANE COUNTY CERTIFIED SURVEY MAP

Lot 9 and a part of Lots 10 and 11 of the Melvin A. Randall Plat and a part of the SW 1/4 of the SE 1/4, all of Section 28, T8N., R10E., City of Madison, Dane County, Wisconsin.

CORPORATE OWNERS CERTIFICATE:

Islamic Center of East Madison Corporation, a Wisconsin Non-Stock Corporation, duly organized and existing under and by virtue of the laws of the State of Wisconsin, as owner, does hereby certify that said company caused the land described on this Certified Survey Map to be surveyed, divided, mapped, and dedicated as represented on this map. Islamic Center of East Madison Corporation, does further certify that this map is required by s.236.10 or s.236.12 to be submitted to the following for approval or objection:

City of Madison

	, its			and	
	, its	at		,	
on this,	day of	, 20			
In the presence of	Print Name:		Title:		
	Print Name:		Title:		
STATE OF WISCO	,				
Personally came b	efore me this	day of	, 20	.,	
who executed the and	foregoing instru	ment, and to me knowr	n to be the nd acknowled	e known to be the person(s) lged that they executed the hours, by its authority.	
(Notary Seal)		Notary Pub	lic,	, Wisconsin	
My commission ex	pires	·			
REGISTER OF [DEEDS CERTI	FICATE:			
Received for recording	ng this day of	, 20	, at	o'clockM. and	
recorded in Volume	of Certified	Survey Maps on Pages			
as Document No				MATTHEW LINE HOOLUND	
Kristi Chlebowski, Da	ane County Regis	ter of Deeds		RIVER OF WILLIAM	

Drawn By: MEH Project # IC-06-19

DANE COUNTY CERTIFIED SURVEY MAP

Lot 9 and a part of Lots 10 and 11 of the Melvin A. Randall Plat and a part of the SW 1/4 of the SE 1/4, all of Section 28, T8N., R10E., City of Madison, Dane County, Wisconsin.

Approved for recording per the Plan Commission.	Secretary of the City of Madison	
By: Secretary of the Plan Commis	Date sion	
Resolved, that this Certified Suby Enactment Number day of acceptance of those lands dec	MMON COUNCIL CERTIFICAT Irvey Map located in the City of Madiso, File ID Number, 20, and said Enactment furthe icated and rights conveyed by said Cer	n was hereby approved, adopted on the r provided for the
City of Madison for public use. Dated this day of	, 20	
Maribeth Witzel-Behl, City Cle City of Madison, Dane County,		
	William Control of the Control of th	
		C.S.M. No

Vol. ____ Page ___