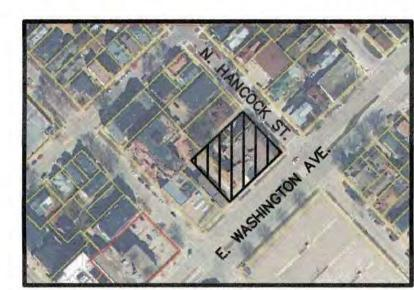
BLOCK 112 ORIGINAL PLAT OF MAD LOT 5 SAINT JOHN'S LUTHERAN CHURCH POINT 'D' WITNESS CORNER FOUND BRASS CAP I CONCRETE N=484,890.16 E=821208.69 322 EAST WASHINGTON AVENUE PARCEL 21,710 S.F. 0.498 ACRE BUILDING AREA AT EXTERIOR FOOTPRINT = 10,027 S.F. S88'49'21"E 726.11' POINT 'B' WITNESS CORNER FOUND BRASS CAP IN CONCRETE N=483,337.14 E=821,176,67 POINT 'A' SW CORNER OF SECTION 13-07-09 IN THE STATE CAPITOL BUILDING N=482,833.37 E=821,166.41 LOT 7 LOT 8 LINE TABLE BENCHMARKS LINE BEARING DISTANCE A-B N 01*10'00" E 503.87' B-D N 01*10'52" E 1,553.35' B-C N 01*10'52" E 502.34' D-E N 01*10'39" E 701.14' BENCH MARK ELEVATION 884.91 BURY BOLT ON HYDRANT, NORTHERLY CORNER OF E. WASHINGTON AVE. AND N. HANCOCK ST. 886.09 CUT CROSS NEAR NORTH CORNER BM-2 OF SITE 899.64 M.A.G. NAIL AT SOUTH CORNER OF *JSD DOES NOT GUARANTEE THAT THE BENCHMARK ELEVATIONS LISTED ON THIS MAP HAVE NOT BEEN DISTURBED SINCE THE DATE OF THIS SURVEY AND SHOULD BE VERIFIED PRIOR TO

CONSTRUCTION ACTIVITIES.

EXISTING CONDITIONS SURVEY

BEING ALL OF LOTS 5 AND 6 AND THE EASTERLY 32 FEET OF LOT 7, BLOCK 112, ORIGINAL PLAT OF THE CITY OF MADISON, CITY OF MADISON, DANE, COUNTY, WISCONSIN.



VICINITY MAP NOT TO SCALE

LEGEND

GOVERNMENT CORNER MAG NAIL FOUND 3/4" REBAR FOUND SANITARY MANHOLE WATER MANHOLE HYDRANT WATER VALVE STORM SEWER ACCESS GAS REGULATOR/METER GAS VALVE MANHOLE - UNVERIFIED TYPE LIGHT POLE POWER POLE W/GUY VAULT CABLE PEDESTAL 0 DECIDUOUS TREE ---- SECTION LINE

--- PARCEL BOUNDARY --- RIGHT-OF-WAY LINE ----- PLATTED LOT LINE ---- EASEMENT LINE CONCRETE CURB & GUTTER - SAN - SANITARY SEWER - ST - STORM SEWER - G NATURAL GAS ---- OVERHEAD LINE - E - UNDERGROUND ELECTRIC /////// BUILDING -895 INDEX CONTOUR 894 INTERMEDIATE CONTOUR BITUMINOUS PAVEMENT CONCRETE PAVEMENT PAVEMENT STRIPING

END OF FLAGGED UTILITIES

- 1. FIELD WORK PERFORMED BY MAYO CORPORATION IN 2005 AND SUPPLEMENTED BY JSD PROFESSIONAL SERVICES, INC. ON JULY 28, 2021.
- 2. BEARINGS FOR THIS SURVEY AND MAP ARE REFERENCED TO THE WISCONSIN COUNTY COORDINATE SYSTEM, DANE COUNTY. THE WEST LINE IF THE SOUTHWEST QUARTER OF SECTION 13-07-09, RECORDED AS NO110'39"E.
- 3. ELEVATIONS ARE BASED ON THE NORTH AMERICAN VERTICAL DATUM OF 1988 (NAVD88).
- 4. CONTOUR INTERVAL IS ONE FOOT.
- 5. SUBSURFACE UTILITIES AND FEATURES SHOWN ON THIS MAP HAVE BEEN APPROXIMATED BY LOCATING SURFICIAL FEATURES AND APPURTENANCES, LOCATING DIGGERS HOTLINE FIELD MARKINGS AND BY REFERENCE TO UTILITY RECORDS AND MAPS. DIGGER'S HOTLINE TICKET No.'s 20212810356 AND 20212810408, WITH A START DATE OF JULY
- 6. UTILITY COMPANIES CONTACTED THRU DIGGERS HOTLINE:

CITY OF MADISON ENGINEERING MADISON GAS AND ELECTRIC COMPANY (MG&E) (ELECTRIC AND GAS) CHARTER COMMUNICATIONS AMERICAN TRANSMISSION LEVEL 3 IS NOW CENTURYLINK TDS TELECOM-MIDDLETON AT&T DISTRIBUTION

STATE OF WISCONSIN DIVISION OF FACILITIES MANAGEMENT WISCONSIN DEPARTMENT OF ADMINISTRATION-DIVISION OF ENTERPRISE TECHNOLOGY

8. BEFORE EXCAVATION, APPROPRIATE UTILITY COMPANIES SHOULD BE CONTACTED. FOR EXACT LOCATION OF UNDERGROUND UTILITIES, CONTACT DIGGERS HOTLINE, AT 1.800.242.8511.

LEGAL DESCRIPTION

BEING ALL OF LOTS 5 AND 6 AND THE EASTERLY 32 FEET OF LOT 7, BLOCK 112, ORIGINAL PLAT OF THE CITY OF MADISON, CITY OF MADISON, DANE, COUNTY, WISCONSIN.


TAX KEY NO: 251/0709-133-2411-0

SURVEYOR'S CERTIFICATE

I, JOHN KREBS, WISCONSIN PROFESSIONAL LAND SURVEYOR NO. S-1878, HEREBY CERTIFY THAT UNDER THE DIRECTION OF ST. JOHN'S LUTHERAN CHURCH THIS EXISTING CONDITIONS SURVEY AND MAP HAS BEEN PREPARED AND COMPLIES WITH WISCONSIN ADMINISTRATIVE CODE A-E7 AND IS CORRECT TO THE BEST OF MY KNOWLEDGE AND BELIEF IN ACCORDANCE WITH THE INFORMATION PROVIDED.

JOHN KREBS, S-1878 PROFESSIONAL LAND SURVEYOR





SCALE 1" = 20'



Professional Services, Inc. Engineers . Surveyors . Planners

CREATE THE VISION TELL THE STORY

MADISON MILWAUKEE
KENOSHA APPLETON WAUSAU

MADISON REGIONAL OFFICE 161 HORIZON DRIVE, SUITE 101 VERONA, WISCONSIN 53593 P. 608.848.5060

ST. JOHN'S LUTHERAN CHURCH

CLIENT ADDRESS: 322 E. WASHINGTON AVENUE MADISON, WI 53703



Toll Free (800) 242-8511

ST. JOHN'S LUTHERAN CHURCH

PROJECT LOCATION: CITY OF MADISON DANE COUNTY, WISCONSIN

_	gn/Drawn:		JK	08/03/22
15				
14				
13	-	-		
12		-	_	
10				
9			_	
8				
7				
6	_			_
1 2 3 4 5	-			
3				
2				
_	Date:	Description:	_	
#	Date:	Description:		

TJB 08/03/22

EXISTING CONDITIONS SURVEY

JSD PROJECT NO:



Success by **Design**


332 East Washington Avenue - Existing Site



Existing Interior Image


Existing Interior Image





View from North Hancock Street








View from North Hancock Street & East Washington Avenue



View from North Butler Street & East Washington Avenue









LOCATOR MAP, **EXISTING CONTEXT & DEMO PHOTOS**

View of North Hancock Street

St. Johns Lutheran Church

PRELIMINARY NOT FOR CONSTRUCTION

332 East Washington Avenue Madison, WI

2021.09.00