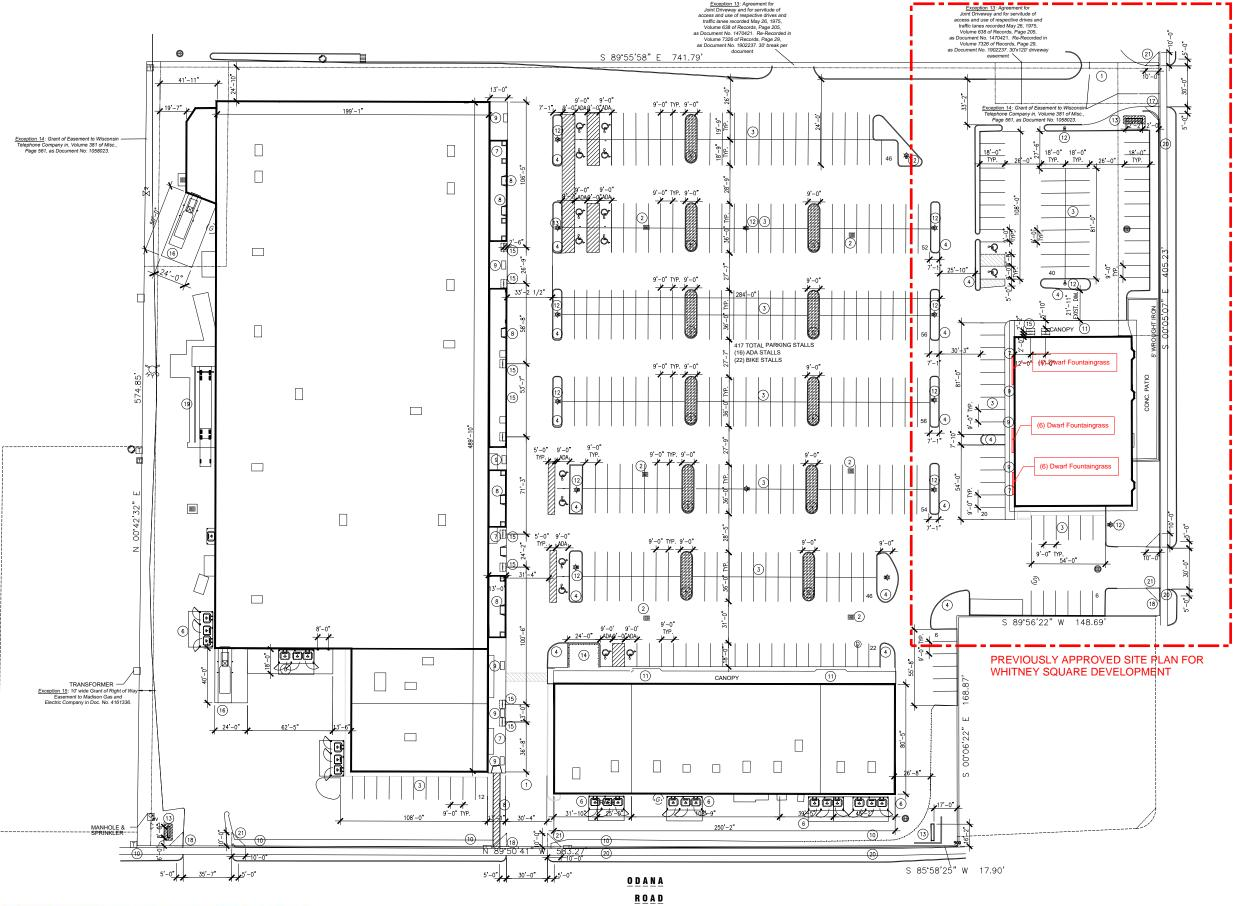








Sketch works





SITE PLAN **674 S WHITNEY WAY**



SITE PLAN GENERAL NOTES

- A. CONTRACTOR TO ENGAGE SERVICES OF SURVEYOR TO VERIFY ALL PROPERTY LIMITS AND ENSURE COMPATIBILITY WITH PROPOSED ALTERATIONS. CONTRACTOR SHALL NOTIFY ARCHITECT IMMEDIATELY UPON DISCOVERING ANY DISCREPANCIES OR CONFLICTING INFORMATION WITH PROPOSED
- B. EXISTING ADJACENT BUILDINGS TO BE PROTECTED FROM DAMAGE DURING ALL DEMOLITION AND CONSTRUCTION WORK
- C. CITY SIDEWALKS, UTILITIES AND LANDSCAPE TO REMAIN INTACT AND UNDISTURBED WHERE POSSIBLE. IF MODIFICATION IS NECESSARY, RESTORE TO EXISTING CONDITIONS AND CURRENT ACCESSIBILITY STANDARDS.
- D. VERIFY CURRENT UTILITY LOCATIONS, CONFIRM SERVICES WITH PROPOSED ALTERATIONS AND COORDINATE RELOCATION AS REQUIRED
- E. COORDINATE CONSTRUCTION STAGING AREA WITH OWNER, INCLUDING JOBSITE ACCESS, DUMPSTER PLACEMENT, AND JOB TRAILER LOCATIONS. CONTRACTOR TO MAINTAIN EGRESS EXIT PATH THROUGH JOB SITE, INCLUDING CONSTRUCTION SITE AND STAGING AREAS.
- F. THE RIGHT-OF-WAY IS THE SOLE JURISDICTION OF THE CITY OF MADISON AND IS SUBJECT TO CHANGE AT ANY TIME PER THE RECOMMENDATION/PLAN OF TRAFFIC ENGINEERING AND CITY ENGINEERING

SITE PLAN KEYED NOTES

- 1 PATCH EXISTING ASPHALT AS REQUIRED OVER EXISTING BASE
- 2 EXISTING CATCH BASIN TO REMAIN, TYP.
- 3 NEW PAINTED STRIPING WHITE
- 4 EXISTING LANDSCAPE ISLAND TO REMAIN- PROVIDE NEW CURB AND CHITTER
- (5) NEW LANDSCAPE ISLAND WITH 6" CONCRETE CURB AND GUTTER
- (6) NEW 6" CONCRETE PAD FOR TRASH ENCLOSURE, TYP. SEE DETAIL
- 7) NEW 4" CONCRETE SIDEWALK OVER EXISTING FOUNDATION
- (8) 6'-0" WIDE ADA SIDEWALK RAMP WITH DOMED DETECTION FIELD
- 9 PLANTER REFER TO LANDSCAPE PLAN
- 10 NEW 36" DECORATIVE FENCING CONSTRUCTED IN FRONT OF EXISTING SAFETY GUARDRAIL - SEE DETAIL
- (11) EXISTING SIDEWALK TO REMAIN
- $\fbox{12}$ existing light pole and base to remain/reuse. Provide New Led Fixture
- $\fbox{13}$ NEW MONUMENT SIGN AND BASE REFER TO DETAILS ON SHEET C501.
- (14) NEW STAMPED CONCRETE PATIO
- (15) NEW "INVERTED U" BIKE STALLS, 32 IN TOTAL; 96" IN LENGTH WITH
- 16) NEW CONCRETE PAD, ELEVATION TO MATCH FINISHED FLOOR
- (1) NEW STOP SIGN
- (18) EXISTING STOP SIGN
- (19) EXISTING GUARD RAIL STRAIGHTEN ALONG LOADING RAMP AND REPAINT
- (20) EXISTING MASONRY RETAINING WALL TO REMAIN

DISTURBED AREA CALCULATIONS

NEW LANDSCAPE ISLANDS: (266 SE DISTURBED AREA X 11 ISLANDS) MONUMENT SIGN #1 (LARGE SIGN LOCATED ON WHITNEY SQUARE) MONUMENT SIGN #2 (LARGE SIGN LOCATED AT WHITNEY/ODANA) = 71 SF

MONUMENT SIGN #3 (SMALL SIGN LOCATED ON ODANA)

TOTAL DISTURBED AREA (ZIG-ZAG HATCH AREAS)

TOTAL DISTURBED AREA ALLOWED *ALL OTHER WORK WILL NOT DISTURB SUB-GRADE NOR EXCEED 30,000 SF OF ASPHALT

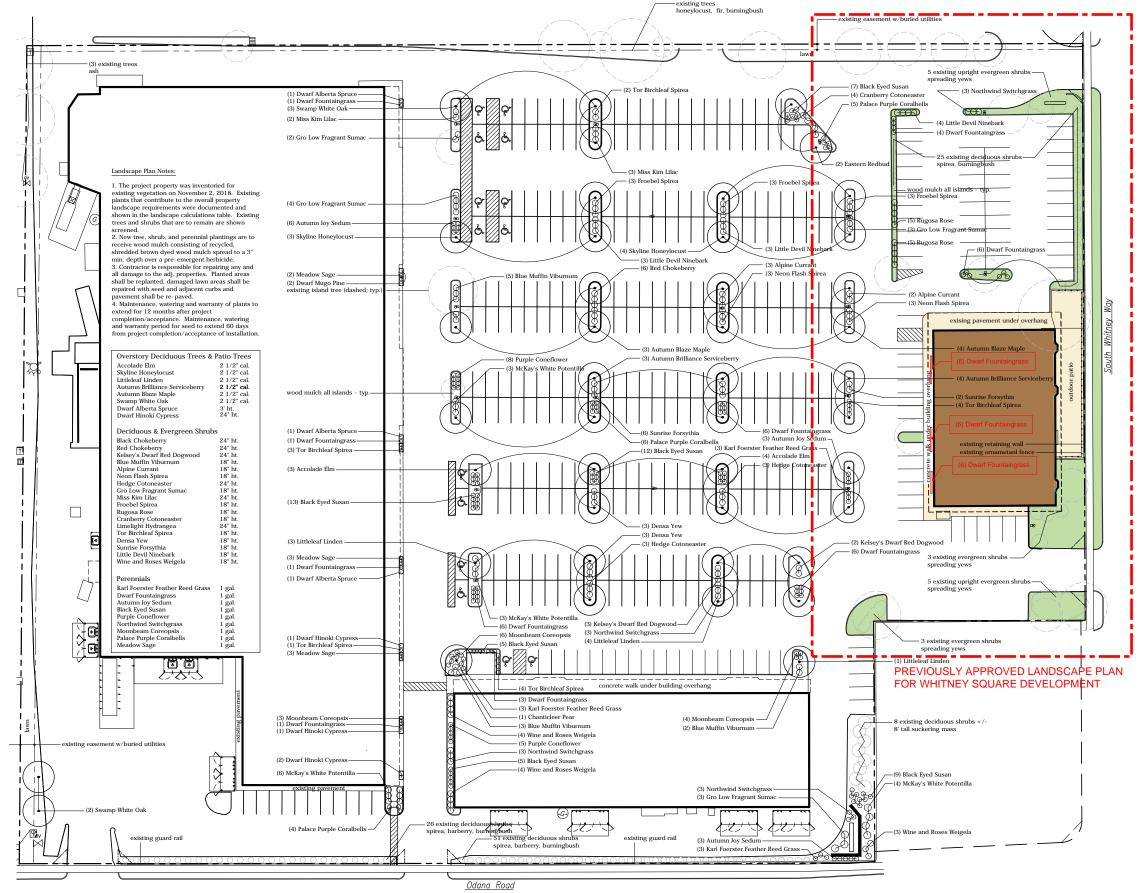
HATCH PATTERN FOR DISTURBED AREAS



= 3.189 SF







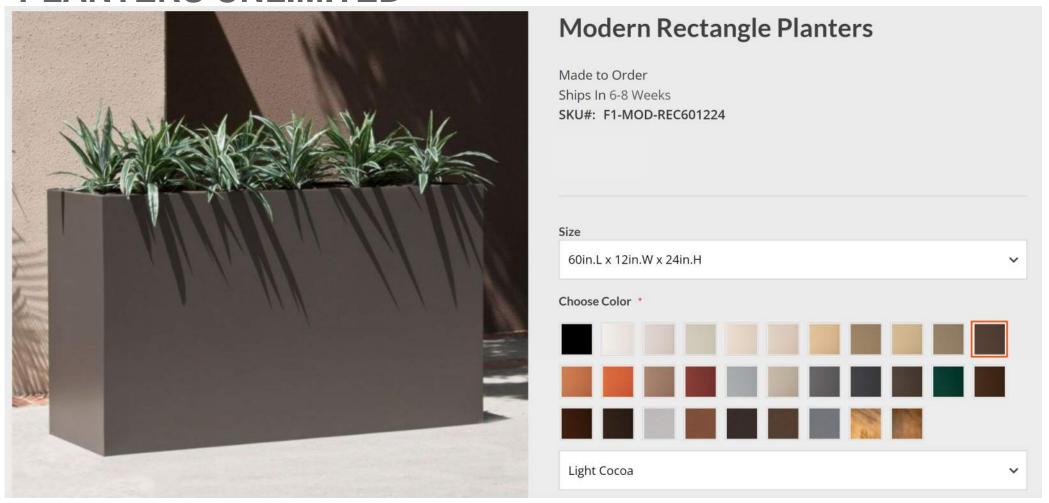








PLANTERS UNLIMITED





DWARF FOUNTAINGRASS













COMPANIES



































CMG COPPER PENNY STANDING SEAM ROOFING CMG STONE GRAY METAL FASCIA CMG ALMOND METAL FASCIA 103 NATURAL WHITE STUCCO SIGN AREA



131 GULL GRAY -PAINTED EXISTING STUCCO



454A STONE GRAY -PAINTED COLUMNS



STONE VENEER - MATCH EXISTING



PROPOSED RENDERINGS
674 S WHITNEY WAY























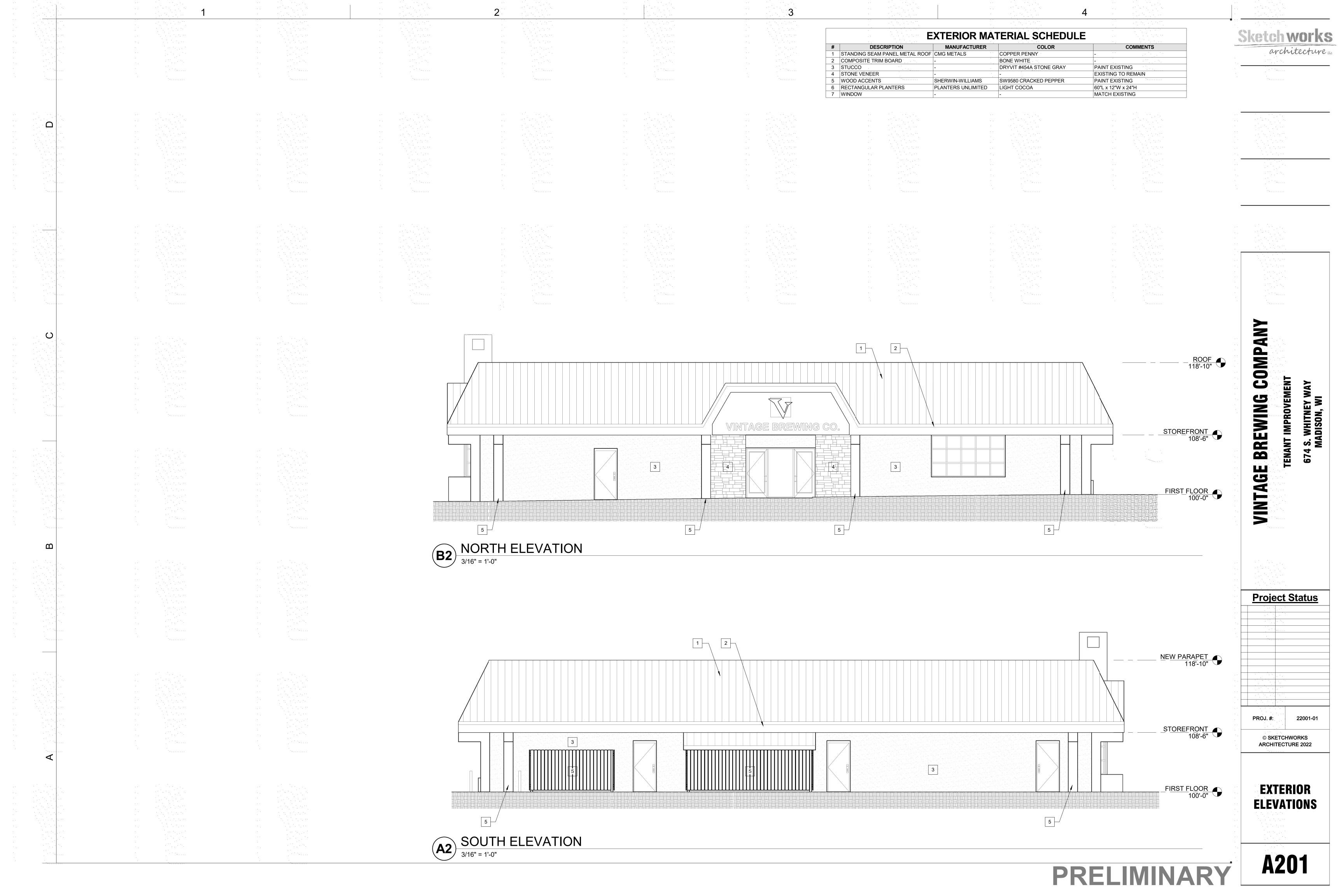


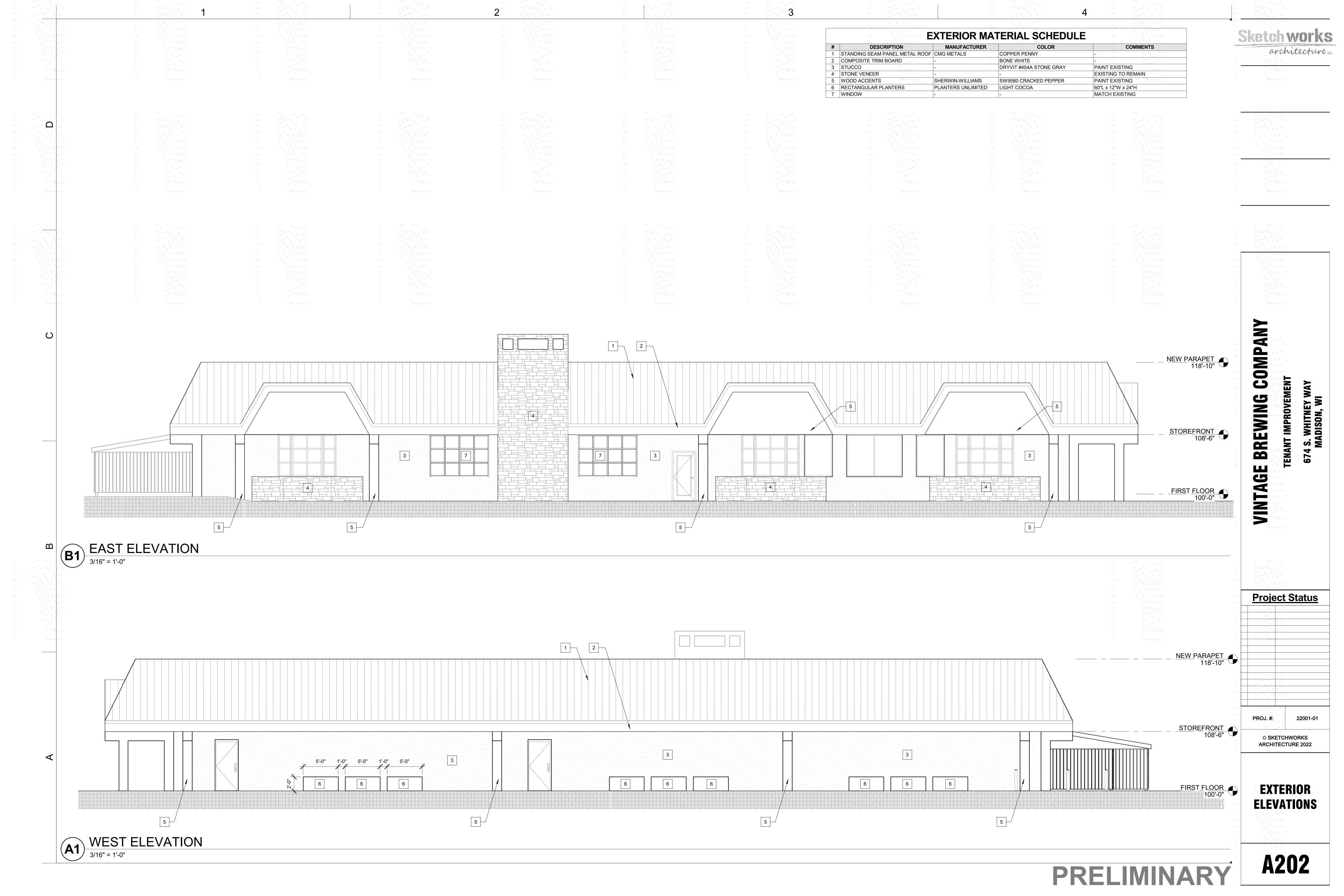




























ROOF PRECEDENT IMAGERY