### **URBAN DESIGN COMMISSION APPLICATION**



City of Madison **Planning Division** 



FOR OFFICE USE ONLY: Paid Receipt # Date received Received by \_\_\_\_\_ Aldermanic District 8/3/22 rece ved Zoning District \_\_\_ 11:51 a.m. Urban Design District \_\_\_ Submittal reviewed by \_\_\_\_ Legistar # \_\_\_\_\_

Madison Municipal Building, Suite 017 215 Martin Luther King, Jr. Blvd. P.O. Box 2985 Madison, WI 53701-2985 (608) 266-4635 Complete all sections of this application, including the desired meeting date and the action requested. If you need an interpreter, translator, materials in alternate formats or other accommodations to access these forms, please call the phone number above immediately. 1. Project Information Address: \_\_\_\_\_ 2. Application Type (check all that apply) and Requested Date UDC meeting date requested \_\_\_\_\_ Alteration to an existing or previously-approved development New development Informational Final approval Initial approval 3. Project Type Project in an Urban Design District Signage Project in the Downtown Core District (DC), Urban Comprehensive Design Review (CDR) Mixed-Use District (UMX), or Mixed-Use Center District (MXC) Signage Variance (i.e. modification of signage height, Project in the Suburban Employment Center District (SEC), area, and setback) Campus Institutional District (CI), or Employment Campus Signage Exception District (EC) Planned Development (PD) Other General Development Plan (GDP) Please specify Specific Implementation Plan (SIP)

Planned M	ulti-Use Site or Residential Building Complex	
. Applicant, Age	nt, and Property Owner Information	
Applicant name	e	Company
Street address		City/State/Zip
Telephone		Email
Project contact	person	Company
Street address		City/State/Zip
Telephone		Email
Property owne	er (if not applicant)	
Street address		City/State/Zip
Telephone		Email

Each submittal must include

fourteen (14) 11" x 17" collated

paper copies. Landscape and

Lighting plans (if required)

must be full-sized and legible.

Please refrain from using

plastic covers or spiral binding.

### 5. Required Submittal Materials

### **Application Form**

#### **Letter of Intent**

- If the project is within an Urban Design District, a summary of how the development proposal addresses the district criteria is required
- For signage applications, a summary of how the proposed signage is consistent with the applicable CDR or Signage Variance review criteria is required.

**Development Plans** (Refer to checklist on Page 4 for plan details)

Filing fee

**Electronic Submittal\*** 

### **Notification to the District Alder**

Please provide an email to the District Alder notifying them that you are filing this UDC application. Please send this as early in the process as possible and provide a copy of that email with the submitted application.

Both the paper copies and electronic copies must be submitted prior to the application deadline before an application will be scheduled for a UDC meeting. Late materials will not be accepted. A completed application form is required for each UDC appearance.

For projects also requiring Plan Commission approval, applicants must also have submitted an accepted application for Plan Commission. consideration prior to obtaining any formal action (initial or final approval) from the UDC. All plans must be legible when reduced.

\*Electronic copies of all items submitted in hard copy are required. Individual PDF files of each item submitted should be compiled on a CD or flash drive, or submitted via email to udcapplications@cityofmadison.com. The email must include the project address, project name, and applicant name. Electronic submittals via file hosting services (such as Dropbox.com) are not allowed. Applicants who are unable to provide the materials electronically should contact the Planning Division at (608) 266-4635 for assistance.

6. Ap	plicant Declarations								
1.	Prior to submitting this application, the applicant is requ Commission staff. This application was discussed with								
2.	<ol> <li>The applicant attests that all required materials are included in this submittal and understands that if any required information is not provided by the application deadline, the application will not be placed on an Urban Design Commission agenda for consideration.</li> </ol>								
Name	of applicant	Relationship to property							
Autho	rizing signature of property owner	Date							
7. App	plication Filing Fees								
Francisco de la lacación de la Coleman Controlla de Coleman Coleman de Colema									

Fees are required to be paid with the first application for either initial or final approval of a project, unless the project is part of the combined application process involving the Urban Design Commission in conjunction with Plan Commission and/or Common Council consideration. Make checks payable to City Treasurer. Credit cards may be used for application fees of less than \$1,000.

Please consult the schedule below for the appropriate fee for your request:

Urban Design Districts: \$350 (per §35.24(6) MGO).

Minor Alteration in the Downtown Core District (DC) or Urban Mixed-Use District (UMX): \$150 (per §33.24(6)(b) MGO)

Comprehensive Design Review: \$500 (per §31.041(3)(d)(1)(a) MGO)

Minor Alteration to a Comprehensive Sign Plan: \$100 (per §31.041(3)(d)(1)(c) MGO)

All other sign requests to the Urban Design Commission, including, but not limited to: appeals from the decisions of the Zoning Administrator, requests for signage variances (i.e. modifications of signage height, area, and setback), and additional sign code approvals: \$300 (per §31.041(3)(d)(2) MGO)

A filing fee is not required for the following project applications if part of the combined application process involving both Urban Design Commission and Plan Commission:

- Project in the Downtown Core District (DC), Urban Mixed-Use District (UMX), or Mixed-Use Center District (MXC)
- Project in the Suburban Employment Center District (SEC), Campus Institutional District (CI), or **Employment Campus District (EC)**
- Planned Development (PD): General Development Plan (GDP) and/or Specific Implementation Plan (SIP)
- Planned Multi-Use Site or Residential Building Complex

### **URBAN DESIGN COMMISSION APPROVAL PROCESS**



#### Introduction

The City of Madison's Urban Design Commission (UDC) has been created to:

- Encourage and promote high quality in the design of new buildings, developments, remodeling, and additions so as to maintain and improve the established standards of property values within the City.
- Foster civic pride in the beauty and nobler assets of the City, and in all other ways possible assure a functionally efficient and visually attractive City in the future.

### **Types of Approvals**

There are three types of requests considered by the UDC:

- Informational Presentation. Applicants may, at their discretion, request to make an Informational Presentation to the
  UDC prior to seeking any approvals to obtain early feedback and direction before undertaking detailed design. Applicants
  should provide details on the context of the site, design concept, site and building plans, and other relevant information
  to help the UDC understand the proposal and provide feedback. (Does not apply to CDR's or Signage Variance requests)
- <u>Initial Approval</u>. Applicants may, at their discretion, request initial approval of a proposal by presenting preliminary design information. As part of their review, the Commission will provide feedback on the design information that should be addressed at Final Approval stage.
- <u>Final Approval</u>. Applicants may request Final Approval of a proposal by presenting all final project details. Recommendations or concerns expressed by the UDC in the initial approval must be addressed at this time.

### **Presentations to the Commission**

Primarily, the UDC is interested in the appearance and design quality of projects. Emphasis should be given to the site plan, landscape plan, lighting plan, building elevations, exterior building materials, color scheme, and graphics.

When presenting projects to the UDC, applicants must fill out a registration slip provided in the meeting room and present it to the Secretary. Presentations should generally be limited to 5 minutes or as extended by motion by consent of the Commission. The Commission will withhold questions until the end of the presentation.

Applicants are encouraged to consider the use of various graphic presentation material including a locator map, photographs, renderings/model, scale drawings of the proposal in context with adjacent buildings/uses/signs, etc., as may be deemed appropriate to describe the project and its surroundings. Graphics should be mounted on rigid boards so that they may be easily displayed. Applicants/presenters are responsible for all presentation materials, AV equipment and easels.

## **URBAN DESIGN DEVELOPMENT PLANS CHECKLIST**



The items listed below are minimal application requirements for the type of approval indicated. Please note that the UDC and/or staff may require additional information in order to have a complete understanding of the project.

1. Informa	tional Presentation					
	Locator Map	)		Requirem	ents for All Plan Sheets	
	Letter of Intent (If the project is within an Urban Design District, a summary of			1. Title	block	
				2. Shee	et number	
	how the development proposal addresses the district criteria is required)		Providing additional information beyond these minimums may generate a greater level of feedback	3. Nort	3. North arrow	
	Contextual site information, including			4. Scale, both written and graphic		
_	photographs and layout of adjacent	1		5. Date		
	buildings/structures		from the Commission.		dimensioned plans, scaled	
	Site Plan				'= 40' or larger  as must be legible, including	
	Two-dimensional (2D) images of			the full-siz	zed landscape and lighting	
	proposed buildings or structures.	J		plans (if re	quired)	
2. Initial A	pproval					
	Locator Map			)		
	Letter of Intent (If the project is within a Urban Design District, a summary of					



August 2, 2022

City of Madison
Department of Planning
215 Martin Luther King Jr. Blvd.
Madison WI 53703

RE: Urban Design Commission Application

Final Approval Request 674 S. Whitney Way

### **Dear Commission members:**

On behalf of Steve Doran – Galway Companies, Inc., Sketchworks Architecture, LLC is submitting this letter of intent and application for the proposed exterior renovation to the Vintage Brewing Co. located at 674 S. Whitney Way. This building is located in Urban Design District #3 and part of the Whitney Square shopping Center development.

We presented and received initial approval during the May 11, 2022 UDC meeting. There was a preference by the committee to leave the building in its present condition and overall aesthetic. Initial approval was granted however, with the direction that the owner consider limiting the alterations to complimentary roofing and details consistent with the existing building design and 'quirkiness' as noted by the committee. Initially, the project was presented to Kevin Firchow, Jessica Vaughn, and Jenny Kirchgatter on January 11, 2022 to gain information and better knowledge into the requirements of this proposed renovation and specific UDC requirements. An informational presentation was made to the UDC on February 23, 2022 to discuss the design intent and direction.

### **Proposal Summary:**

The existing building is constructed of masonry exterior walls having a lath with concrete exterior finish. This material is consistent with the other buildings in this development that were renovated in the spring of 2020. This exterior wall finish is part of the structural design of the exterior wall as we found during that renovation project. The roof is a mansard style wood structure with a natural cedar shake appearance.

The proposed renovation addresses the failing shake roofing material and replacing it with a copper-colored standing seam roof material. No other roof modifications are being proposed. The existing faux wood columns will be repaired and painted along the north, east, west, and south facades with a complementary color to the building.

Exterior walls will be maintained and painted as they are part of the structural composition. Stone accents will be maintained at the chimney, existing patio planters, and main entrance. New windows will be added along the east façade overlooking the patio area in addition to maintaining the existing bay windows.



The existing site will remain intact as it was updated at part of the 2020 renovation which included the entire development. Outside seating areas for current and future tenants will be maintained.

### **Zoning District:**

The property is currently zoned (CC) Commercial Center Urban Design - 3

### **Project Schedule:**

The project construction schedule will be as follows:

**Pre-Application Meeting** January 11, 2022 Submit UDC Informational Application February 7, 2022 UDC Meeting – Informational February 23, 2022 Submit UDC Final Application April 11, 2022 UDC Meeting – Initial Approval May 11, 2022 UDC Meeting – Final Approval September 7, 2022 Plan Review/Permit Submittal: October 1, 2022 Start Construction October 15, 2022

### **Project Team:**,

The key individuals and firms involved in this planning and design process include:

Tenant/ Building Owner: Galway Companies, Inc. 800 W Broadway Ave. Suite 400 Monona, WI 53713 Contact: Steve Doran (608) 327-4006 Architect:
Sketchworks Architecture, LLC
7780 Elmwood Ave Ste 208
Middleton, WI 53562
Contact: Brad Koning

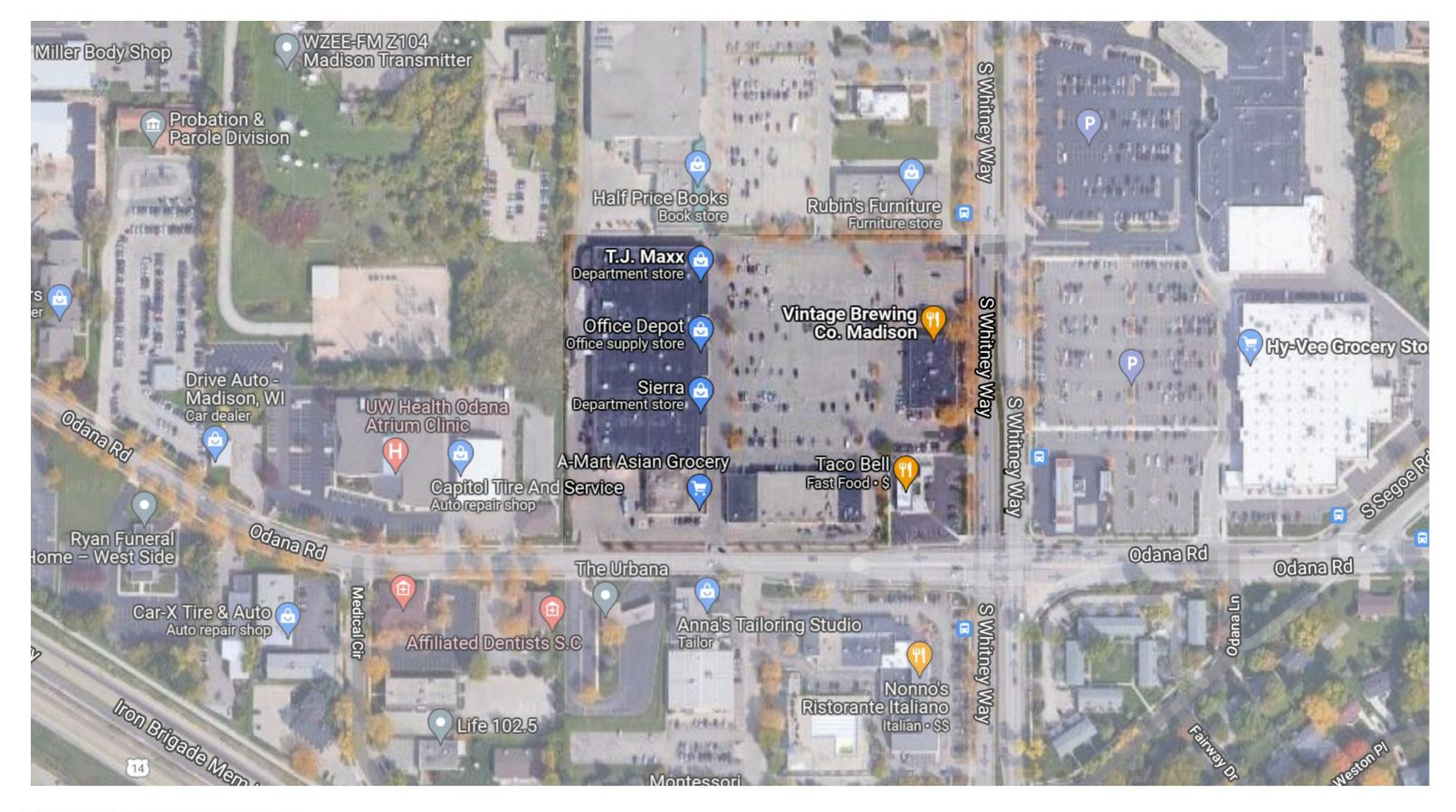
(608) 836-7570

Please feel free to contact us with any questions you may have regarding this request.

Respectfully,

**Brad Koning** 

Sketchworks Architecture, LLC

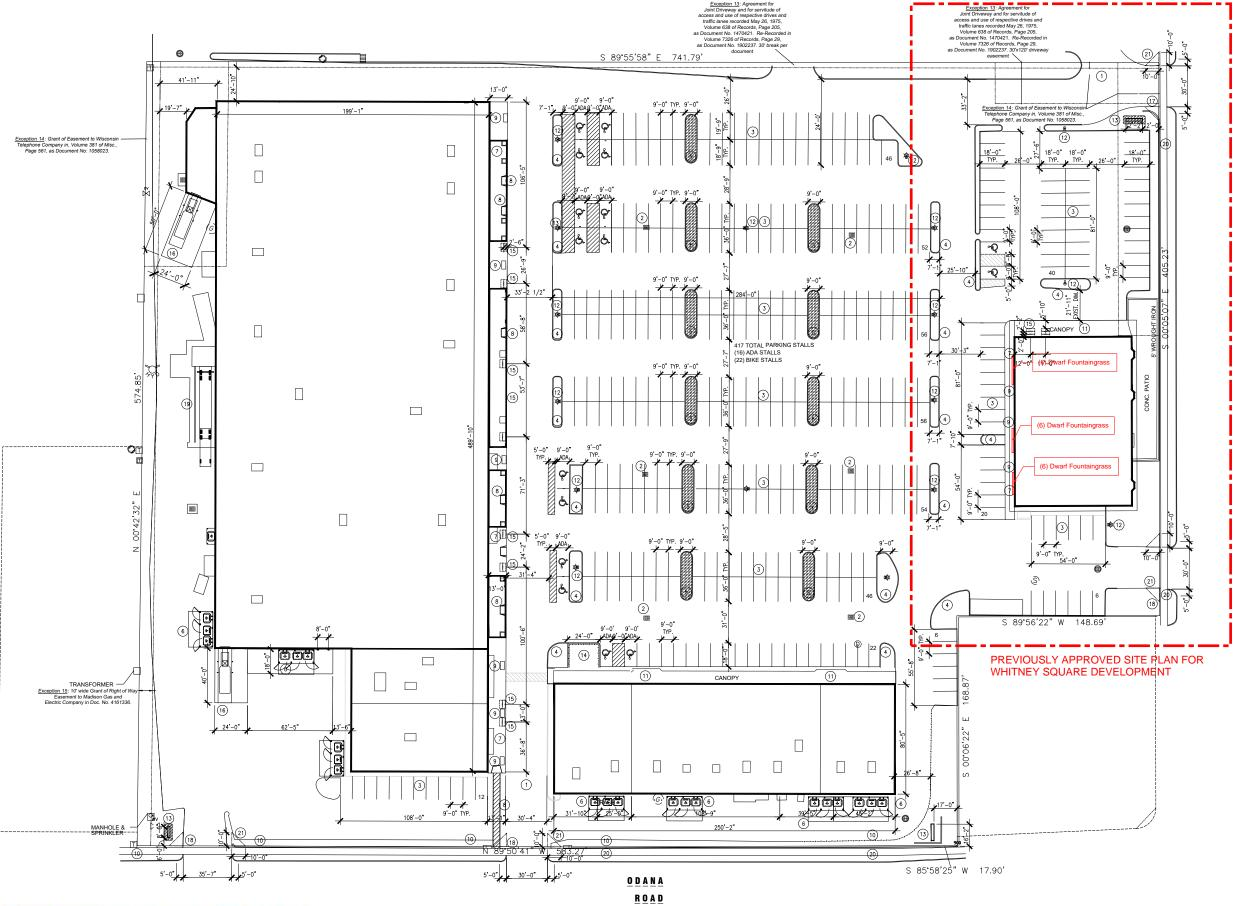








Sketch works





SITE PLAN **674 S WHITNEY WAY** 



### **SITE PLAN GENERAL NOTES**

- A. CONTRACTOR TO ENGAGE SERVICES OF SURVEYOR TO VERIFY ALL PROPERTY LIMITS AND ENSURE COMPATIBILITY WITH PROPOSED ALTERATIONS. CONTRACTOR SHALL NOTIFY ARCHITECT IMMEDIATELY UPON DISCOVERING ANY DISCREPANCIES OR CONFLICTING INFORMATION WITH PROPOSED
- B. EXISTING ADJACENT BUILDINGS TO BE PROTECTED FROM DAMAGE DURING ALL DEMOLITION AND CONSTRUCTION WORK
- C. CITY SIDEWALKS, UTILITIES AND LANDSCAPE TO REMAIN INTACT AND UNDISTURBED WHERE POSSIBLE. IF MODIFICATION IS NECESSARY, RESTORE TO EXISTING CONDITIONS AND CURRENT ACCESSIBILITY STANDARDS.
- D. VERIFY CURRENT UTILITY LOCATIONS, CONFIRM SERVICES WITH PROPOSED ALTERATIONS AND COORDINATE RELOCATION AS REQUIRED
- E. COORDINATE CONSTRUCTION STAGING AREA WITH OWNER, INCLUDING JOBSITE ACCESS, DUMPSTER PLACEMENT, AND JOB TRAILER LOCATIONS. CONTRACTOR TO MAINTAIN EGRESS EXIT PATH THROUGH JOB SITE, INCLUDING CONSTRUCTION SITE AND STAGING AREAS.
- F. THE RIGHT-OF-WAY IS THE SOLE JURISDICTION OF THE CITY OF MADISON AND IS SUBJECT TO CHANGE AT ANY TIME PER THE RECOMMENDATION/PLAN OF TRAFFIC ENGINEERING AND CITY ENGINEERING

### **SITE PLAN KEYED NOTES**

- 1 PATCH EXISTING ASPHALT AS REQUIRED OVER EXISTING BASE
- 2 EXISTING CATCH BASIN TO REMAIN, TYP.
- 3 NEW PAINTED STRIPING WHITE
- 4 EXISTING LANDSCAPE ISLAND TO REMAIN- PROVIDE NEW CURB AND CHITTER
- (5) NEW LANDSCAPE ISLAND WITH 6" CONCRETE CURB AND GUTTER
- (6) NEW 6" CONCRETE PAD FOR TRASH ENCLOSURE, TYP. SEE DETAIL
- 7) NEW 4" CONCRETE SIDEWALK OVER EXISTING FOUNDATION
- (8) 6'-0" WIDE ADA SIDEWALK RAMP WITH DOMED DETECTION FIELD
- 9 PLANTER REFER TO LANDSCAPE PLAN
- 10 NEW 36" DECORATIVE FENCING CONSTRUCTED IN FRONT OF EXISTING SAFETY GUARDRAIL - SEE DETAIL
- (11) EXISTING SIDEWALK TO REMAIN
- $\fbox{12}$  existing light pole and base to remain/reuse. Provide New Led Fixture
- $\fbox{13}$  NEW MONUMENT SIGN AND BASE REFER TO DETAILS ON SHEET C501.
- (14) NEW STAMPED CONCRETE PATIO
- (15) NEW "INVERTED U" BIKE STALLS, 32 IN TOTAL; 96" IN LENGTH WITH
- 16) NEW CONCRETE PAD, ELEVATION TO MATCH FINISHED FLOOR
- (1) NEW STOP SIGN
- (18) EXISTING STOP SIGN
- (19) EXISTING GUARD RAIL STRAIGHTEN ALONG LOADING RAMP AND REPAINT
- (20) EXISTING MASONRY RETAINING WALL TO REMAIN

### **DISTURBED AREA CALCULATIONS**

NEW LANDSCAPE ISLANDS: (266 SE DISTURBED AREA X 11 ISLANDS) MONUMENT SIGN #1 (LARGE SIGN LOCATED ON WHITNEY SQUARE) MONUMENT SIGN #2 (LARGE SIGN LOCATED AT WHITNEY/ODANA) = 71 SF

MONUMENT SIGN #3 (SMALL SIGN LOCATED ON ODANA)

TOTAL DISTURBED AREA (ZIG-ZAG HATCH AREAS)

TOTAL DISTURBED AREA ALLOWED \*ALL OTHER WORK WILL NOT DISTURB SUB-GRADE NOR EXCEED 30,000 SF OF ASPHALT

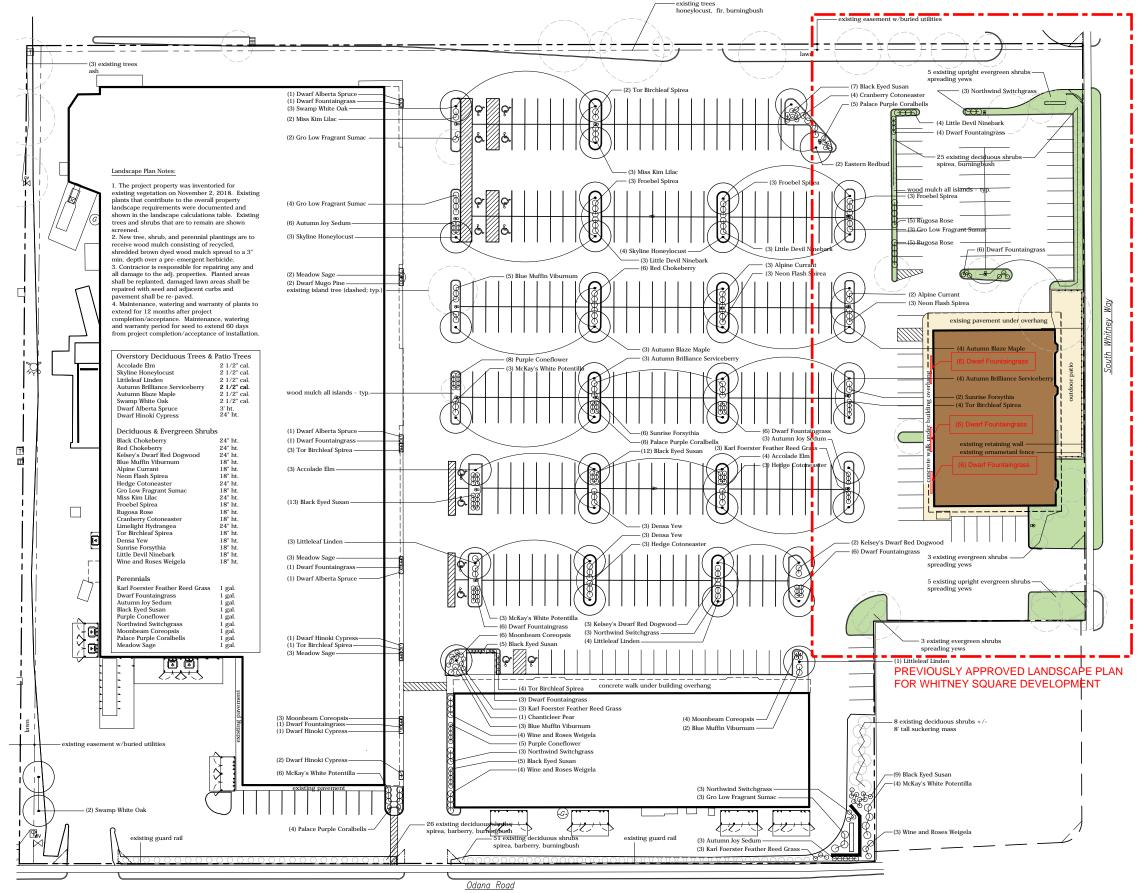
HATCH PATTERN FOR DISTURBED AREAS



= 3.189 SF







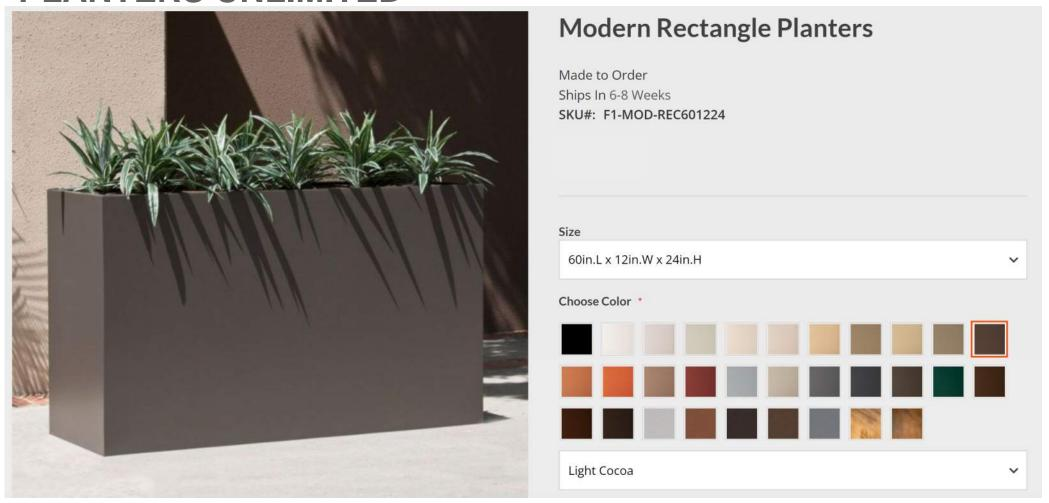








# **PLANTERS UNLIMITED**





DWARF FOUNTAINGRASS













COMPANIES



































CMG COPPER PENNY STANDING SEAM ROOFING CMG STONE GRAY METAL FASCIA CMG ALMOND METAL FASCIA 103 NATURAL WHITE STUCCO SIGN AREA



131 GULL GRAY -PAINTED EXISTING STUCCO



454A STONE GRAY -PAINTED COLUMNS



STONE VENEER - MATCH EXISTING



PROPOSED RENDERINGS
674 S WHITNEY WAY

































