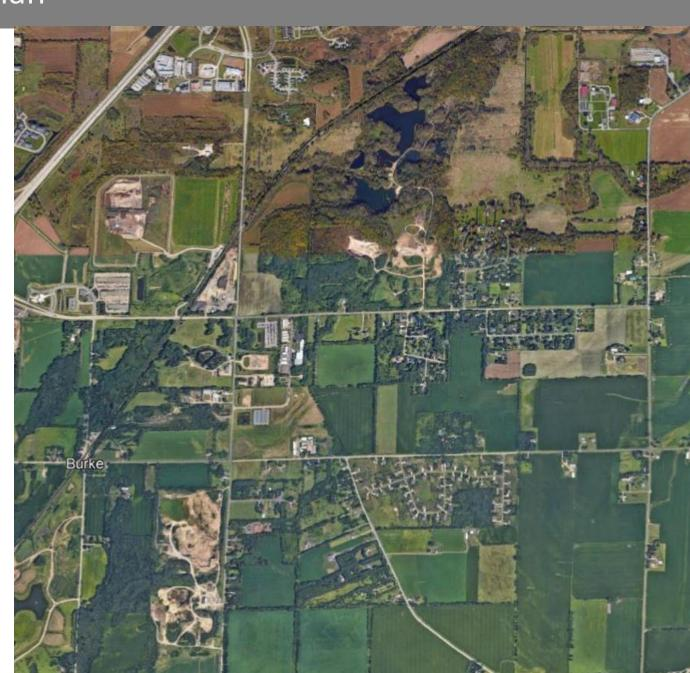
# Reiner Neighborhood Development Plan – TPPB Update

July 18, 2022



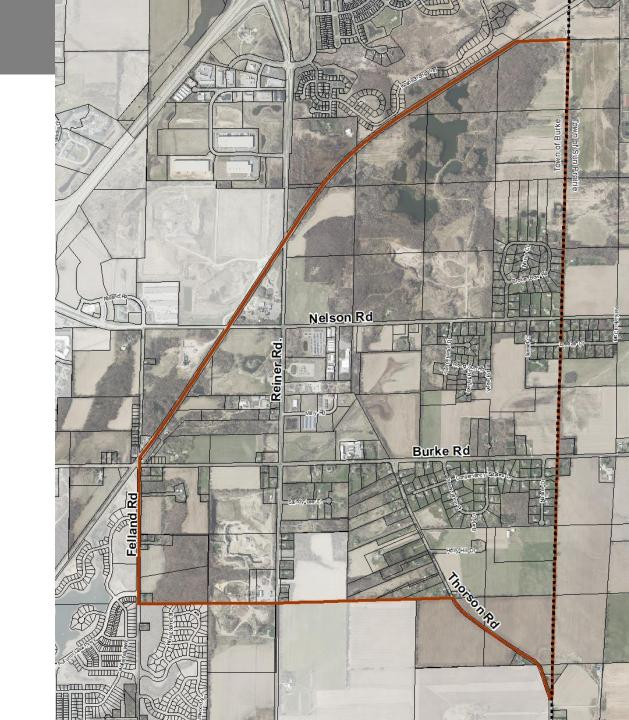
# Agenda

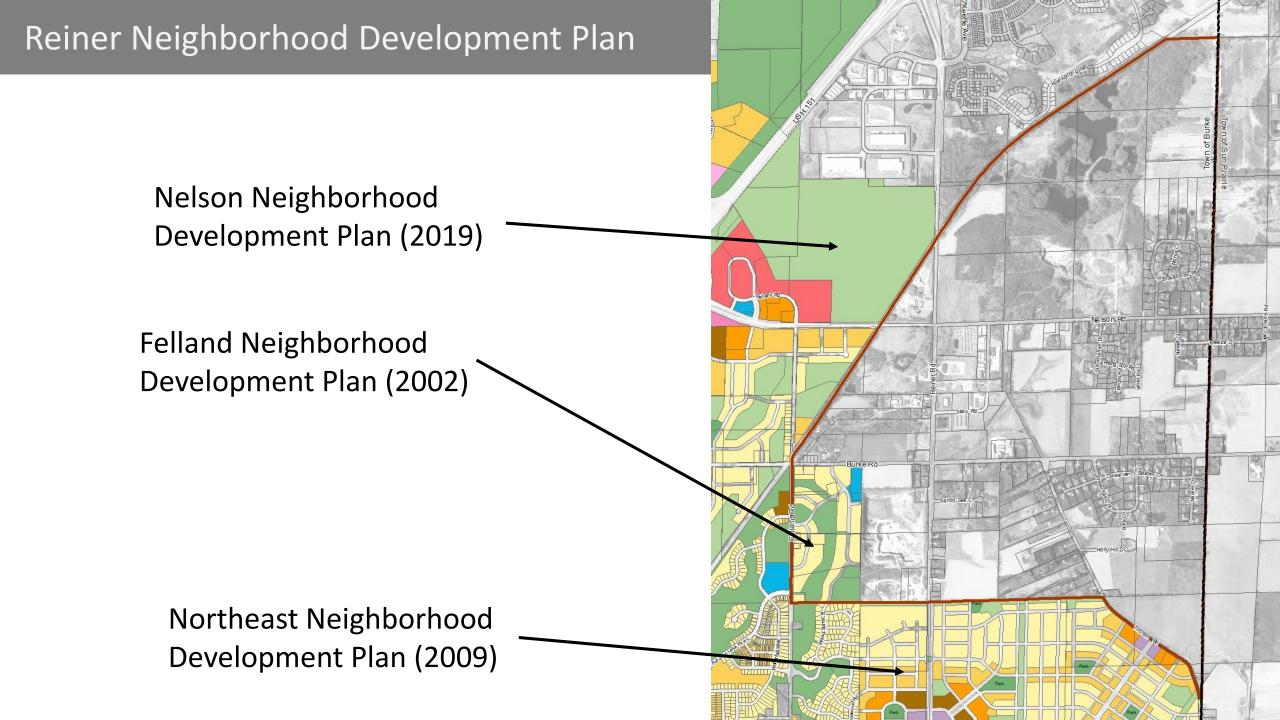
- Background Information
- Draft Plan Recommendations
- Project Timeline
- Questions



# **Background**

- Town of Burke boundary on the east
- Railroad Tracks and Felland Rd on the west/north
- Thorson Road and Northeast NDP boundary on the south
- Town of Burke Attachment 2036
- Approx. 1,480 acres
- Residential 230 Acres, 216 homes
- Sun Prairie Area School District

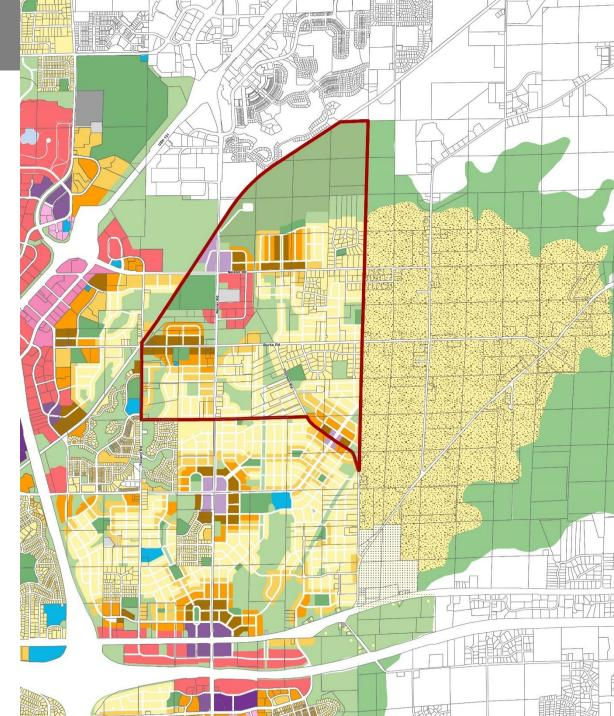




# **Comprehensive Plan GFLU**

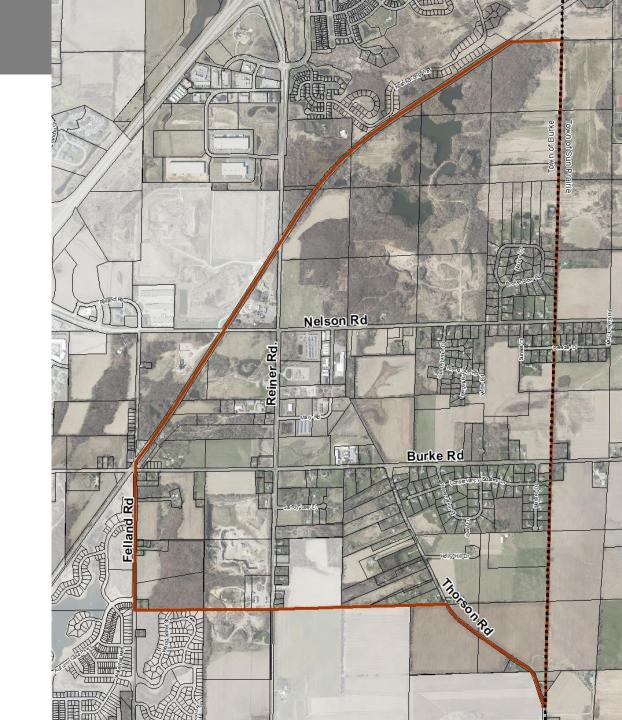
2018 Comprehensive Plan: Generalized Future Land Use Map





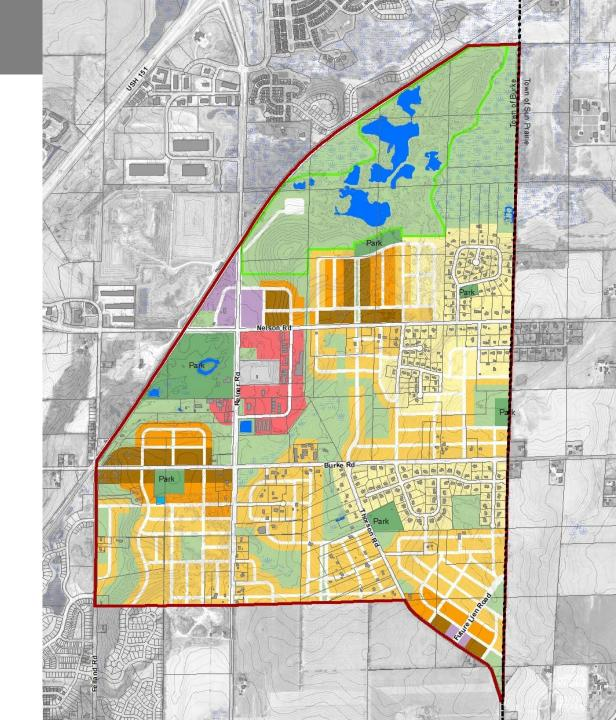
#### Plan will focus on:

- Evaluate and recommend:
  - Land Uses/housing types
  - Transportation Ped/Bike, Transit
  - Parks
  - Identify potential stormwater management, drainage location
  - Public utilities and services
  - Sustainability



#### **Draft Land Use Recommendations**





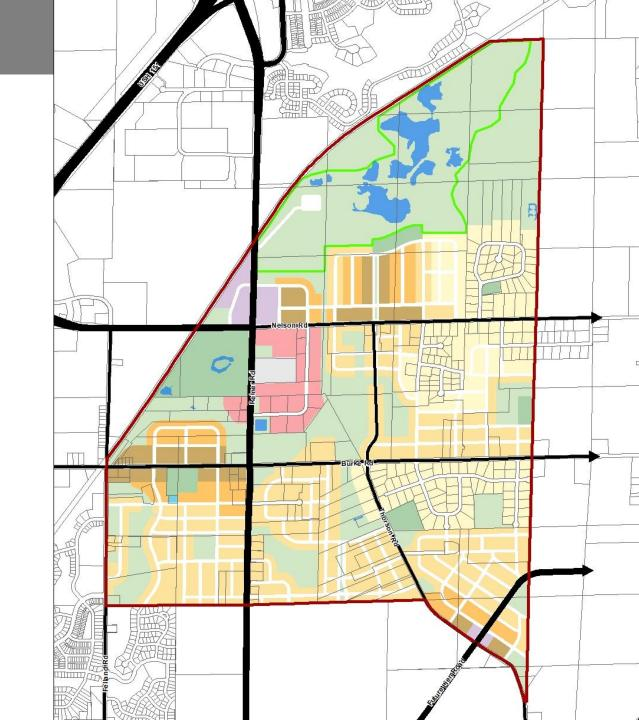
# **Draft Transportation Recommendations**

#### **Street Network**


Reiner NDP Boundary

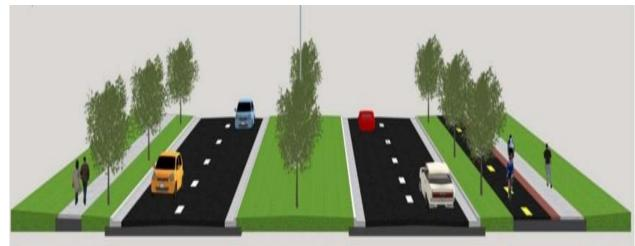
Arterial Street

Collector Street

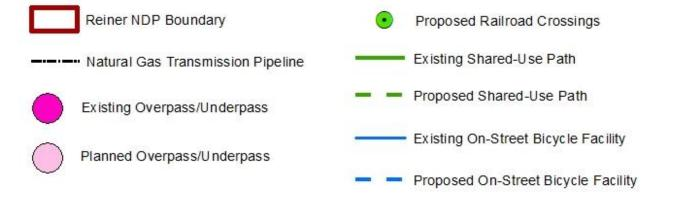


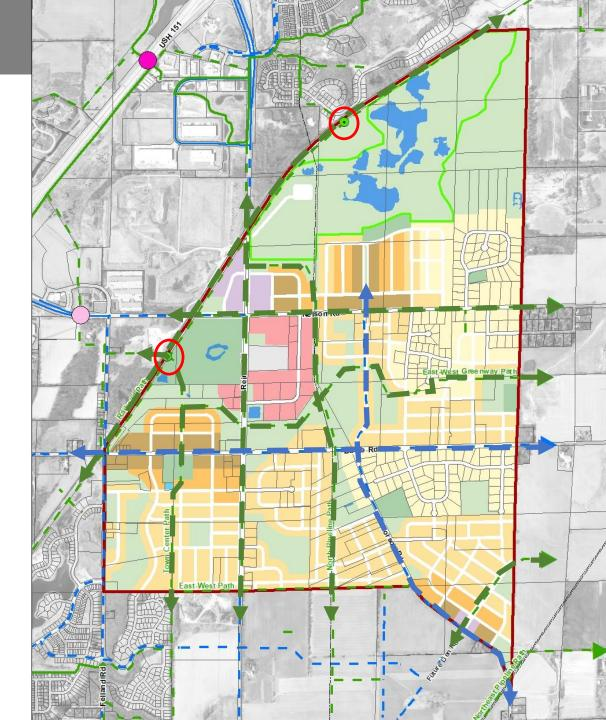
Roadway	Recomme nded Right-of- Way	Type of Bicycle Facility	On- Street Parking	Terrace Width
Reiner Road (Higher Density)	130′	Shared- Use Path	Yes	12′
Reiner Road (Lower Density)	120′	Shared- Use Path	No	14'
Lien Road (Higher Density)	120′	Shared- Use Path	Yes	7′
Lien Road (Lower Density)	108′	Shared- Use Path	No	8′
Nelson Road (East of Reiner)	90′	Shared- Use Path	No	15′
Nelson Road (West of Reiner)	120′	Shared- Use Path	No	14′
Burke Road(Higher Density)	90′	Buffered Bike Lane	Yes	15′
Burke Road (Lower Density)	80′	Buffered Bike Lane	No	14′
Thorson Road	80′	Buffered Bike Lane	No	14'





#### Bike & Shared-Use Path Network





#### **Future Transit**

Reiner NDP Boundary

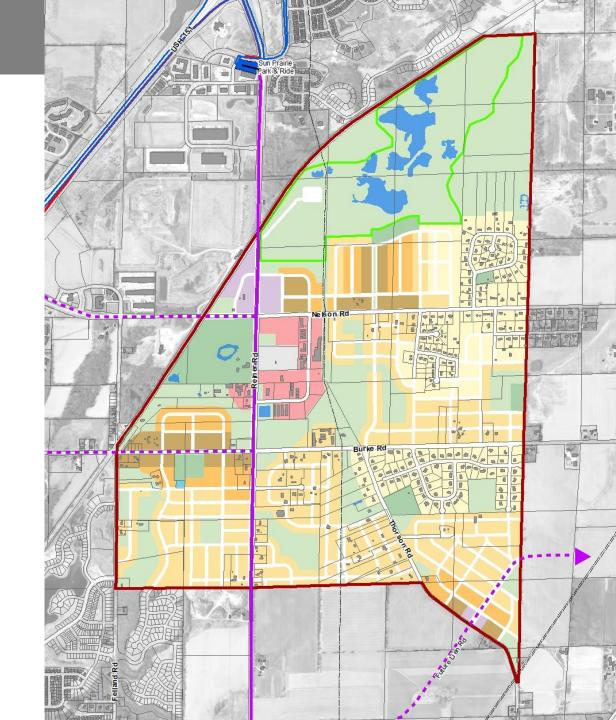
Future Transit Route

Future BRT Line

■ ■ Longer Term Possible Route

Madison Metro Route 23

Sun Prairie Park & Ride



# **Draft Sustainability Recommendations:**



Solar Installations & Green Roofs



Rain Barrels



Improved Stormwater Management



Compact Growth



# **Draft Sustainability Recommendations:**



**Urban Tree Canopy** 



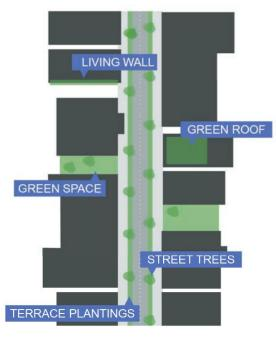
**Porous Pavements** 



Rain Gardens



**EV Ready** 



Integrated Vegetation



**Urban Agriculture** 

# **Project Timeline\***

- Plan Commission Update June 27, 2022
- Transportation Policy and Planning Board Update July 18, 2022
- Complete full draft of text/maps July and August
- Introduce Draft Plan to Common Council September
- BCC Review with various City committees September (likely BPC, TPPB,
  PC)
- Common Council review and potential adoption October 2022

<sup>\*</sup>Schedule subject to change

# **Questions for TPPB Consideration:**

- Proposed on-street parking on segments of Reiner Rd, Future Lien Rd and Burke Rd adjacent to higher density housing and mixed-use developments.
- 2. Proposed bike and shared-use path network.
- 3. Proposed railroad crossings.
- 4. Proposed street cross-sections for the arterial and collector streets within the planning area.
- 5. Proposed transit routing through the planning area.