NORTHEAST NDP AND YAHARA HILLS NDP PROPOSED CUSA EXPANSION AREAS

Central Urban Service Area (CUSA) Application

- Required to serve an area with sanitary sewer
- City Ordinance, 16.02 requires draft application be reviewed by:
 - City Engineering
 - Traffic Engineering
 - Water Utility
 - Metro Transit
 - Parks
 - Police
 - Fire
- Agencies comment on:
 - Their <u>ability</u> to serve the area
 - The cost to serve the area

Plan Commission review:

- Ability to provide services
- Cost to provide those services
- Consistent with City plans

Common Council review:

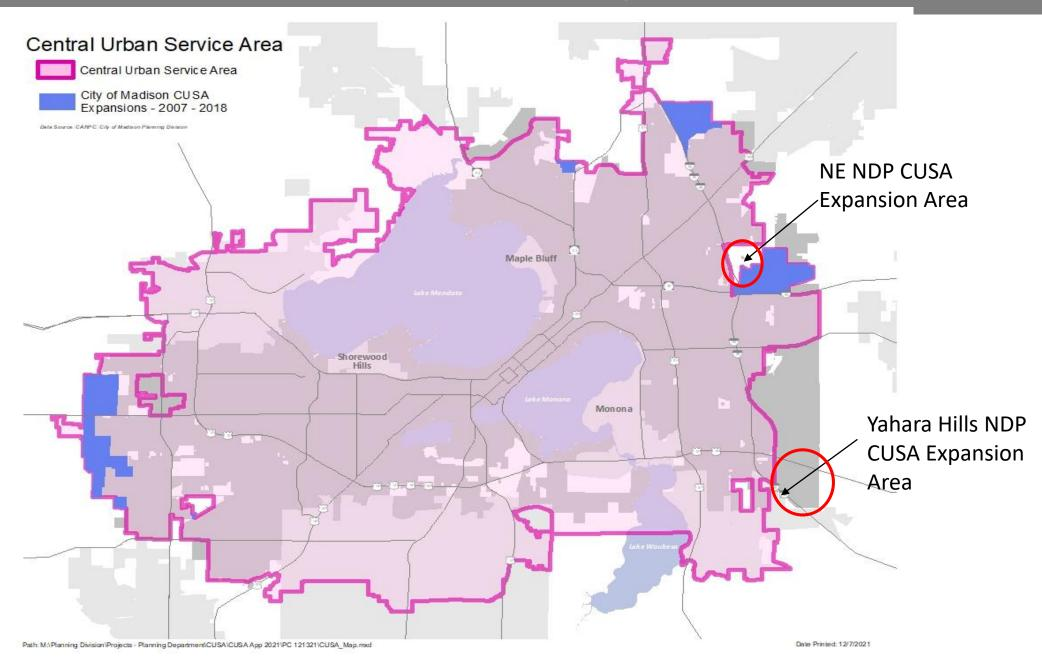
- Consistent with health, welfare and best interests of the City
- Planning Division submits application to CARPC
- CARPC review/potential approval
- DNR review/potential concurrence

Comprehensive Plan – Land Use and Transportation Element

• Strategy 6: Facilitate compact growth to reduce the development of farmland.

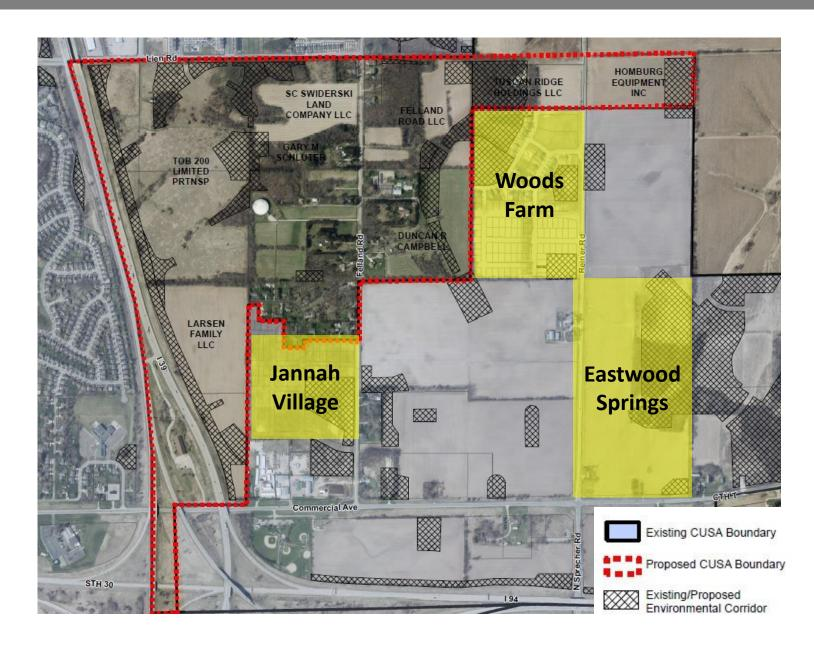
Actions:

- a) Continue to update peripheral NDPs to increase allowable development intensity and create density minimums.
- b) Steer peripheral growth towards mapped priority areas, with a focus on land already served by utilities.
- c) Accommodate a majority of growth through infill and redevelopment.



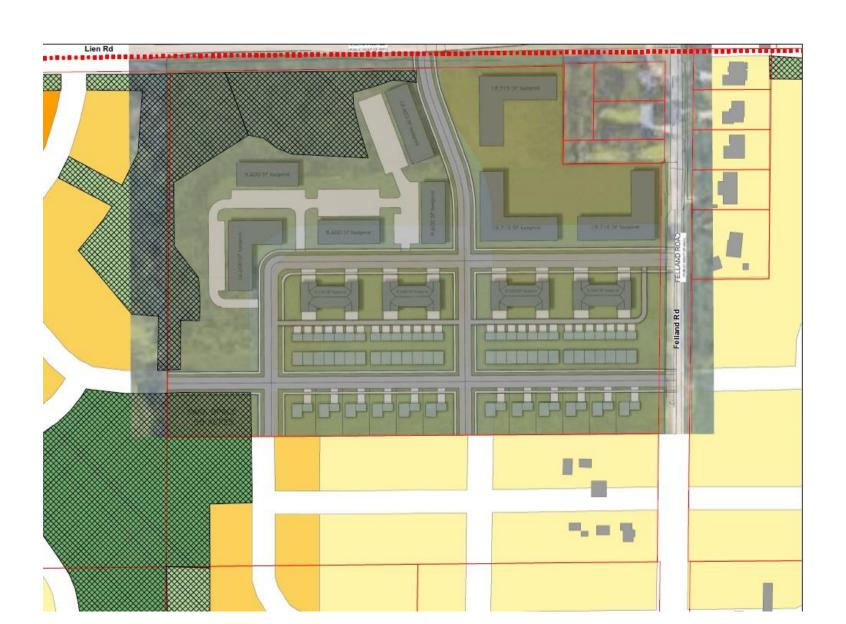
Background

- About 407 acres
- Located in NE NDP planning area
- Almost all lands in Town of Burke
- Slated to come into the City in 2036



Need for Expansion

- City received a
 development proposal
 for the SC Swiderski
 Land Company LLC
 property.
- Proposing 402 units.



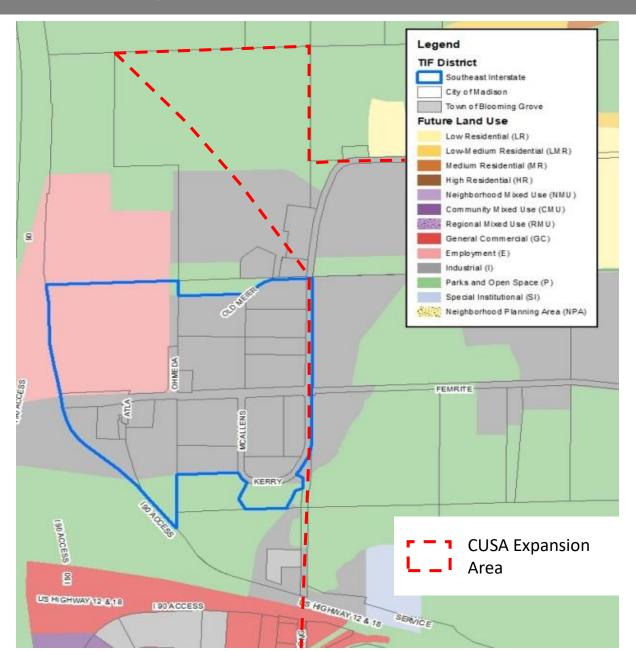
Background

- About 934 acres
- Located in Yahara Hills NDP planning area
- 765 acres located in the City and rest in Town of Cottage Grove
- Developable acreage approx. 156 acres
- Converting 261 acres of limited service area to full service area



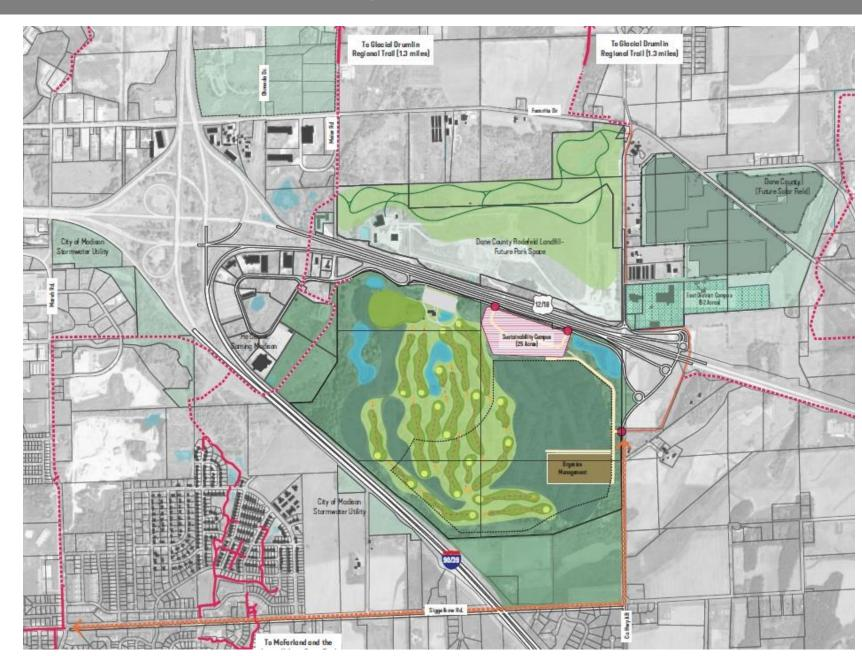
Need for Expansion

- City has created an Industrial TIF District
- TID 49 Femrite Dr
- Approved in July, 2021



Need for Expansion

- Dane County landfill is proposed on the eastern portion of Yahara Hills Golf Course
- Proposed expansion
 area includes the
 proposed landfill,
 sustainability campus,
 East District campus and
 other County facilities



Ability to serve the CUSA expansion areas

City Engineering

- Ability to serve /Cost to serve
 - > Streets
 - Construction of external border streets will require city cost share
 - \$1,000 \$1,500/LF arterials, \$500 \$800/LF collectors
 - Local streets and bike paths paid for and constructed by developer
 - Streets and paths will require ongoing maintenance
 - Sanitary
 - NE Neighborhoods has two sanitary sewer impact fee districts that will pay for sewer extensions
 - Northern portion of the Yahara Hills Neighborhoods will need new sewer impact fee district to pay for extensions
 - Southern portion sewer extensions will be paid by Dane County for the landfill project

Stormwater

- For NE neighborhoods a new stormwater impact fee district will be needed to support development and reconstruction of Felland Rd
- Starkweather Creek watershed study expected to complete in 2022 will identify additional stormwater improvements needed
- For Yahara Hills area two drainageways need to be improved along Femrite Dr
- Door Creek Watershed study expected to complete in 2023 will identify regional improvements

Traffic Engineering

- Ability to serve /Cost to serve
 - Pedestrian and bicycle facilities
 - Arterial streets will be modified as per the adopted plans and will include adequate pedestrian and bicycle facilities
 - Cost of pedestrian bicycle facilities is typically paid for by developers

Metro Transit

- Ability to serve /Cost to serve
- Existing Metro Bus Service
 - For both the expansion areas currently there is no Metro Bus service
 - > There are no operators of shared-ride taxis known to have a license to serve this area
- Future Bus Service
 - For the NE neighborhoods the initial draft maps of a Transit Network Redesign include new daily, all-day transit service with stops in the Milwaukee Street at Sprecher Road intersection
 - For the Yahara Hills neighborhoods the initial draft maps of a Transit Network Redesign eliminates the daily, all-day transit service with stops in the Agriculture Drive and Femrite Road intersection area and is replaced with just commuter (weekday peak hour) service

Police

- Ability to serve /Cost to serve
 - For NE Neighborhoods will need 1.3 patrol officers
 - For Yahara Hills Neighborhoods will need .12 patrol officers

Fire

- Ability to serve /Cost to serve
 - For the NE neighborhoods the closest Madison Fire Station expansion area is Station #11 located at Nelson Road and Morgan Way. This station is approximately 1 ½ to 1 ¾ miles away from the expansion area.
 - Average cost to provide fire and emergency medical services \$350/ dwelling unit or \$700,000 annually (buildout of projected 2000 dwelling units)
 - For Yahara Hills neighborhoods the closest Madison Fire Station expansion area is Station #14 located at 3201 Dairy Drive. This station is approximately 1.4 miles away from the expansion area
 - Average cost to provide fire and emergency medical services \$350/ dwelling unit or \$5,250 annually (buildout of projected 15 dwelling units)

Parks Department

- Ability to serve /Cost to serve
 - For NE Neighborhoods expansion area includes lands designated for three parks
 - > Park land is typically dedicated through a subdivision as development occurs
 - ➤ Park improvements \$1,000,000 \$1,500,000 (depending on park size and amenities provided)
 - Funded in part by impact fees
 - > Operating budget \$15,000 \$30,000/ year per park for routine maintenance of a fully improved park (depending on age and condition of amenities)
 - For Yahara Hills Neighborhoods the new landfill will reduce the Yahara Hills golf course maintenance from 2025

Water Utility

- Ability to serve /Cost to serve
 - No additional supply capacity is required

Questions

