

# OF MADISO

### HOUSING FORWARD OVERVIEW OF JUNE 2025 PROPOSED ORDINANCES

City Council July 15, 2025



# Housing Forward

### Increase Housing Choice

Pursue more code and process changes to support small-scale "missing middle" housing, including duplexes, townhomes, and small apartment buildings

Leg ID <u>88736</u>

 Look for ways to make lot division and subdivision processes simpler to create more new lots for homes

Leg ID <u>88735</u>

Continue to simplify zoning standards for infill housing citywide, including specific options that make sense downtown

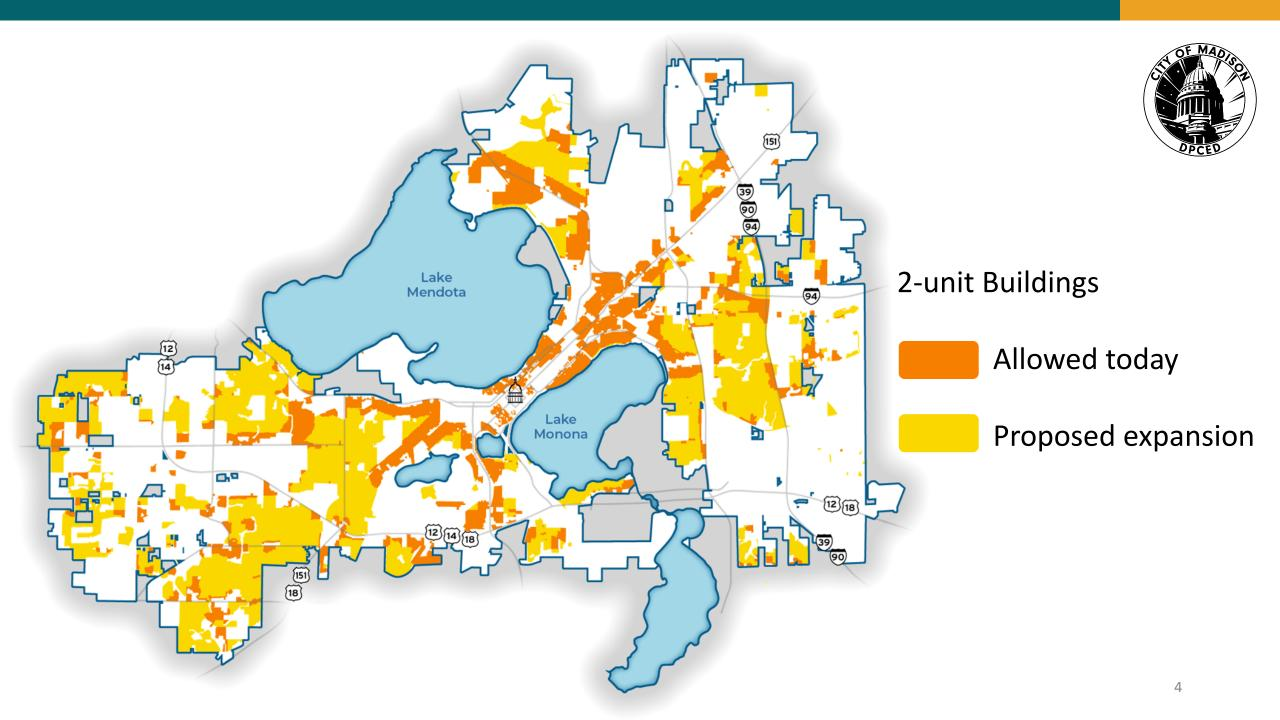
Leg ID <u>88737</u>



#### Allow duplexes & twin homes in all residential zoning districts

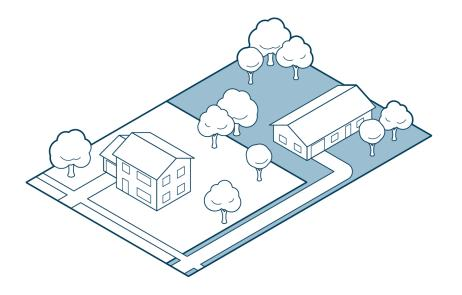


- Amends Zoning Code to allow duplexes & twin homes (2-unit buildings) where single-family homes (1-unit buildings) are allowed
- Expands change made in 2023 for areas closest to transit to entire city
- Intended to promote more small-scale housing choices in the long term



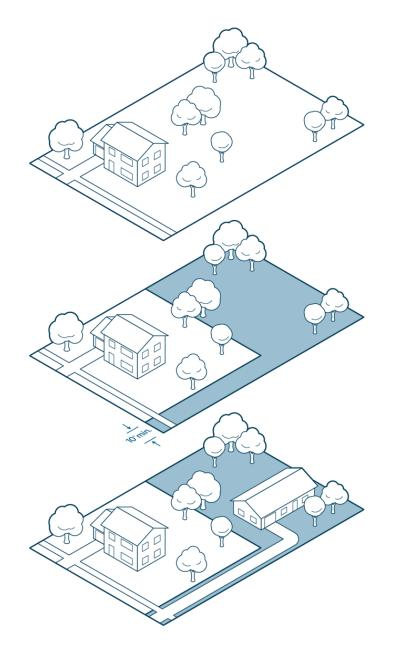
#### Allow more "backyard lots"





 Changes make it easier to divide a large lot to create a new "backyard lot" (also known as "flag lot; called "deep residential lot" in Madison General Ordinances)

• New housing choices and homeownership opportunities in existing neighborhoods



1. Large residential lot meets all specifications

2. Owner splits lot to create "backyard lot" to sell to new neighbor or keep for future options

3. Owner of "backyard lot" builds new home

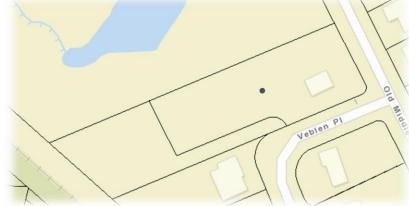












# <u>Proposed\*</u> changes to dimensions required for backyard lots

\*With changes recommended by Housing Policy Committee on June 26.



Current: 15 – 30 ft min Proposed\*: 15 ft min \*HPC recommendation

Current: 200 ft min lot depth (100 ft per lot) Proposed\*: 150 ft min lot depth (75 ft per lot) \*HPC recommended reducing from 160 ft or 80 ft per lot

Current: 30 ft min

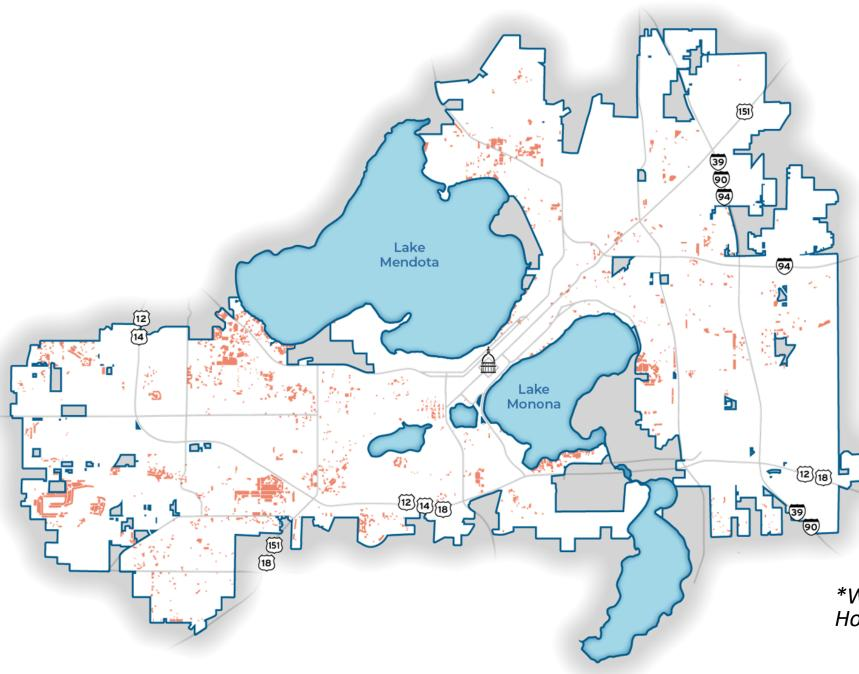
Proposed: 10 ft min



# Basic lot characteristics that <u>may</u> enable a property to facilitate a backyard lot with the proposed\* changes:

Zoning District(s)	Lot Depth*	<b>Lot Size</b> (must be at least twice the minimum lot size for the zoning district)	Lot Width at Street (must be 10' wider than the minimum lot width for the zoning district)
SR-C1	150'	16,000 sq. ft.	70'
SR-C2 or TR-C1	150'	12,000 sq. ft.	60'
SR-C3	150'	16,000 sq. ft.	60'
TR-C2 or TR-C4	150'	8,000 sq. ft.	50'
TR-C3	150'	6,000 sq. ft.	40'
TRR	150'	52,272 sq. ft.	75'

\*With changes recommended by Housing Policy Committee on June 26.





Lots meet basic size requirements under proposal\* for "backyard lot" creation

\*With changes recommended by Housing Policy Committee on June 26.

# OF MADIC

#### Simplify small/medium-sized downtown development process



- Raises thresholds for conditional use review like other mixed-use areas
- More permitted uses to make Downtown development more predictable
- Design standards in zoning code continue to apply, processes for review by Urban Design Commission remain

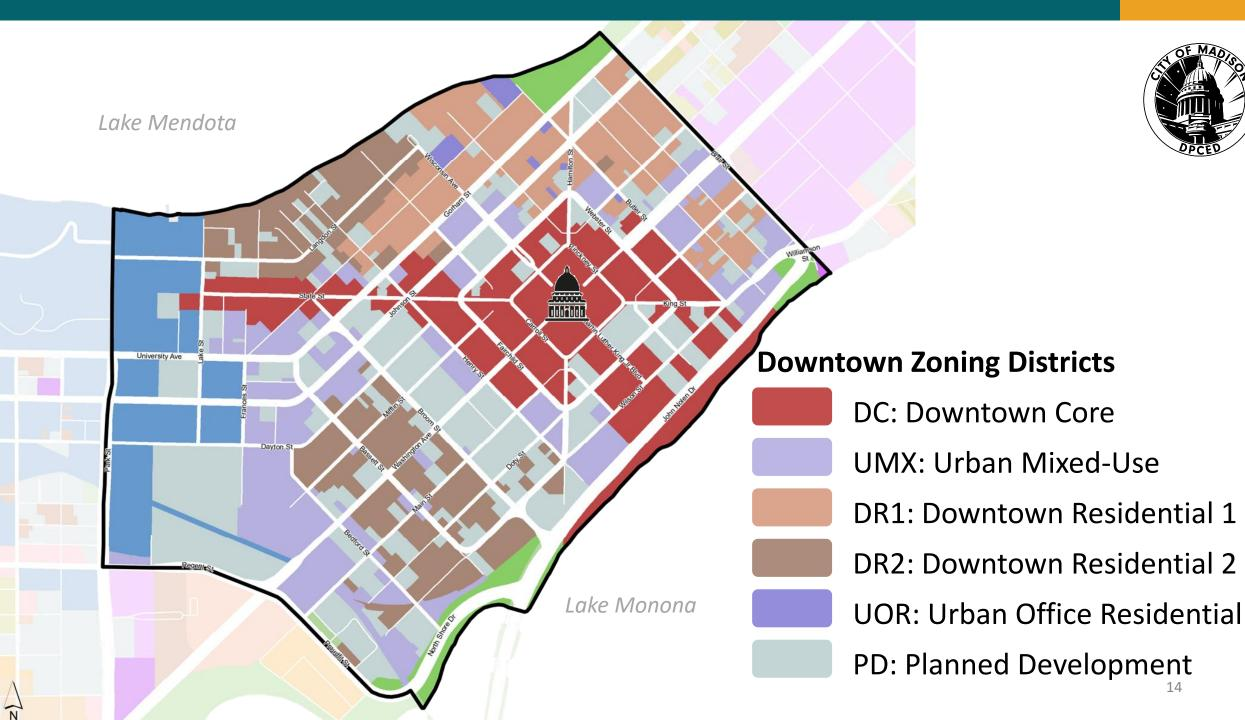


#### **Permitted Uses**

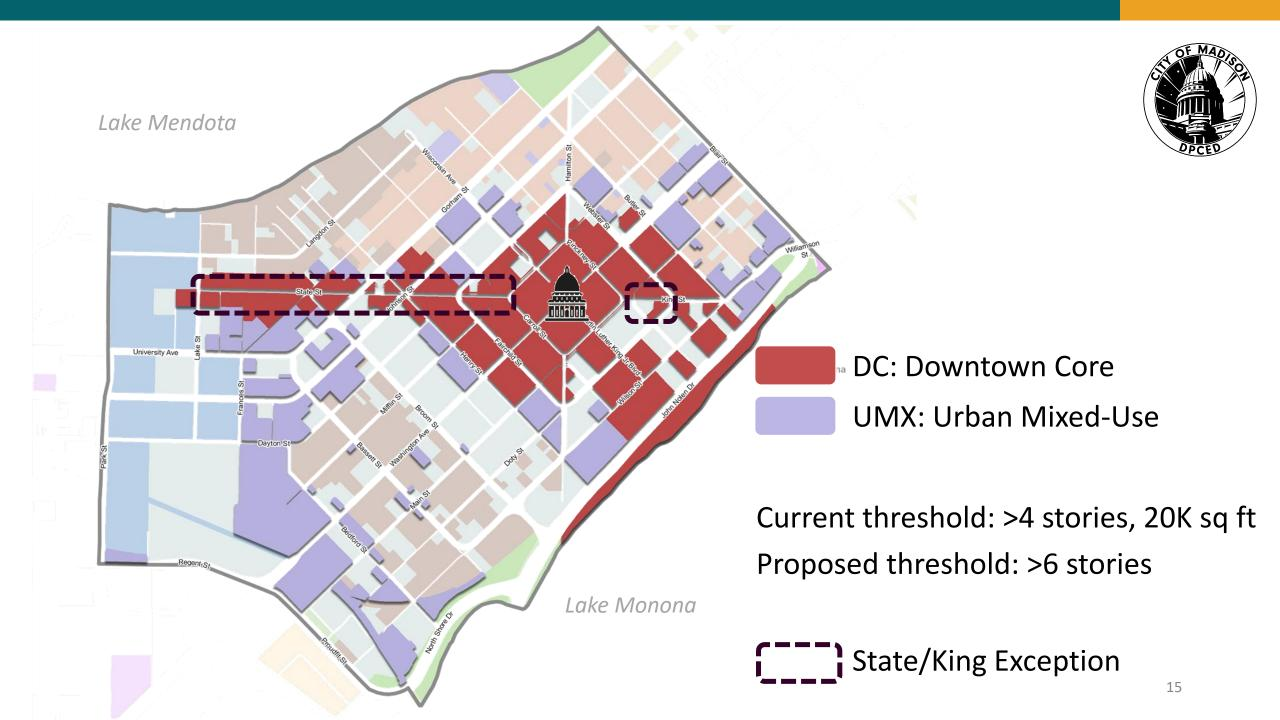
- Allowed "by right"
- Reviewed administratively to make sure all ordinances are met
- Landmarks Commission / Urban Design Commission review when relevant

#### **Conditional Uses**

- Allowed when standards are met
- Reviewed by Plan Commission with Public Hearing, Landmarks & Urban Design Commission when relevant
- Reviewed administratively to make sure ordinances and special conditions of approval are met

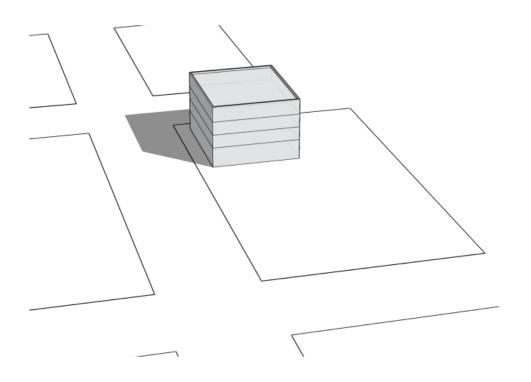






#### **<u>Current</u>** max size/height as permitted use:

- 20,000 sq ft total
- 4 stories



Example building mass that could be a permitted use in UMX zone today.

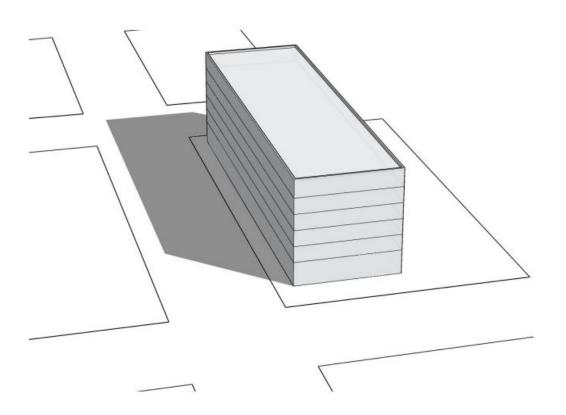




520 E Washington Ave. is a real-world example of a building below this threshold.

#### **Proposed** max height as permitted use:

• 6 stories



Example building mass that could be a permitted use in DC & UMX with this change.

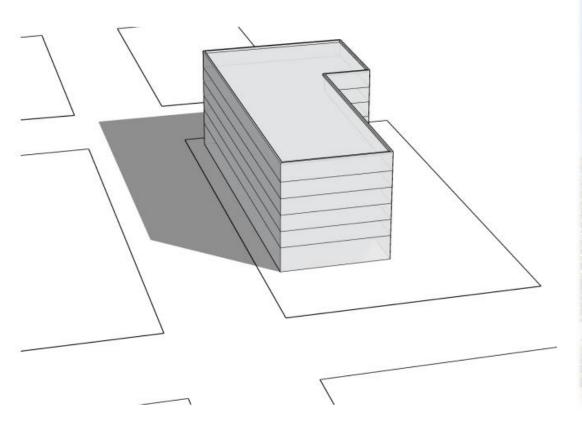




316 E Wilson St. is a real-world example of a building that this change would enable as a permitted use.

#### **Proposed** max height as permitted use:

• 6 stories



Example building mass that could be a permitted use in DC & UMX with this change.

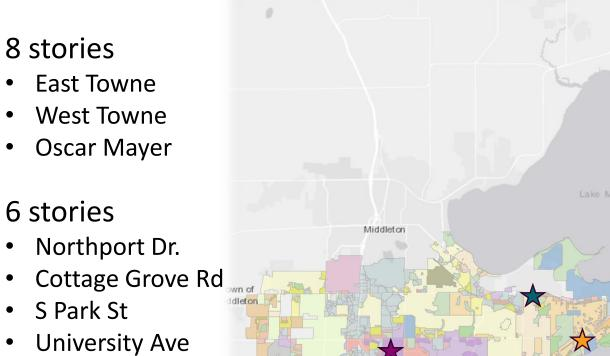


27 N Webster St. is a real-world example of a building that this change would enable as a permitted use.



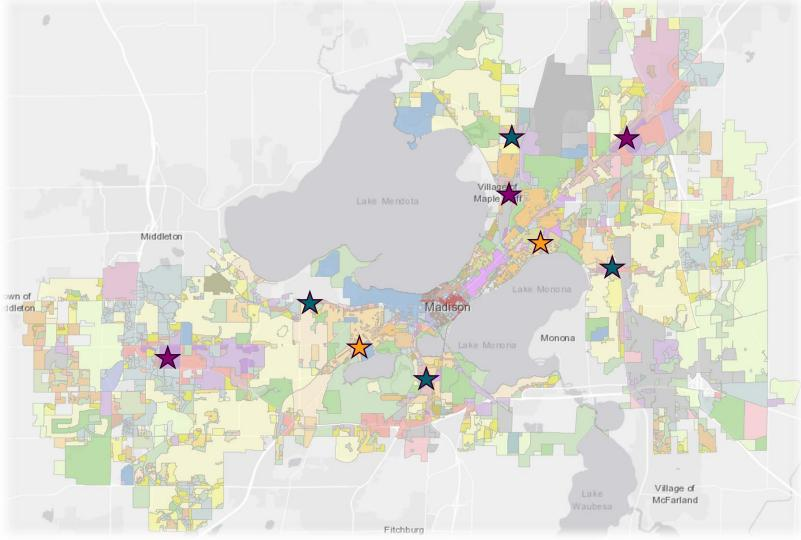
#### Conditional Use Thresholds Outside of Downtown







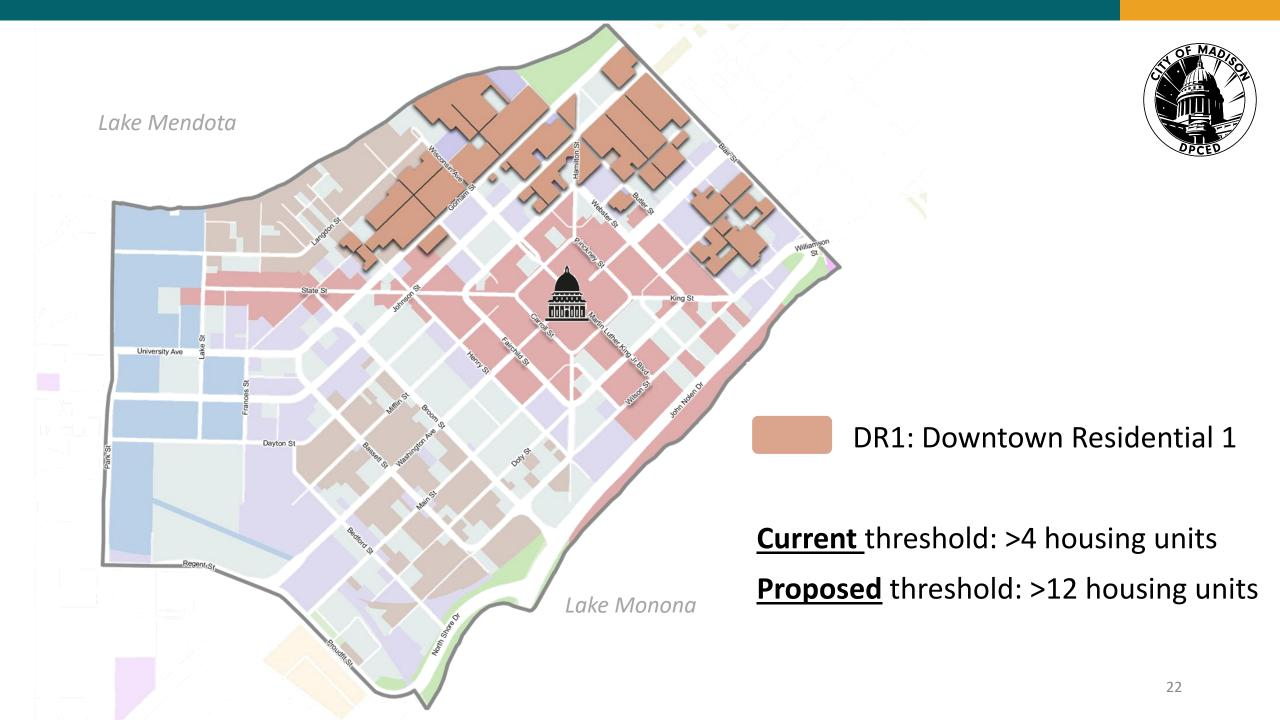
- 4 stories Atwood Ave
- Monroe St ullet

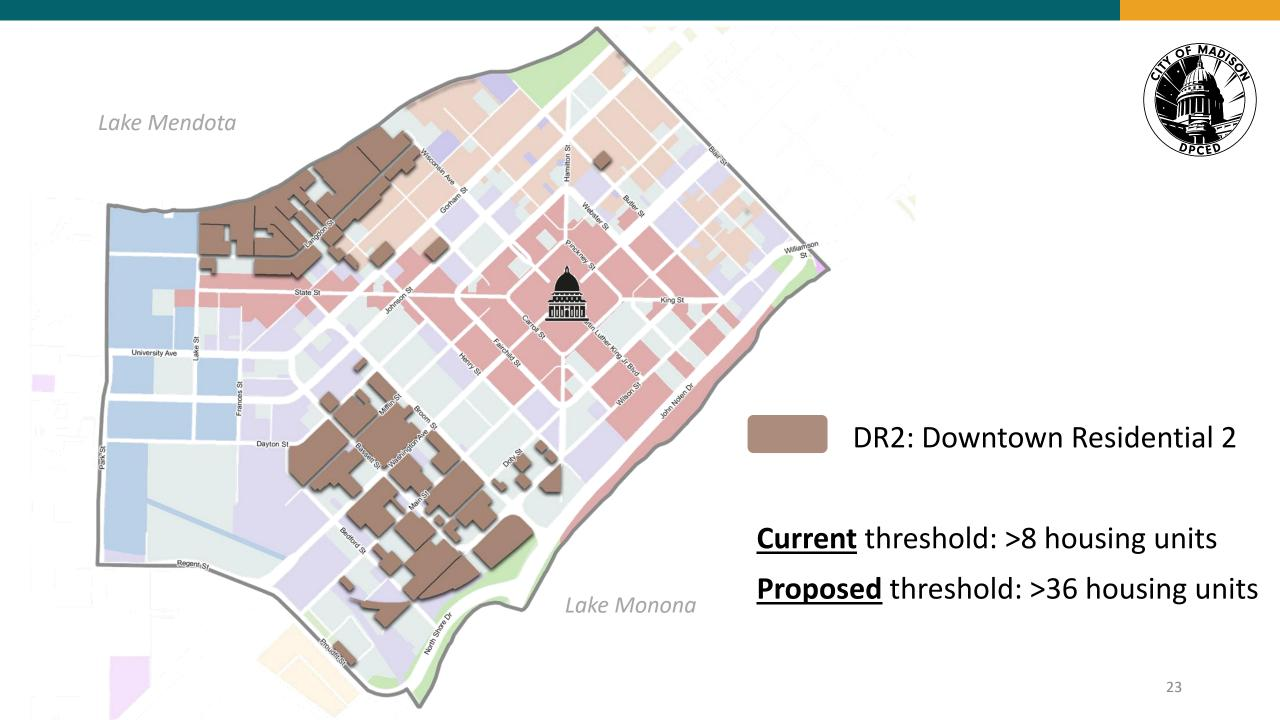




Based on recent development activity, Conditional Use review still likely for most (re)development in DC & UMX zones.

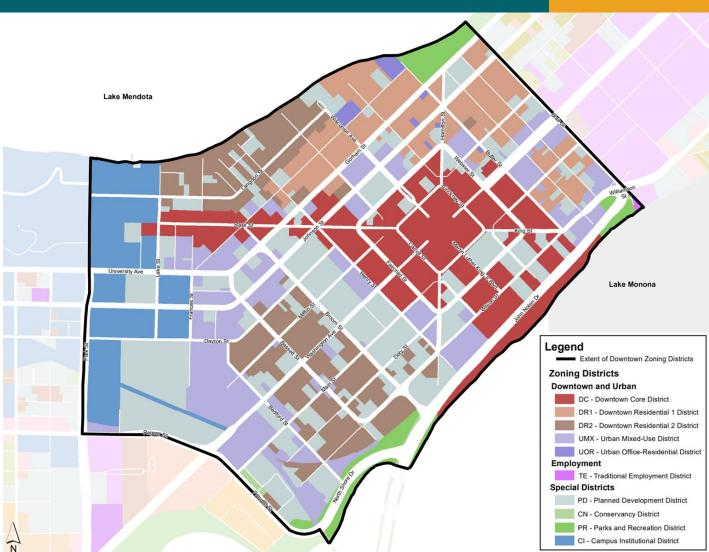






## **Design Review**

- Downtown zoning districts include design standards that are applicable to permitted and conditional uses, administered by Zoning staff
- All projects within DC and UMX zones are also reviewed by UDC based on Downtown Urban Design Guidelines:
  - If a Permitted Use: UDC issues approval
  - If a Conditional Use: UDC provides advisory recommendation to PC
- In DR1 and DR2 zones, design standards in zoning apply; UDC reviews only if requested
- No proposed change, though some additional projects could become permitted uses





## Landmarks Review



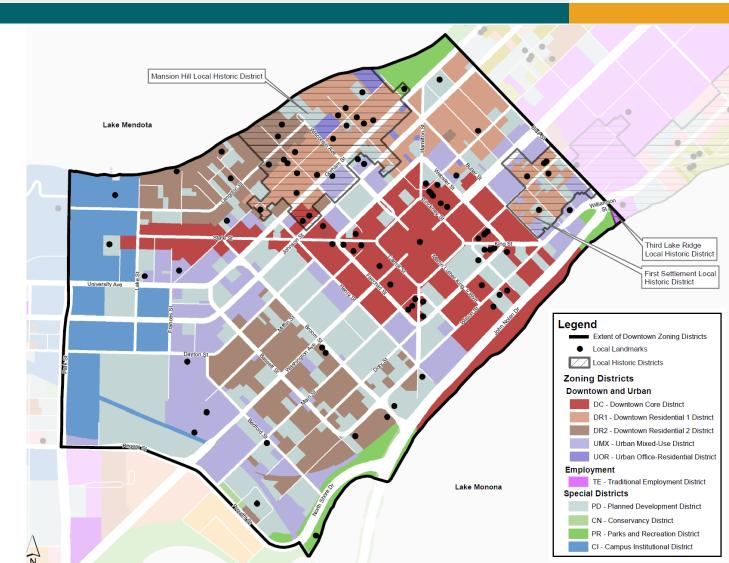
#### **Certificate of Approval**

- Required for properties with a local landmark designation and/or within a locally-designated historic district, for Permitted or Conditional Uses.
- Landmarks Commission reviews and issues approval per standards of MGO 41, Subchapter F.

#### **Advisory Recommendations**

 Applies to development adjacent to a landmark site when PC or UDC reviews

No proposed change, though some additional projects could become permitted uses.



#### **Previous BCC Recommendations**



Housing Policy Committee Monday, June 26, 4:30 pm (In Person - Madison Municipal Building Rm 215)

Community Information Meeting Wednesday, July 2, 6:00 pm (Virtual – Zoom)

> Plan Commission Monday, July 7, 5:30 pm (Virtual – Zoom)



Common Council

Tuesday, July 15, 5:30 pm (Hybrid – City County Building Rm 201 or Zoom)



### **Questions & Discussion**



City Council July 15, 2025