



### SITE MAP

### SHEET INDEX

- C1 COVER, SITE DEMOLITION PLAN
- C2 SITE PLAN
- C3 GRADING & UTILITY PLAN
- L1 LANDSCAPE PLAN
- LANDSCAPE PLANTING IMAGES
- A1 FLOOR PLANS
- A2 BUILDING ELEVATIONS
- A3 BUILDING MATERIALS & DETAILS
- **EXISTING HOUSE PHOTOS**
- SM2 URBAN CONTEXT PHOTOS
- SM3 AREA MAP
- SM4 URBAN CONTEXT SECTIONS
- SM5 SHADOW STUDY
- SM6 GROUND USEABLE OPEN SPACE

REV. 1/7/13 12/27/12

APARTMENT BUILDING

FERCH ARCHITECTURE 2704 GREGORY STREET, MADISON WI 608-238-6900





#### SITE STATISTICS

SITE ACREAGE: 8,400 sq. ft. (0.19 acres)

UNITS/ACRE: 21.05

GROUND USEABLE OPEN SPACE:

2,211 sq. ft.

210 sq. ft.

PORCH & DECK AREA OPEN SPACE:

PARKING PROVIDED: 4 STALLS

BIKE PARKING PROVIDED: 4 STALLS

SITE AREA:

BUILDING FOOTPRINT 2,109 sq. ft. 25.1%
PAVEMENT & SIDEWALKS 2,466 sq. ft. 29.4%
PERVIOUS AREA 3,825 sq. ft. 45.5%

LEGAL DESCRIPTION:

Legal Description of Unplatted lands of Record: Document No. 4746045

Part of Southeast Quarter of the Northeast Quarter (SE 1/4 NE 1/4) of Section 21, Township 7 North, Range Nine (9) East, in the City of Madison described as follows: Beginning at the quarter post between Section 21 and 22, running thence West on the quarter line and in the center of the public Highway 381 feet to the point of beginning, thence continuing west along said quarter line 70 feet; thence North at right angles with the quarter line 158 1/2 feet; thence East 70 feet; thence South 158 1/2 feet to the point of beginning.

#### Measured Description:

Commencing at the East 1/4 Corner of Section 21, T7N, R9E, as marked by a Brass Cap City of Madison Monument, thence N 89°34′51" W, along the South line of the SE 1/4 of the NE 1/4 of said Section 21, 450.32 feet; thence N 00°35′06" E, along the Easterly right-of-way line of Ash Street extended, 31.63 feet to a point at the intersection of the Northerly right-of-way line of Regent Street and the Easterly right-of-way line of Ash Street, said point being the Point of Beginning of this description; thence N 00°35′06" E, along the Easterly right-of-way line of Ash Street, 120.51 feet; thence S 89°32′58" E, 70.00 feet; thence S 00°35′06" W, 120.51 feet; thence N 89°32′58" W, 70.00 feet to the point of beginning; 
This description contains 8,436 square feet, or 0.19 acres.

#### **BUILDING STATISTICS**

(4) 2 BEDROOM APARTMENTS = 8 BEDROOMS TOTAL

NUMBER OF STORIES (ABOVE GRADE): 2

**BUILDING HEIGHT: 27'** 

**CONSTRUCTION TYPE: 5A** 

AUTOMATIC SPRINKER SYSTEM PER NFPA 13R

BUILDING AREA:

LOWER LEVEL 2,088 sq. ft.

1ST 2,109 sq. ft.

2ND 2,114 sq.ft.

TOTAL 6,311 sq. ft.

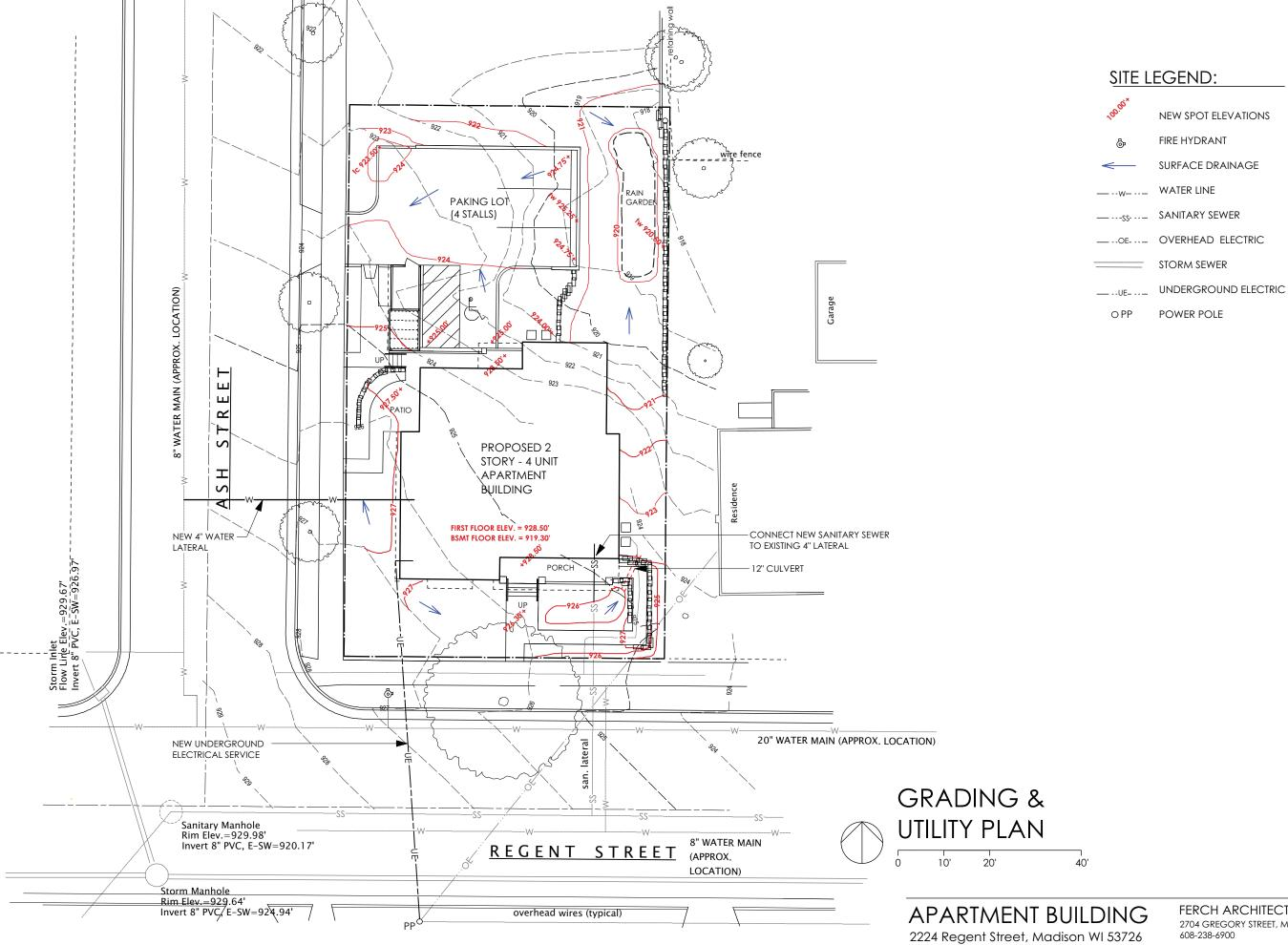


REV. 1/7/13 12/27/12

APARTMENT BUILDING
2224 Regent Street, Madison WI 53726

FERCH ARCHITECTURE
2704 GREGORY STREET, MADISON WI

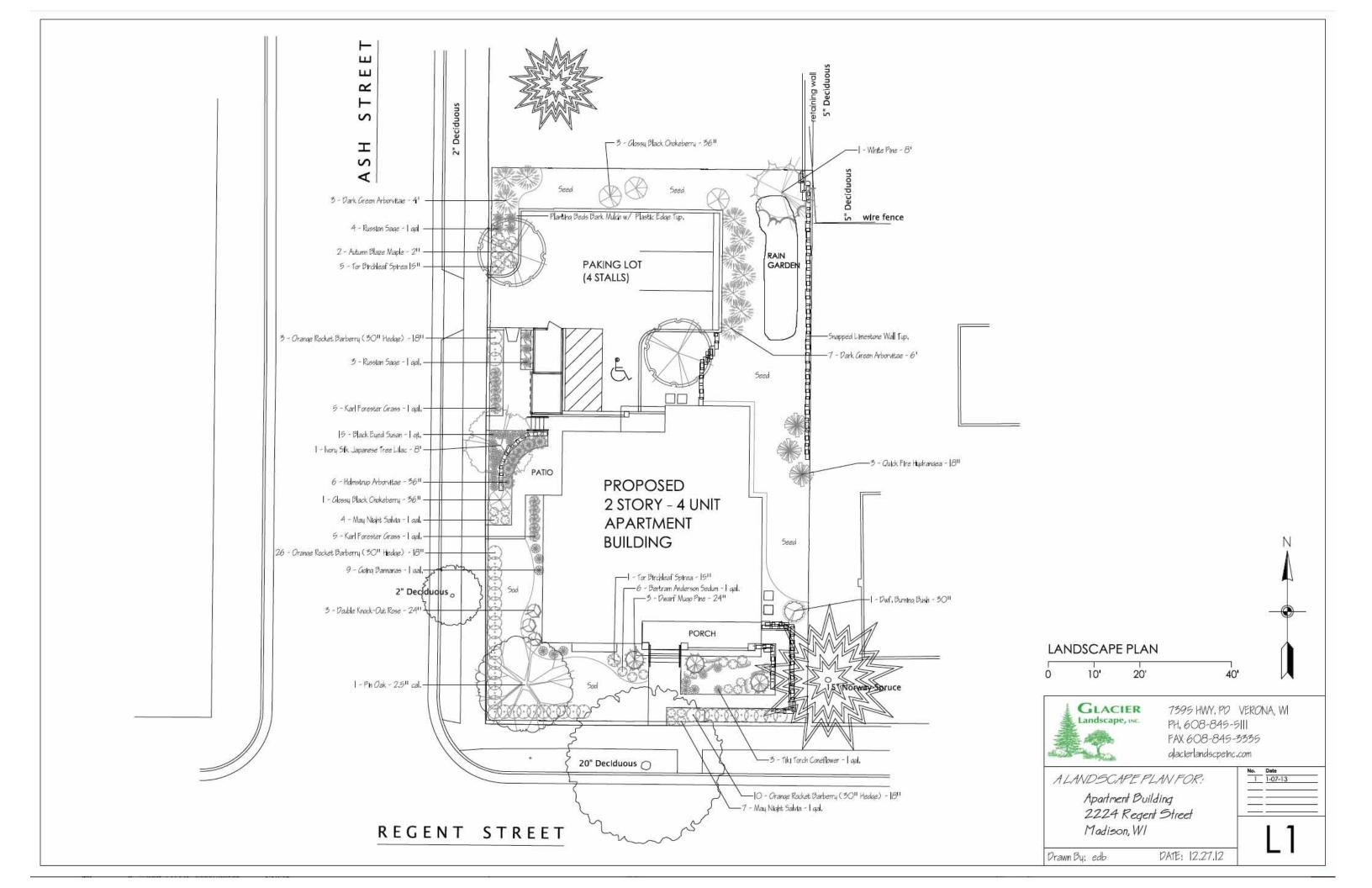
2/04 GREGORY STREE 608-238-6900 C2




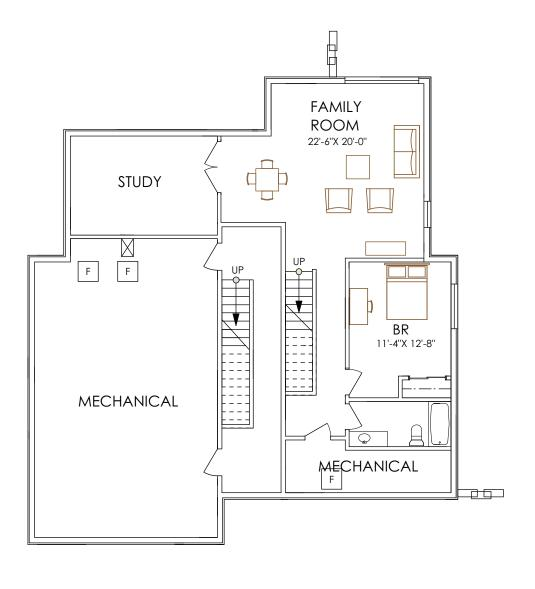
REV. 1/7/13 12/27/12

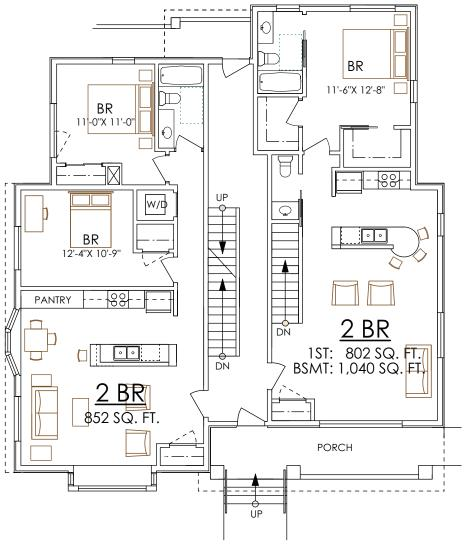
FERCH ARCHITECTURE 2704 GREGORY STREET, MADISON WI

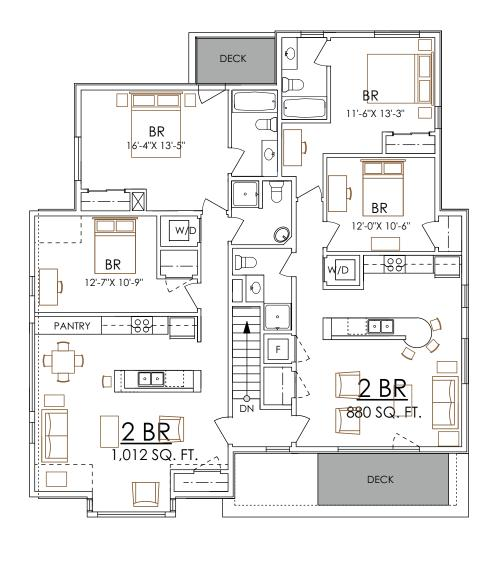
























REV. 1/7/13 12/27/12



SIMULATED
DIVIDED LITE CLAD
WINDOWS
PAINTED WOOD —
FASCIA



REAR ELEVATION ASH STREET ELEVATION



ASPHALT SHINGLES

CEDAR SHAKES

DECORATIVE —

METAL RAILING

VENEER STONE —

6" CUT STONE —

BAND

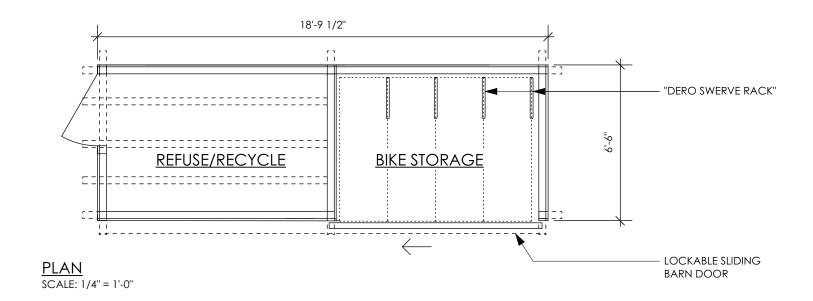


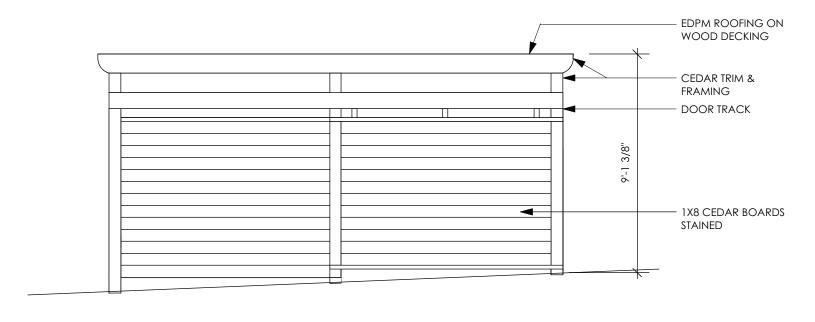
REGENT STREET ELEVATION

EAST SIDE ELEVATION

1/7/13 12/27/12

# BIKE STORAGE & REFUSE/RECYLE ENCLOSURE





### ELEVATION SCALE: 1/4" = 1'-0"

# **EXTERIOR MATERIALS**



DIMENSION SHINGLES



"LP SMARTSIDE" CEDAR SHAKES




STONE VENEER

12/27/12

APARTMENT BUILDING
2224 Regent Street, Madison WI 53726

FERCH ARCHITECTURE 2704 GREGORY STREET, MADISON WI 608-238-6900 **A**3







2ND FLOOR (7'-0" CEILING)



KITCHEN



2ND FLOOR BATHROOM (ONLY BATHROOM IN THE HOUSE)



FRONT & WEST ELEVATION



REAR ELEVATION

12/27/12








NORTH SIDE OF REGENT STREET SOUTH SIDE OF REGENT STREET



ASH STREET LOOKING WEST









REGENT STREET LOOKING EAST

ASH STREET LOOKING EAST



AREA MAP

NO SCALE

FRONT YARD BLOCK AVERAGING

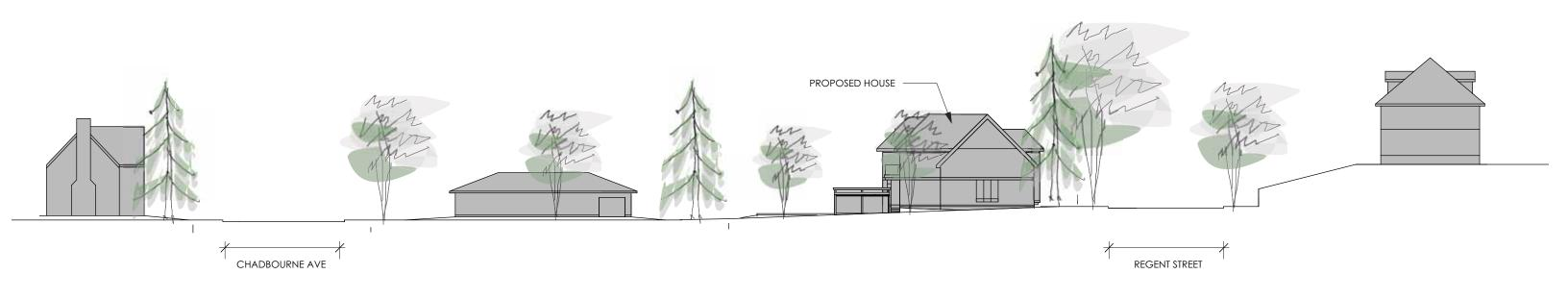
13'-9" 13'-11" 23'-11" 20'-1" 10'-5" 8'-10" 90'-11" / 6 = 15'-2"

APARTMENT BUILDING

FERCH ARCHITECTURE 2704 GREGORY STREET, MADISON WI 608-238-6900



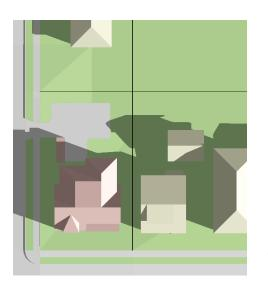
12/27/12



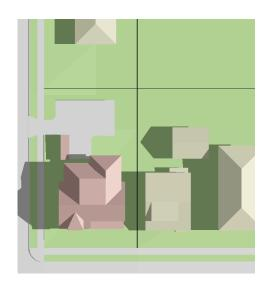
**ASH STREET ELEVATION** 



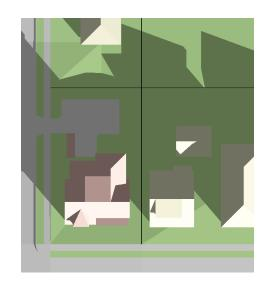
REGENT STREET ELEVATION



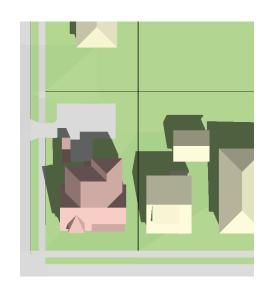
March 21st & Sept. 21st 9:00 am



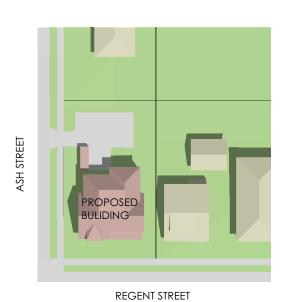
June 21st 9:00 am




Dec. 21st 10:00 am



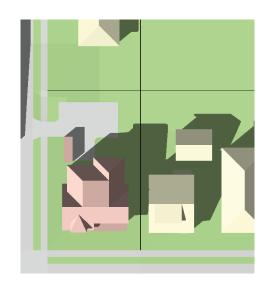
March 21st & Sept. 21st 12:00 pm




June 21st 12:00 pm



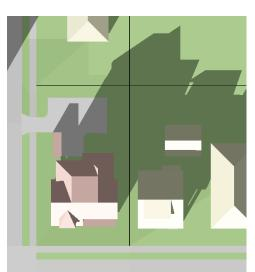
Dec. 21st 12:00 pm



March 21st & Sept. 21st 5:00 pm



June 21st 5:00 pm



Dec. 21st 3:00 pm

12/27/12

