

DISCLAIMER

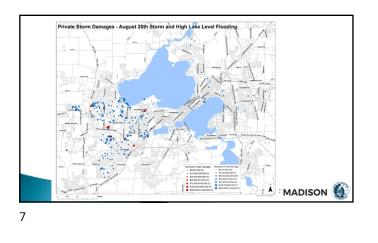
THE INTENT OF THE FLOOD ZONE MAPS ARE TO ASSIST INDIVIDUALS IN QUICKLY FINDING GENERAL FLOOD ZONE INFORMATION FOR THE INCORPORATED AND UNINCORPORATED AREAS OF THE CITY OF MADISON. FLOOD ZONE MAPS DO NOT NECESSARILY IDENTIFY ALL AREAS SUBJECT TO FLOODING. THE CITY OF MADISON PROVIDES THE MAPS AS AN ADVISORY TOOL FOR FLOOD HAZARD AWARENESS. INDIVIDUALS SHOULD NOT USE FLOOD ZONE MAPS AS THEIR PRIMARY RESOURCE FOR MAKING OFFICIAL FLOOD ZONE DETERMINATIONS FOR INSURANCE, LENDING, OR OTHER RELATED PURPOSES. THIS IS NOT AN OFFICIAL FLOOD MAP.

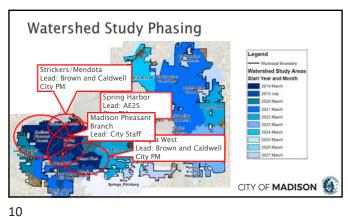
THE CITY OF MADISON ASSUMES NO LIABILITY FOR ANY ERRORS, OMISSIONS, INACCURACIES, COMPLETENESS OR USEFULNESS OF THE INFORMATION PROVIDED REGARDLESS OF THE CAUSE OR FOR ANY DECISION MADE, ACTION TAKEN, OR ACTION NOT TAKEN BY THE USER IN RELIANCE UPON ANY OF THE MAPS OR INFORMATION PROVIDED.






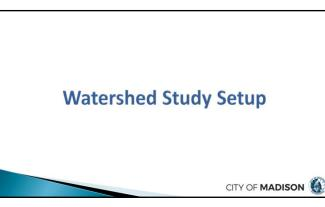
2.2 Lauren Striegl History of Madison Watershed Study






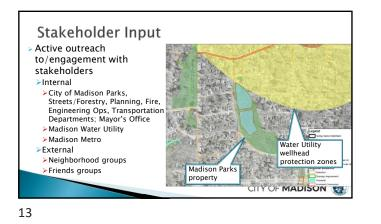
City Response to Aug 20, 2018
Soal: improvement to flood mitigation planning approach
Systematic
Systematic
Standardized
Equitable
Result: Watershed Study Program
Evaluate existing flooding potential throughout City on a watershed scale
Develop solutions that work together
Engage traditionally-quieter stakeholders through new engagement process

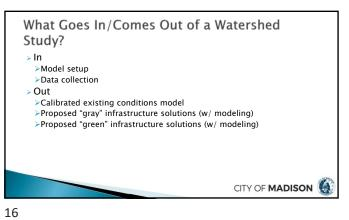




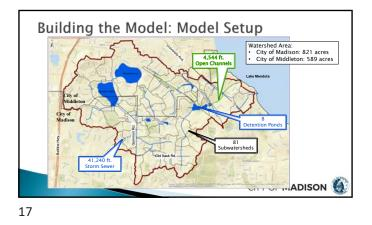


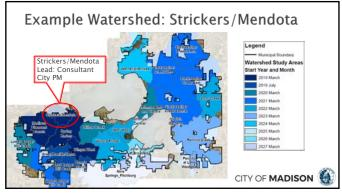
8

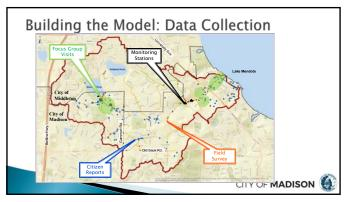





Watershed Study Process and Deliverables (Phase 1)





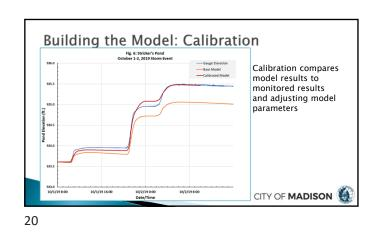


2.2 Lauren Striegl History of Madison Watershed Study



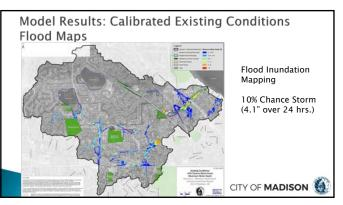


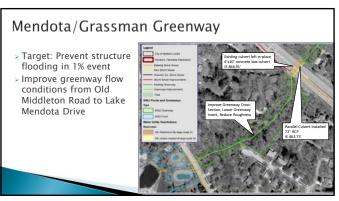
22













2.2 Lauren Striegl History of Madison Watershed Study

