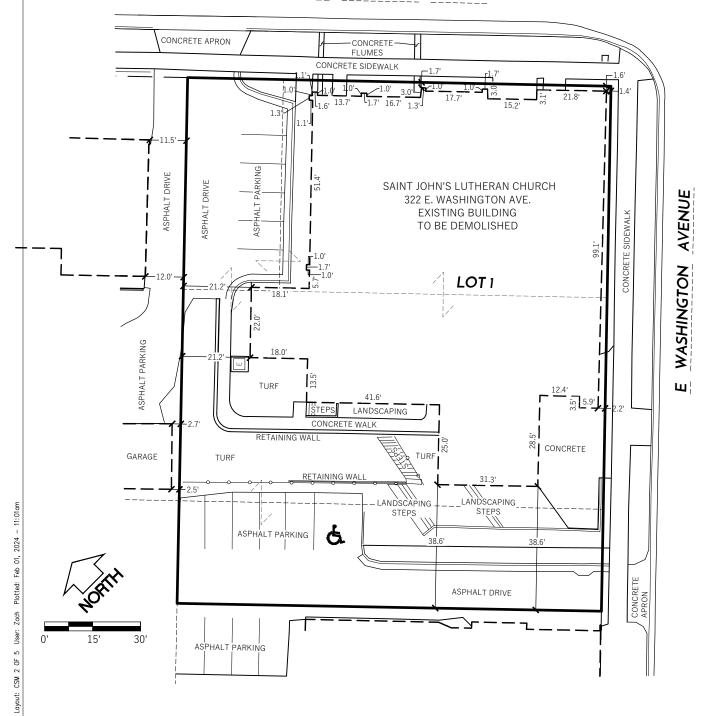


## CERTIFIED SURVEY MAP NO.

ALL OF LOTS 5-6, AND PART OF LOT 7, OF BLOCK 112, ORIGINAL PRICHETTE PLAT OF MADISON - ALSO KNOWN AS - PLAT OF MADISON THE CAPITOL OF WISCONSIN, RECORDED IN VOLUME A OF PLATS ON PAGE 3 AS DOCUMENT NO. 102, DANE COUNTY REGISTRY, LOCATED IN THE SOUTHWEST QUARTER OF THE SOUTHWEST QUARTER OF SECTION 13, TOWNSHIP 07 NORTH, RANGE 09 EAST, ALL IN THE CITY OF MADISON, DANE COUNTY, WISCONSIN.

## EXISTING IMPROVEMENTS DETAIL

## N HANCOCK STREET



# LEGEND

CSM BOUNDARY
RIGHT-OF-WAY LINE
SPLIT RAIL FENCE/RAILING
EXISTING BUILDING/STRUCTURE
PLATTED LINE
RECORDED INFORMATION

RECORDED INFORMATION
PER PRITCHETTE PLAT
UNLESS NOTED

#### NOTES:

- THIS PARCEL IS SUBJECT TO ALL EASEMENTS AND AGREEMENTS, BOTH RECORDED AND UNRECORDED.
- 2. SEE SHEET 3 OF 5 FOR FURTHER DETAILS ON EASEMENTS.



WYSER

PREPARED BY:

300 EAST FRONT STREET MOUNT HOREB, WI 53572 www.wyserengineering.com PREPARED FOR:

MRB HOLDINGS, LLC 10. E DOTY STREET, SUITE 300 MADISON, WI 53703 SURVEYED BY: MAL/DZ
DRAWN BY: ZMR

DRAWN BY: ZMR PROJECT NO: APPROVED BY: ZMR SHEET NO:

220925

2 of 5

VOL. \_\_\_\_\_PAGE \_\_\_\_\_

DOC. NO. \_\_\_\_\_

C.S.M. NO. \_\_\_\_\_

File: W:\2022\220925\_PLI - St. Johns Lutheran

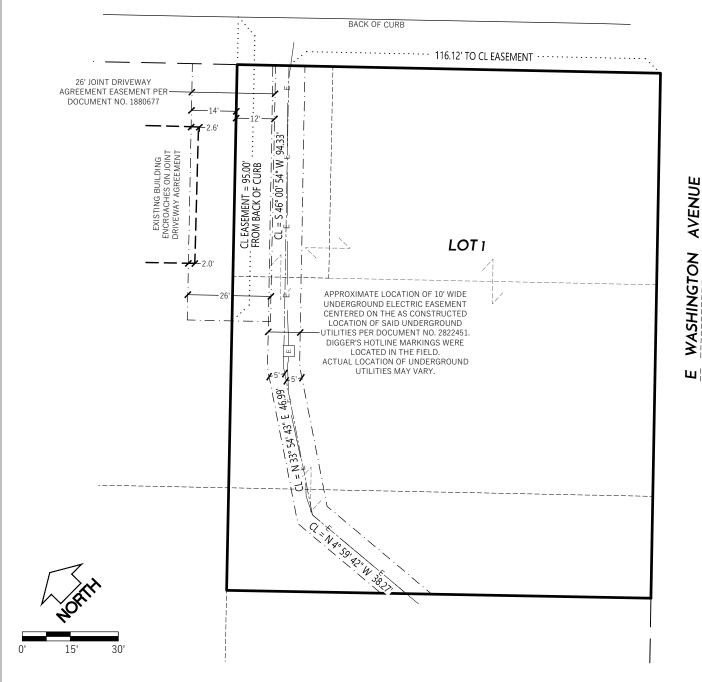
Madison\DWG\22-0925\_CSM.dwg

Church,

ALL OF LOTS 5-6, AND PART OF LOT 7, OF BLOCK 112, ORIGINAL PRICHETTE PLAT OF MADISON - ALSO KNOWN AS - PLAT OF MADISON THE CAPITOL OF WISCONSIN, RECORDED IN VOLUME A OF PLATS ON PAGE 3 AS DOCUMENT NO. 102, DANE COUNTY REGISTRY, LOCATED IN THE SOUTHWEST QUARTER OF THE SOUTHWEST QUARTER OF SECTION 13, TOWNSHIP 07 NORTH, RANGE 09 EAST, ALL IN THE CITY OF MADISON, DANE COUNTY, WISCONSIN.

### EXISTING EASEMENTS DETAIL

# N HANCOCK STREET



# LEGEND

CSM BOUNDARY

RIGHT-OF-WAY LINESPLIT RAIL FENCE/RAILING


EXISTING BUILDING/STRUCTURE

--- PLATTED LINE

RECORDED INFORMATION
PER RECORDED EASEMENT
DOCUMENT UNLESS NOTED

## NOTES:

 THIS PARCEL IS SUBJECT TO ALL EASEMENTS AND AGREEMENTS, BOTH RECORDED AND UNRECORDED.



WYSER engineering

PREPARED BY:

300 EAST FRONT STREET MOUNT HOREB, WI 53572 www.wyserengineering.com PREPARED FOR:

MRB HOLDINGS, LLC 10. E DOTY STREET, SUITE 300 MADISON, WI 53703 SURVEYED BY: MAL/DZ

DRAWN BY: ZMR
APPROVED BY: ZMR

PROJECT NO: 220925 SHEET NO: 3 of 5 VOL. \_\_\_\_\_PAGE \_\_\_\_\_

DOC. NO. \_\_\_\_\_

C.S.M. NO. \_\_\_\_

File: W: \2022\220925\_PLI - St. Johns Lutheran Church, Madison\DWC\22-0925\_CSM.dwg Layout; CSM 3 OF 5 User: Zach Plotted: Feb 01, 2024 - 11:03am

### CERTIFIED SURVEY MAP NO.

ALL OF LOTS 5-6, AND PART OF LOT 7, OF BLOCK 112, ORIGINAL PRICHETTE PLAT OF MADISON - ALSO KNOWN AS - PLAT OF MADISON THE CAPITOL OF WISCONSIN, RECORDED IN VOLUME A OF PLATS ON PAGE 3 AS DOCUMENT NO. 102, DANE COUNTY REGISTRY, LOCATED IN THE SOUTHWEST QUARTER OF THE SOUTHWEST QUARTER OF SECTION 13, TOWNSHIP 07 NORTH, RANGE 09 EAST, ALL IN THE CITY OF MADISON, DANE COUNTY, WISCONSIN.

#### LEGAL DESCRIPTION

A CONSOLIDATION OF ALL OF LOTS 5, 6 AND A PART OF LOT 7, BLOCK 112, ORIGINAL PRICHETTE PLAT OF MADISON - ALSO KNOWN AS - PLAT OF MADISON THE CAPITOL OF WISCONSIN, RECORDED IN VOLUME A OF PLATS ON PAGE 3 AS DOCUMENT NO. 102, DANE COUNTY REGISTRY, LOCATED IN THE SOUTHWEST QUARTER OF THE SOUTHWEST QUARTER OF SECTION 13, TOWNSHIP 07 NORTH, RANGE 09 EAST, ALL IN THE CITY OF MADISON, DANE COUNTY, WISCONSIN, MORE PARTICULARLY DESCRIBED AS FOLLOWS:

COMMENCING AT THE TRUE CORNER LOCATION OF THE SOUTHWEST CORNER OF AFORESAID SECTION 13; THENCE ALONG THE SOUTH LINE OF THE SOUTHWEST QUARTER OF SAID SECTION 13, SOUTH 88 DEGREES 52 MINUTES 35 SECONDS EAST, 507.14 FEET TO THE MEANDER CORNER FOR AFORESAID SOUTHWEST CORNER OF SAID SECTION 13; THENCE CONTINUING ALONG SAID SOUTH LINE, SOUTH 88 DEGREES 52 MINUTES 35 SECONDS EAST, 313.29 FEET; THENCE NORTH 01 DEGREES 07 MINUTES 25 SECONDS EAST, 911.47 FEET TO A POINT ON THE NORTHWESTERLY RIGHT-OF WAY OF EAST WASHINGTON AVENUE, ALSO BEING THE SOUTHERN MOST POINT OF THE NORTHEAST 32 FEET OF AFORESAID LOT 7 AND THE POINT OF BEGINNING:


THENCE ALONG THE SOUTHWEST LINE OF SAID NORTHEAST 32 FEET OF LOT 7, NORTH 43 DEGREES 56 MINUTES 51 SECONDS WEST, 132.59 FEET TO THE WESTERN MOST CORNER OF SAID NORTHEAST 32 FEET OF LOT 7; THENCE ALONG THE NORTHWEST LINE OF SAID LOT 7 AND THEN THE NORTHWEST LINE OF AFORESAID LOTS 5 AND 6, NORTH 46 DEGREES 09 MINUTES 14 SECONDS EAST 164.34 FEET TO A POINT ON THE SOUTHWESTRLY RIGHT-OF-WAY OF NORTH HANCOCK STREET, ALSO BEING THE NORTHERN MOST CORNER OF SAID LOT 5, THENCE ALONG SAID SOUTHWESTERLY RIGHT-OF-WAY, SOUTH 43 DEGREES 49 MINUTES 11 SECONDS EAST 132.28 FEET TO THE INTERSECTION OF SAID SOUTHWESTERLY RIGHT-OF-WAY OF NORTH HANCOCK STREET AND AFORESAID NORTHWESTERLY RIGHT-OF-WAY OF EAST WASHINGTON AVENUE; THENCE ALONG SAID NORTHWESTERLY RIGHT-OF-WAY SOUTH 46 DEGREES 02 MINUTES 44 SECONDS WEST 164.04 FEET BACK TO THE POINT OF BEGINNING.

SAID PARCEL CONTAINS 21,745 SQUARE FEET OR 0.50 ACRES

#### SURVEYOR'S CERTIFICATE

I, ZACHARY M. REYNOLDS, WISCONSIN PROFESSIONAL LAND SURVEYOR S-3223, DO HEREBY CERTIFY THAT BY DIRECTION OF JOSEPH GALLINA, I HAVE SURVEYED, DIVIDED, AND MAPPED THE LANDS DESCRIBED HEREON AND THAT THE MAP IS A CORRECT REPRESENTATION IN ACCORDANCE WITH THE INFORMATION PROVIDED. I FURTHER CERTIFY THAT THIS CERTIFIED SURVEY MAP IS IN FULL COMPLIANCE WITH CHAPTER 236.34 OF THE WISCONSIN STATUTES AND THE SUBDIVISION REGULATIONS OF THE VILLAGE OF BILLE MOUNDS AND DAME COUNTY. WISCONSIN.

ZACHARY M. REYNOLDS, S-3223 WISCONSIN PROFESSIONAL LAND SURVEYOR DATE





PREPARED BY:

300 EAST FRONT STREET MOUNT HOREB, WI 53572 www.wyserengineering.com PREPARED FOR:

MRB HOLDINGS, LLC 10. E DOTY STREET, SUITE 300 MADISON, WI 53703 SURVEYED BY: MAL/DZ
DRAWN BY: ZMR

APPROVED BY: ZMR

PROJECT NO: 220925 SHEET NO: 4 of 5 VOL. \_\_\_\_\_\_PAGE \_\_\_\_\_\_

DOC. NO. \_\_\_\_\_

C.S.M. NO. \_\_\_\_

CERTIFIED SURVEY MAP NO.

ALL OF LOTS 5-6, AND PART OF LOT 7, OF BLOCK 112, ORIGINAL PRICHETTE PLAT OF MADISON - ALSO KNOWN AS - PLAT OF MADISON THE CAPITOL OF WISCONSIN, RECORDED IN VOLUME A OF PLATS ON PAGE 3 AS DOCUMENT NO. 102, DANE COUNTY REGISTRY,

2024 Feb 01, Plotted: Zach User: CSM 5 0F 5 Layout: Church, Madison\DWG\22-0925\_CSM.dwg Lutheran Johns L

300 EAST FRONT STREET MOUNT HOREB, WI 53572 www.wyserengineering.com PREPARED FOR:

MRB HOLDINGS, LLC 10. E DOTY STREET, SUITE 300 MADISON, WI 53703

SURVEYED BY: DRAWN BY:

MAL/DZ ZMR APPROVED BY: ZMR

PROJECT NO: 220925 SHEET NO: 5 of 5

COUNTY, WISCONSIN M AS DOCUMENT# OF CERTIFIED SURVEY IN VOL. \_\_\_ MAPS ON PAGE(S) KRISTI CHLEBOWSKI, REGISTER OF DEEDS