
Plan Commission – October 24, 2022



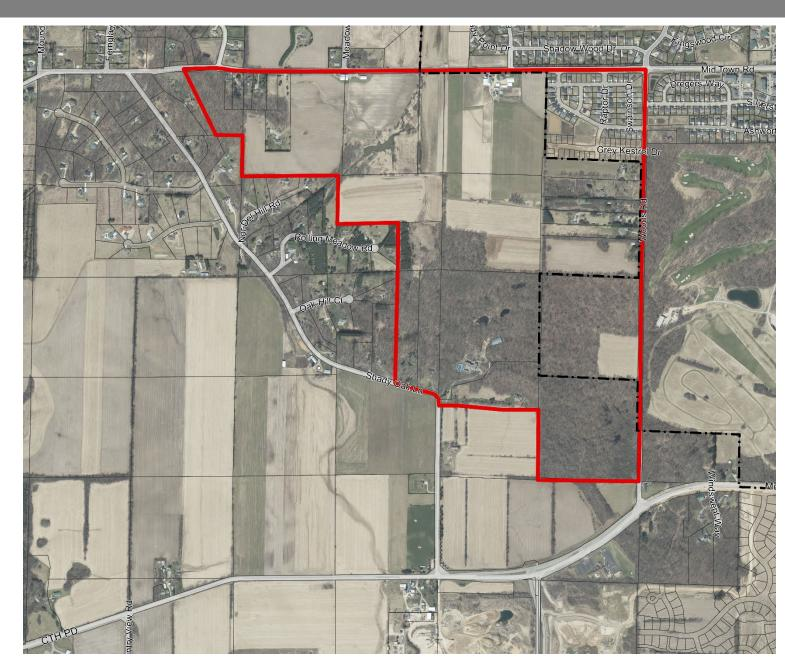
Agenda

- Background Information
- Draft Plan Recommendations
- Summary of Feedback
- Project Timeline
- Questions/Discussion



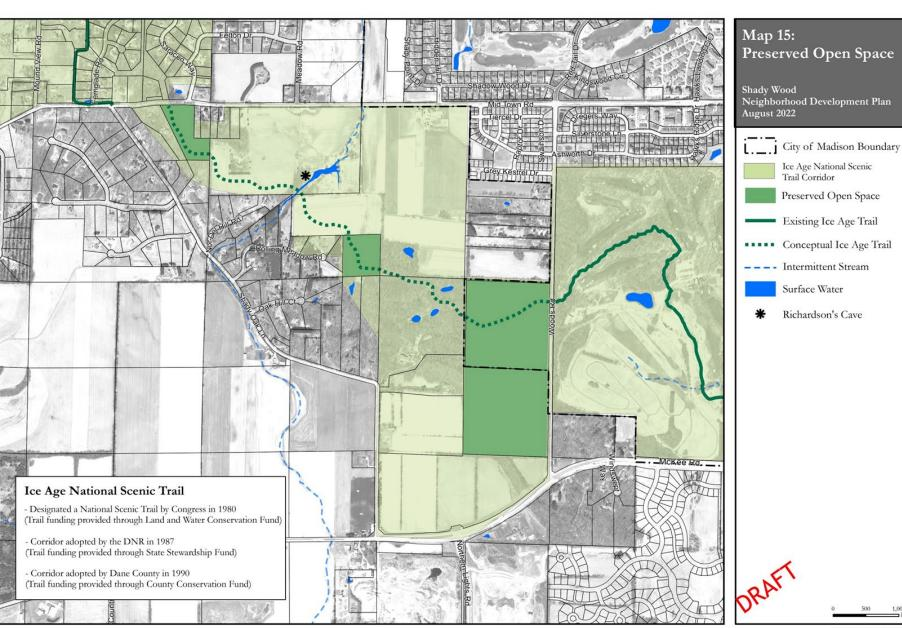
Background

- Approximately 425 acres
- Mid-Town Rd boundary on the north and Woods Rd on east
- Madison Metropolitan School District & Verona Area School District
- Ice Age Trail is planned to run through this area



Ice Age National **Scenic Trail**

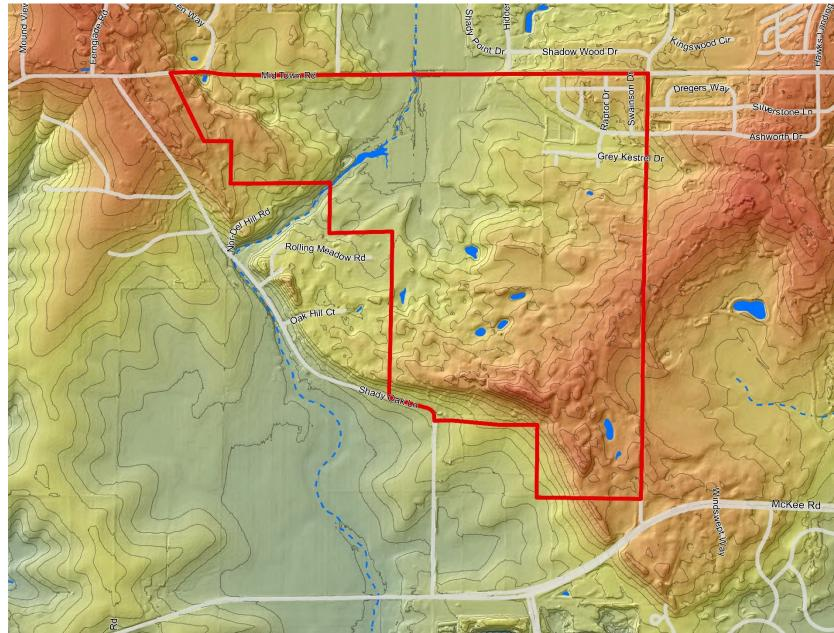
- Authorized in 1980 as a National Scenic Trail by Congress
- The 1,100-mile trail follows the farthest southern extent of the most recent glacial advance
- One of eight National Scenic Trails within the US



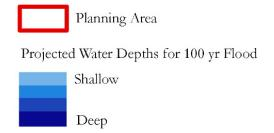
Environmental Features

- Topography
 - Rolling Hills
 - Steep Slopes





Storm Inundation



Lower Badger Mill Creek
Sub-Watershed Boundary

Existing Dwelling Units

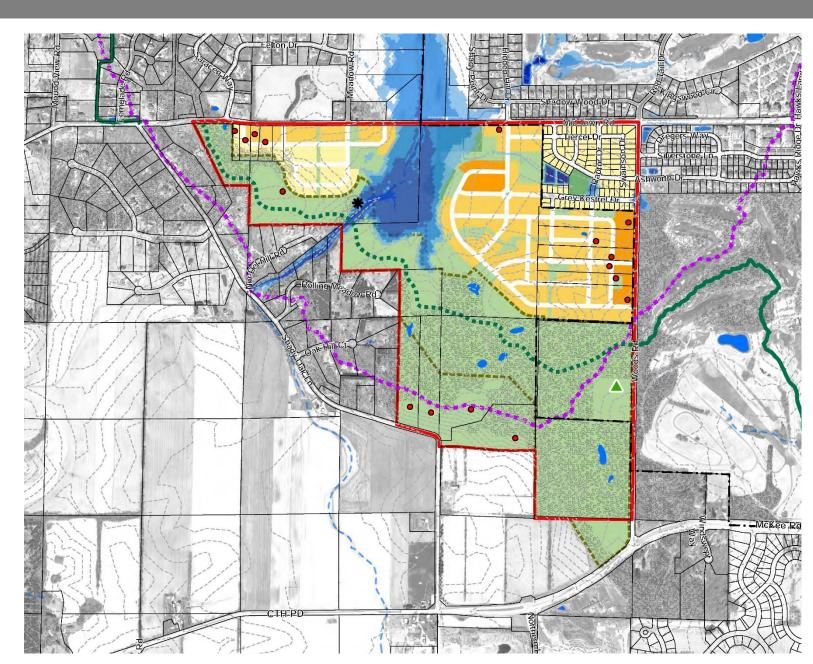
* Richardson's Cave

▲ Conceptual Ice Age Trail Trailhead

Existing Ice Age Trail

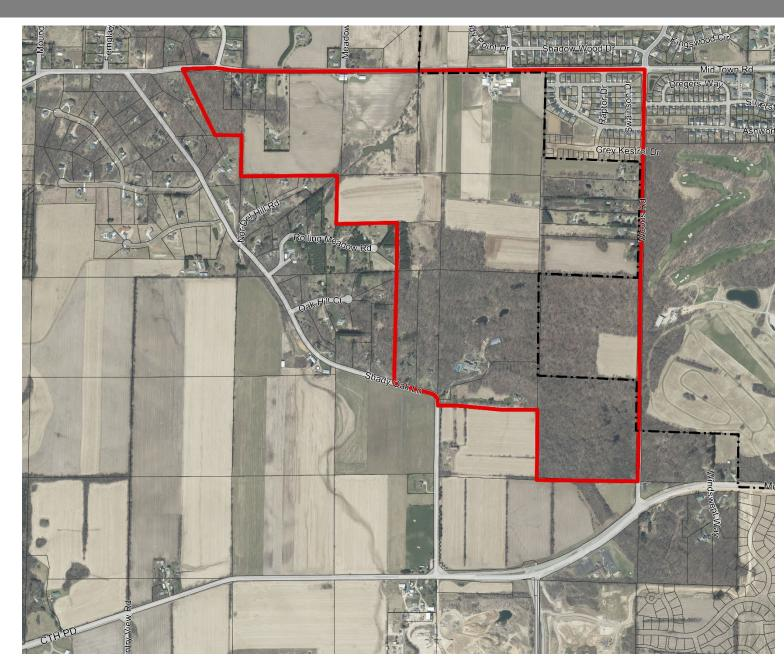
Conceptual Ice Age Trail

----- 10' Contours



Draft Plan addresses:

- Land uses and housing types
- Transportation
 - Street layout, pedestrian and bicycle facilities
- Parks, Ice Age Trail Corridor
- Potential stormwater management, drainage locations
- Public utilities and services
- Sustainability

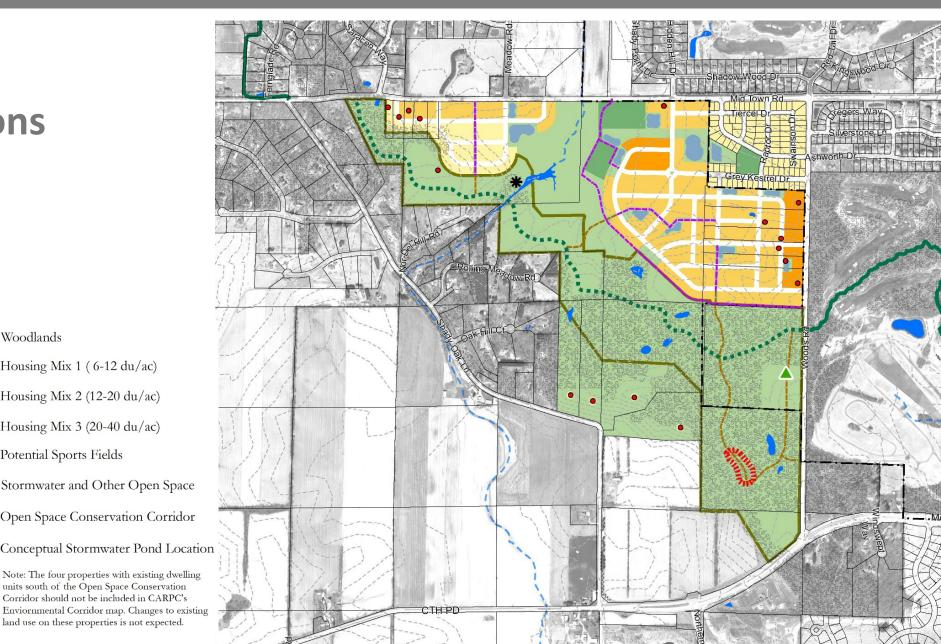


land use on these properties is not expected.

Draft Land Use Recommendations



Intermittent Stream



Housing Mix 1

- Single Family, four units, townhomes, duplexes
- Building Height 1-2 Stories
- 6 − 12 du/acre. Previously up to 8 du/acre.





Housing Mix 2

- Single family, four units, townhomes, duplexes, small multi-family
- Building Height 1-3 Stories
- 12 20 du/acre. Previously 8 12 du/acre.





Housing Mix 3

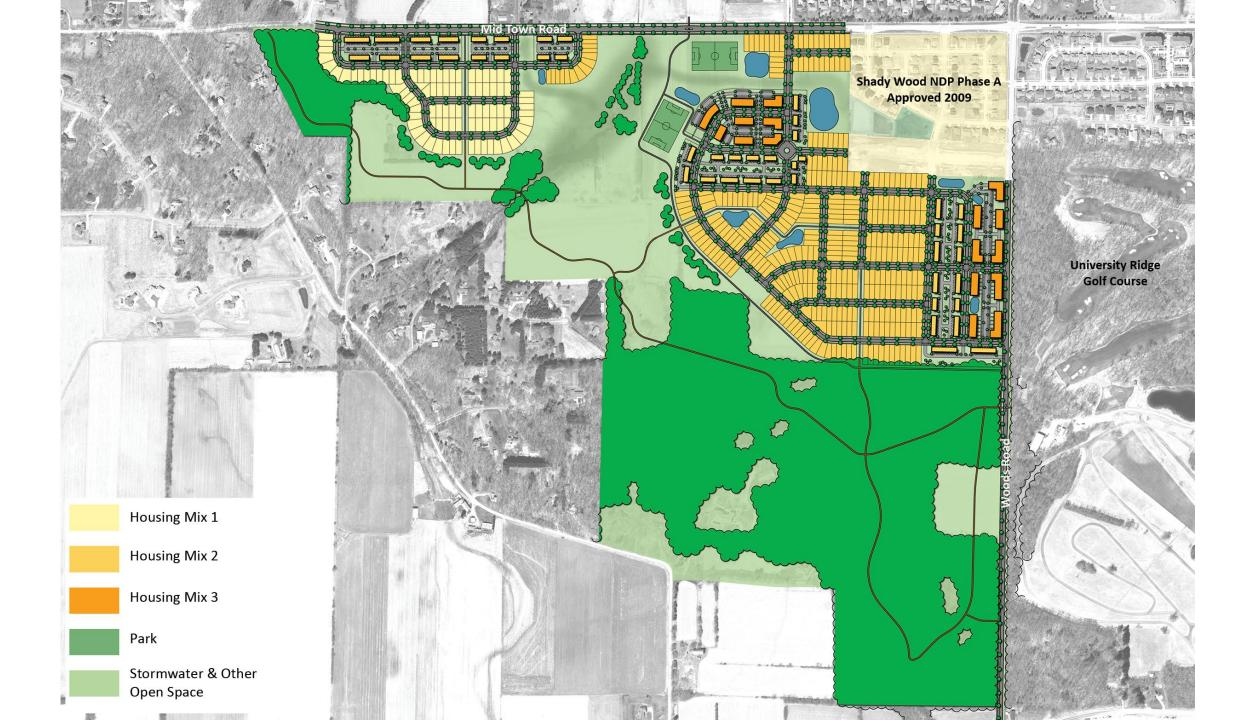
- Townhomes, duplexes, four units, multifamily
- Building Height 2-4 Stories
- 20 40 du/acre











Draft Transportation Recommendations

Pedestrian and Bicycle Facilities

Updated Map



--- Proposed Shared-Use Path

--- Proposed Pedestrian Path

Existing On-Street Bicycle Facility

- Proposed On-Street Bicycle Facility

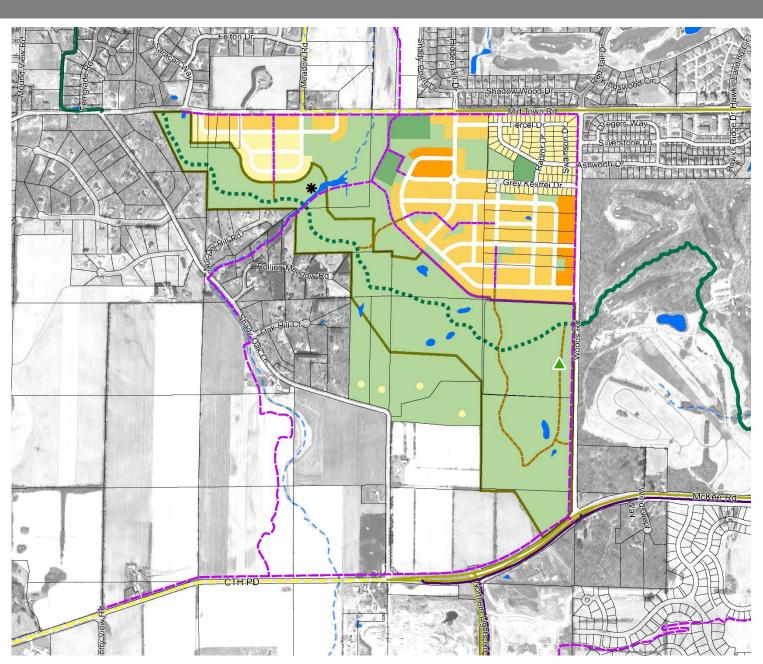
Existing Ice Age Trail

Conceptual Ice Age Ti "

Trailhead

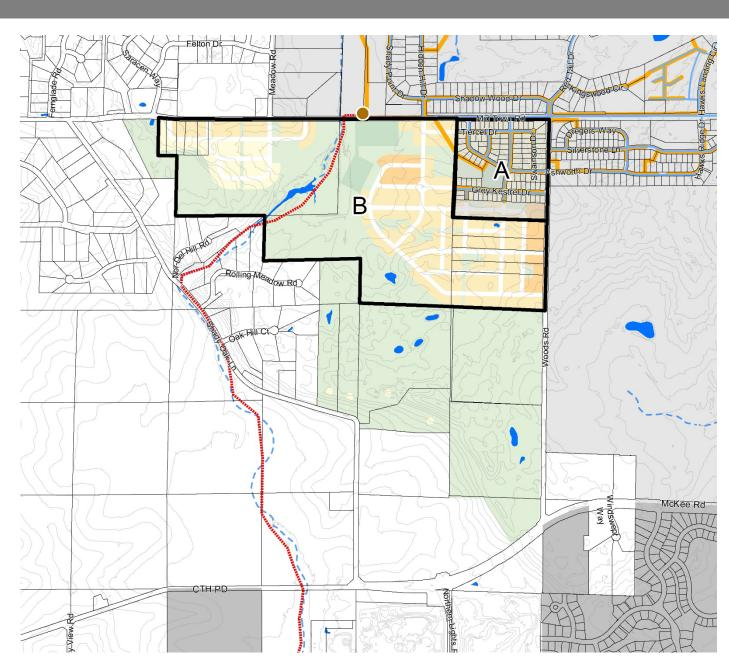
* Richardson's Cave

Open Space Conservation Corridor



Draft Phasing and Utilities





Summary of Public Feedback:

- Strong support for Ice Age National Scenic Trail corridor
- Support for future study of speed limit on Woods Road and concerns about increased traffic impacts on safety
- Concerns about stormwater management and future impacts on groundwater/private wells
- Suggestion to convert existing cleared lands in open space corridor back to woodlands
- Questions about boundary agreements with neighboring municipalities
- Questions and comments about addressing light pollution
- Concerns about placing multifamily housing in the neighborhood
- Suggestion to add commercial uses within walking distance

Project Timeline*

- Transportation Policy and Planning Board Update October 10, 2022
- Plan Commission Update October 24, 2022
- Complete full draft of text/maps November 2022
- Introduce Draft Plan to Common Council November 22, 2022
- Review by various City committees November and December (likely TPPB,
 BPC, PC)
- Common Council review and potential adoption Early 2023

^{*}Schedule subject to change

Questions for Plan Commission:

- 1. Do you agree with the changes in minimum density for Housing Mix 1 and Housing Mix 2?
 - Housing Mix 1: previously up to 8 du/acre. We are proposing between 6 − 12 du/acre.
 - Housing Mix 2:previously 8 20 du/acre. We are proposing between 12 20 du/acre.
- 2. Do you agree with limiting Housing Mix 1 to only the area in the northwestern part of the planning area?
- 3. Do you agree with the locations recommended for Housing Mix 3?