
Transportation Planning and Policy Board - October 10, 2022



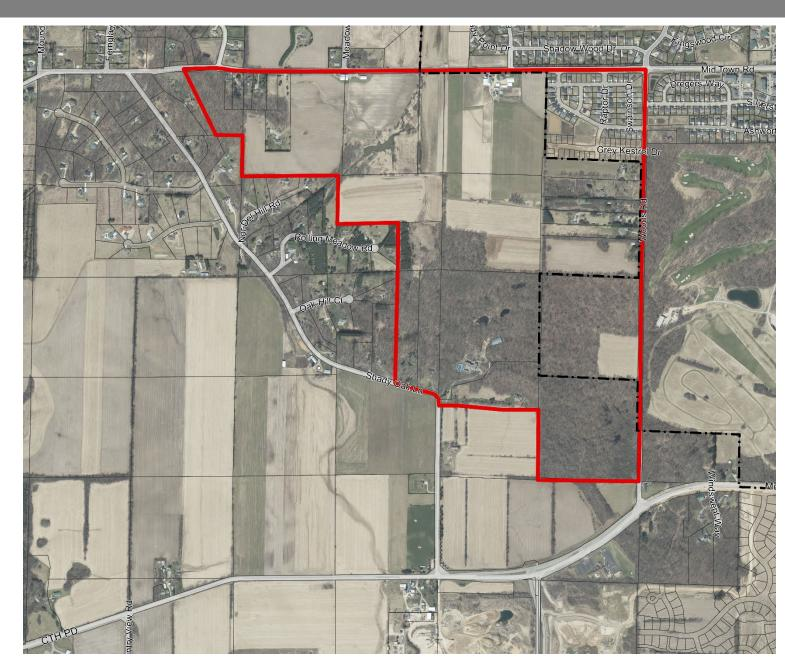
Agenda

- Background Information
- Draft Plan Recommendations
- Project Timeline
- Questions/Discussion



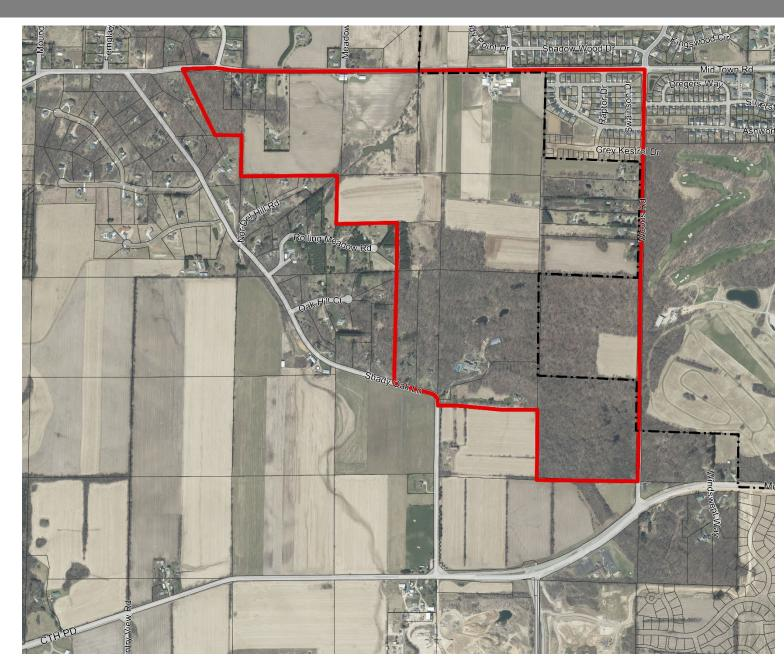
Background

- Approximately 425 acres
- Mid-Town Rd boundary on the north and Woods Rd on east
- Ice Age Trail is planned to run through this area
- Madison Metropolitan School District & Verona Area School District



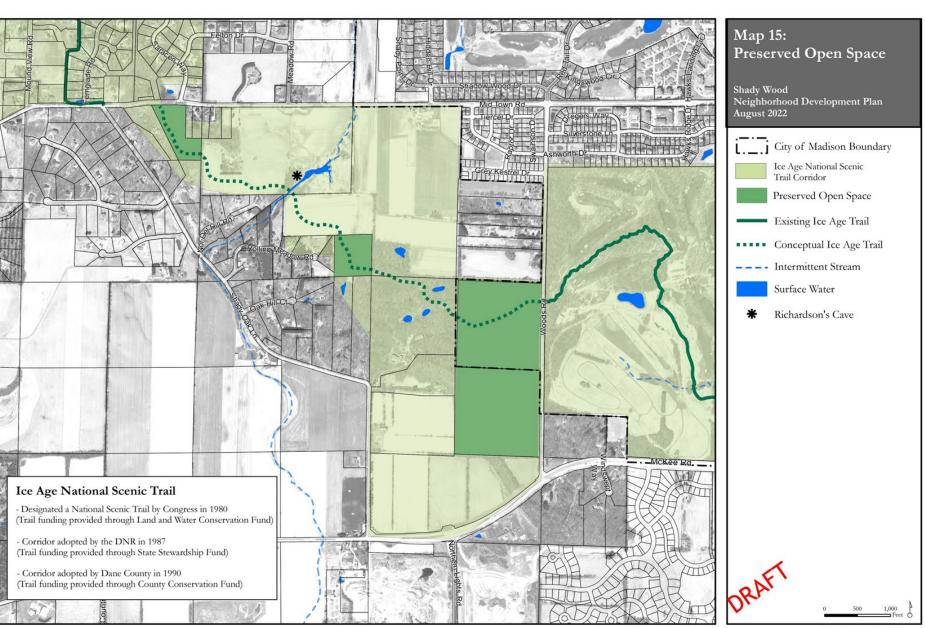
Draft Plan addresses:

- Land uses and housing types
- Transportation
 - Street layout, pedestrian and bicycle facilities
- Parks, Ice Age Trail Corridor
- Potential stormwater management, drainage locations
- Public utilities and services
- Sustainability



Ice Age National Scenic Trail


- Authorized in 1980 as a National Scenic Trail by Congress
- The 1,100-mile trail follows the farthest southern extent of the most recent glacial advance
- One of eight National Scenic Trails within the US



Draft Land Use Recommendations




- Existing Dwelling Units
- Richardson's Cave
- Conceptual Ice Age Trail Trailhead
- Existing Ice Age Trail
- Conceptual Ice Age Trail
- Proposed Shared-Use Paths
- Pedestrian Path
- 10' Contours
- Surface Water
- Intermittent Stream

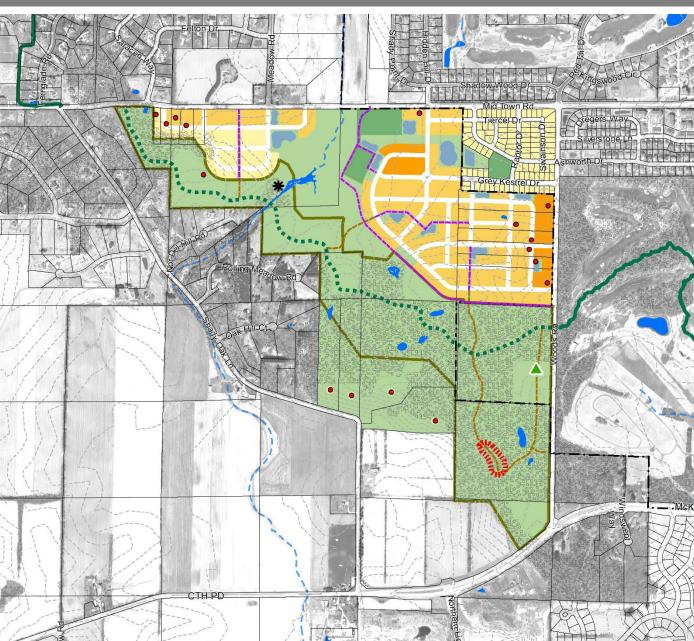


units south of the Open Space Conservation

Corridor should not be included in CARPC's

land use on these properties is not expected.



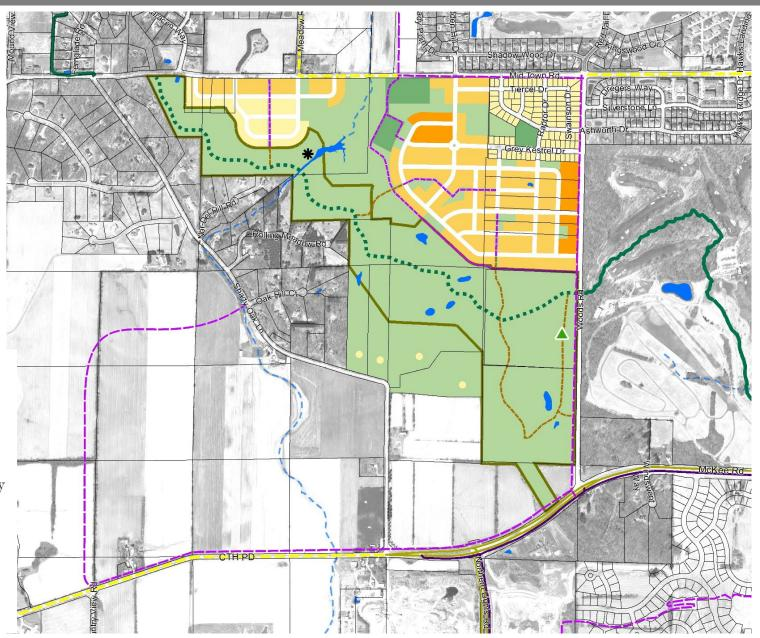


Draft Transportation Recommendations

Pedestrian and Bicycle Facilities



Richardson's Cave



Draft Transportation Recommendations

Mid-Town Road

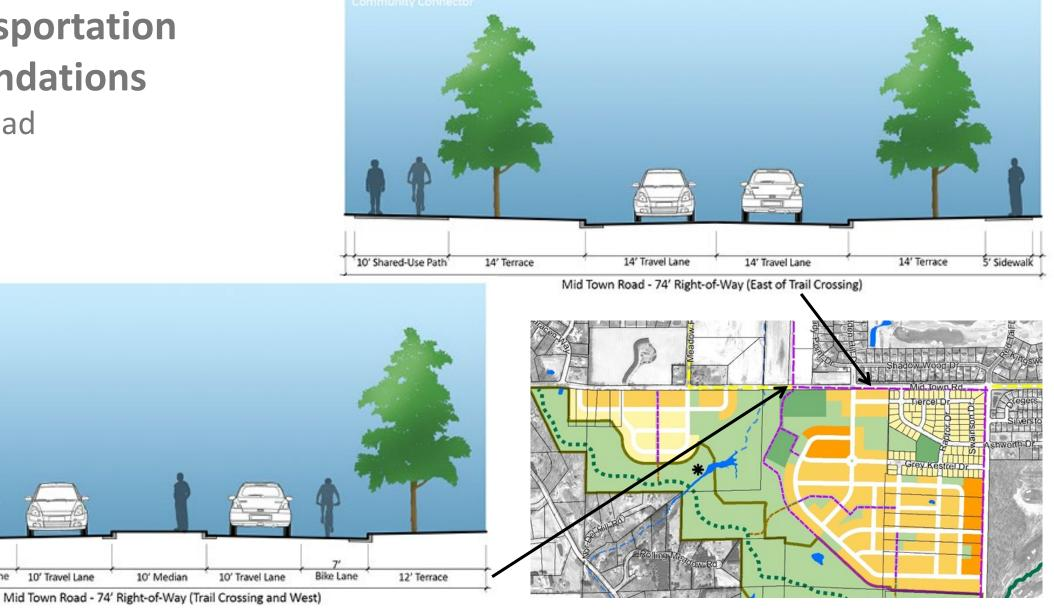
5' Sidewalk

11' Terrace

Bike Lane

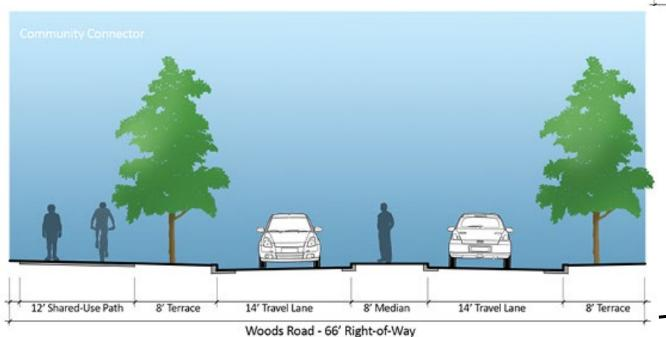
10' Travel Lane

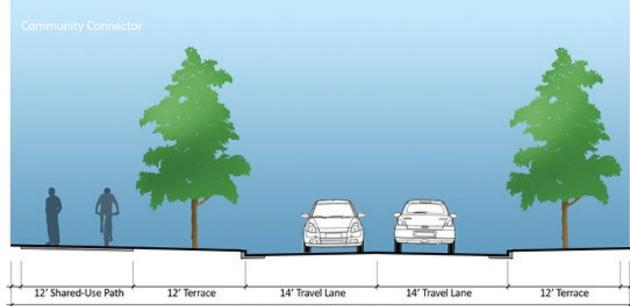
10' Median



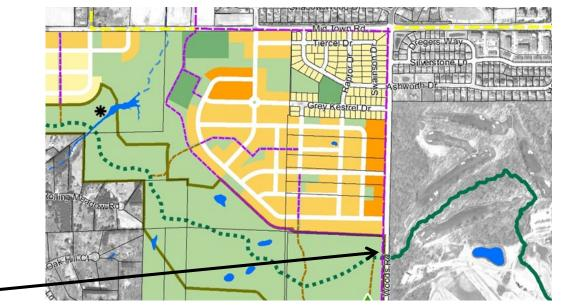
Draft Transportation Recommendations

Woods Road





Woods Road - 66' Right-of-Way



Project Timeline*

- Transportation Policy and Planning Board Update October 10, 2022
- Plan Commission Update November 7, 2022
- Complete full draft of text/maps November 2022
- Introduce Draft Plan to Common Council November 22, 2022
- Review by various City committees November and December (likely TPPB, BPC, PC)
- Common Council review and potential adoption Early 2023

^{*}Schedule subject to change

Seeking feedback from TPPB on the following:

- 1. Proposed bike and shared-use path network.
- 2. Proposed street cross-sections for the arterial and collector streets (Mid-Town Rd and Woods Rd).