

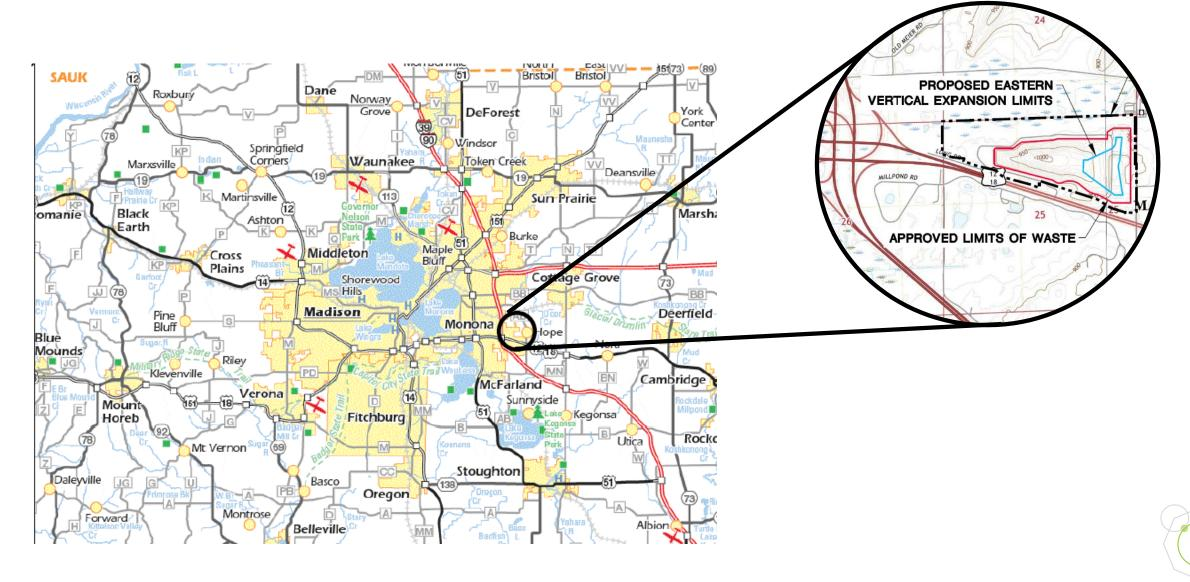
Eastern Vertical Expansion


Dane County Landfill Site No. 2 7102 US Hwy 12 & 18, Madison





Dane County Landfill Site No. 2

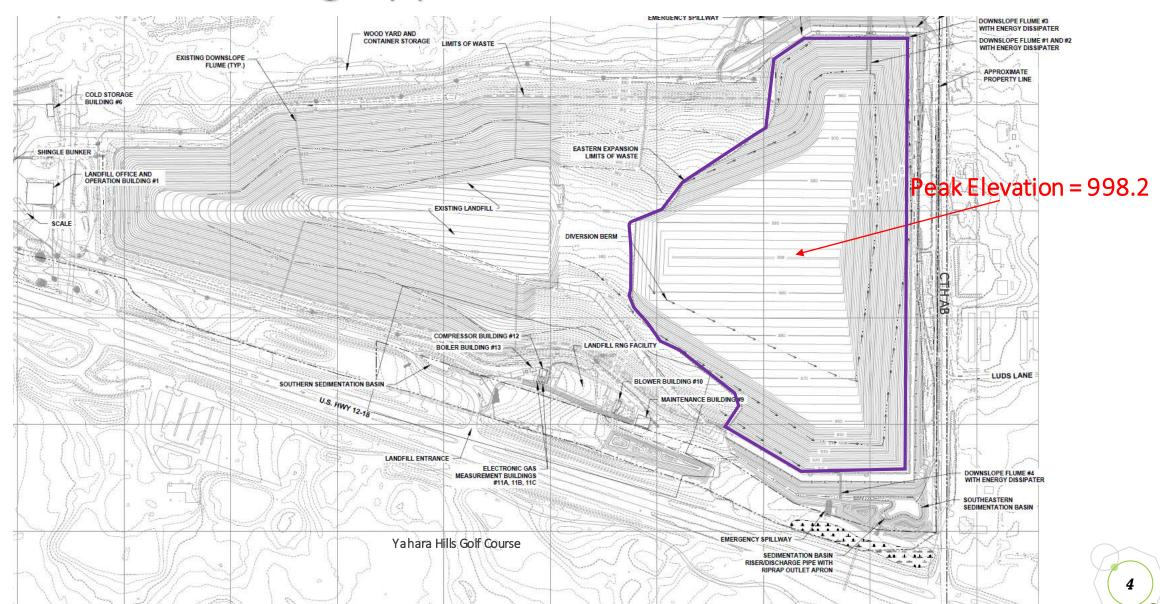




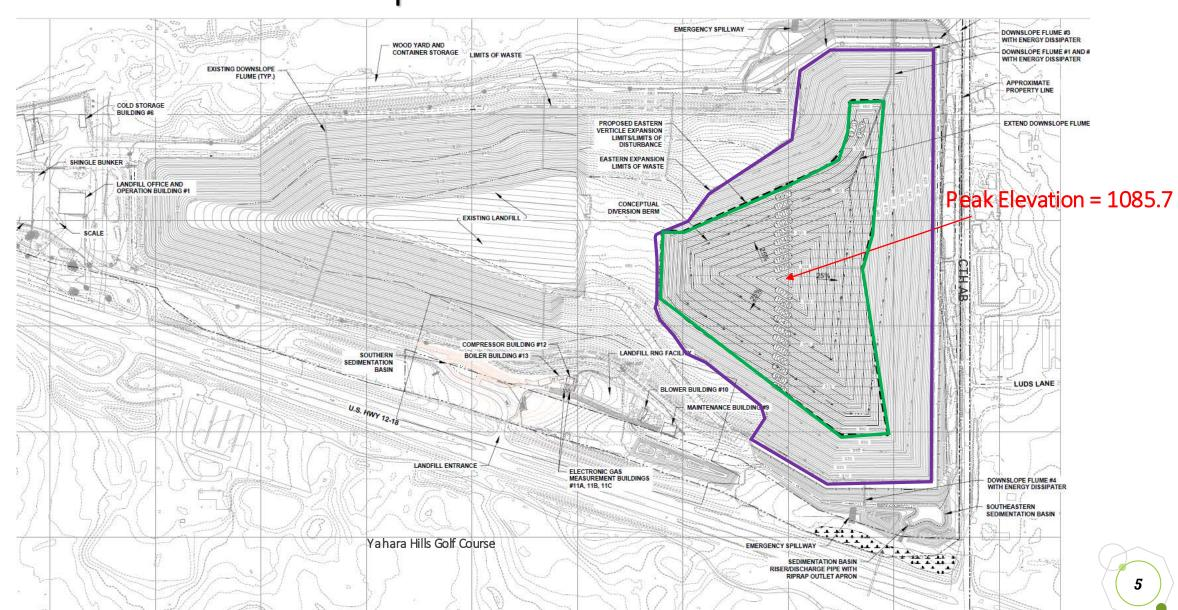
Summary

- Site history
- Current landfill capacity
- Vertical expansion parameters

Existing Approved Final Grades



Proposed Final Grades







EXISTING CONDITIONS



TECHNICAL INFORMATION

Viewpoint Coordinates in	2,201,417.0 E	
State Plane feet	383,683.5 N	
Viewpoint Location	County Highway AB	
Viewer Eye Elevation	872.7 ft msl	
Distance to Project	894 feet	
Camera Model	Canon EOS 80D	
Lens Setting	32 mm	
Date/Time	5-22-2020 / 2:21 pm	
•		

DANE COUNTY LANDFILL SITE NO. 2 – EASTERN VERTICAL EXPANSION PHOTO LOCATION #1 (CURRENTLY PERMITTED FINAL COVER GRADES) COUNTY HIGHWAY AB (HOPE LUTHERAN CHURCH PARKING LOT)









EXISTING CONDITIONS



TECHNICAL INFORMATION

Viewpoint Coordinates in	2,201,417.0 E		
State Plane feet	383,683.5 N		
Viewpoint Location	County Highway AB		
Viewer Eye Elevation	872.7 ft msl		
Distance to Project	894 feet		
Camera Model	Canon EOS 80D		
Lens Setting	32 mm		
Date/Time	5-22-2020 / 2:21 pm		
•			

DANE COUNTY LANDFILL SITE NO. 2 – EASTERN VERTICAL EXPANSION PHOTO LOCATION #1 (PROPOSED FINAL COVER GRADES – 4:1 SLOPES PEAKED – MAX. ELEVATION 1085.7) COUNTY HIGHWAY AB (HOPE LUTHERAN CHURCH PARKING LOT)







EXISTING CONDITIONS



TECHNICAL INFORMATION

Viewpoint Coordinates in	2,201,796.8 E		
State Plane feet	381,185.2 N		
Viewpoint Location	Location Luds Lane		
Viewer Eye Elevation	892.5 ft msl		
Distance to Project	595 feet		
Camera Model	Canon EOS 80D		
Lens Setting	32 mm		
Date/Time	5-22-2020 / 2:26 pm		

DANE COUNTY LANDFILL SITE NO. 2 – EASTERN VERTICAL EXPANSION PHOTO LOCATION #2 (CURRENTLY PERMITTED FINAL COVER GRADES) LUDS LANE







EXISTING CONDITIONS



TECHNICAL INFORMATION

Viewpoint Coordinates in	2,201,796.8 E		
State Plane feet 381,185.2 N			
Viewpoint Location Luds Lane			
Viewer Eye Elevation	892.5 ft msl		
Distance to Project	595 feet		
Camera Model	Canon EOS 80D		
Lens Setting	32 mm		
Date/Time	5-22-2020 / 2:26 pm		

DANE COUNTY LANDFILL SITE NO. 2 – EASTERN VERTICAL EXPANSION
PHOTO LOCATION #2 (PROPOSED FINAL COVER GRADES – 4:1 SLOPES PEAKED – MAX. ELEVATION 1085.7)
LUDS LANE







EXISTING CONDITIONS



TECHNICAL INFORMATION

Viewpoint Coordinates in	2,198,519.3 E		
State Plane feet	381,005.1 N		
Viewpoint Location	US Highway 12 & 18		
Viewer Eye Elevation	882.0 ft msl		
Distance to Project	510 feet		
Camera Model	Canon EOS 80D		
Lens Setting	32 mm		
Date/Time	5-29-2020 / 2:17 pm		

DANE COUNTY LANDFILL SITE NO. 2 – EASTERN VERTICAL EXPANSION PHOTO LOCATION #3 (CURRENTLY PERMITTED FINAL COVER GRADES) WEST OF LANDFILL ENTRANCE ALONG US HIGHWAY 12 & 18







EXISTING CONDITIONS



TECHNICAL INFORMATION

Viewpoint Coordinates in	2,198,519.3 E
State Plane feet	381,005.1 N
Viewpoint Location	US Highway 12 & 18
Viewer Eye Elevation	882.0 ft msl
Distance to Project	510 feet
Camera Model	Canon EOS 80D
Lens Setting	32 mm
Date/Time	5-29-2020 / 2:17 pm

DANE COUNTY LANDFILL SITE NO. 2 – EASTERN VERTICAL EXPANSION
PHOTO LOCATION #3 (PROPOSED FINAL COVER GRADES – 4:1 SLOPES PEAKED – MAX. ELEVATION 1085.7)
WEST OF LANDFILL ENTRANCE ALONG US HIGHWAY 12 & 18



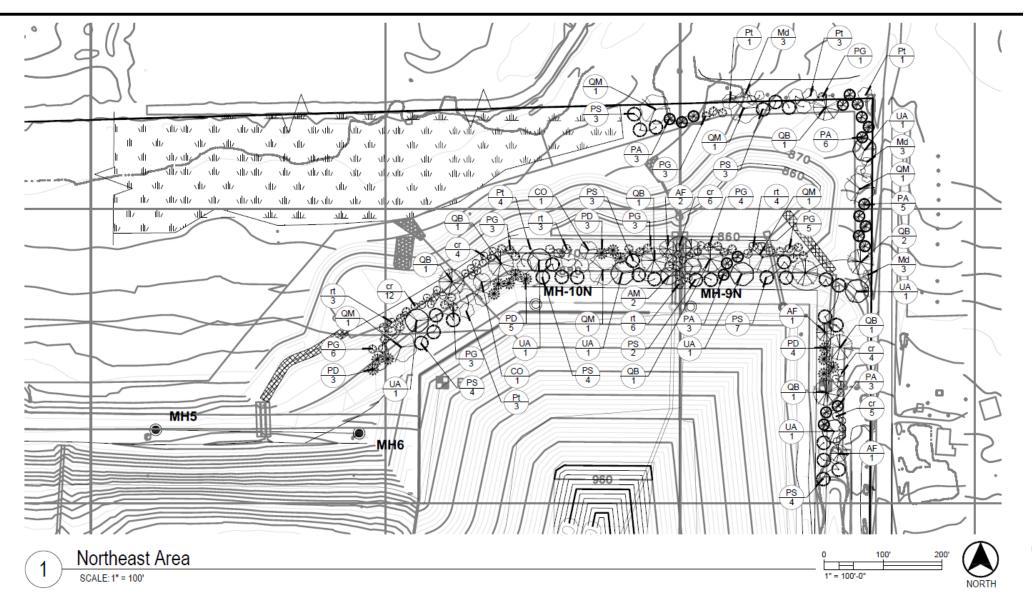
	EVERGREEN TREES	CODE	BOTANICAL / COMMON NAME	CONT	SIZE	QTY
	⊛	PA	Picea abies / Norway Spruce	B & B	6' HT (MIN.)	4 7
0		PG	Picea glauca / White Spruce	B & B	5' HT. (MIN)	54
	*	PD	Picea glauca var. densata / Black Hills Spruce	B & B	5` HT. (MIN)	53
0)	PS	Pinus strobus / White Pine	B & B	6` HT (MIN.)	61
	ORNAMENTAL TREES	CODE	BOTANICAL / COMMON NAME	CONT	SIZE	QTY
	\odot	Cv	Crataegus viridis 'Winter King' / Winter King Hawthorn	B & B	1.5"Cal	12
0		Md	Malus x 'Donald Wyman' / Donald Wyman Crabapple	B & B	1.5"Cal	24
	\odot	Pt	Populus tremuloides / Quaking Aspen	B & B	1.5"Cal	13
	SHADE TREES	CODE	BOTANICAL / COMMON NAME	CONT	SIZE	QTY
	\otimes	AM	Acer miyabei 'Morton' TM / State Street Miyabei Maple	B & B	2"Cal	10
*)	AF	Acer x freemanii 'Sienna' / Sienna Glen Maple	B & B	2"Cal	11
	\otimes	СО	Celtis occidentalis 'Chicagoland' / Common Hackberry	B & B	2"Cal	11
A		QB	Quercus bicolor / Swamp White Oak	B & B	2"Cal	17
		QM	Quercus macrocarpa / Burr Oak	B & B	2"Cal	16
)	UA	Ulmus americana "Valley Forge" / American Elm	B & B	2" Cal	17
	DECIDUOUS SHRUBS	CODE	BOTANICAL / COMMON NAME	CONT	SIZE	QTY
	0	cr	Comus racemosa / Gray Dogwood	5 gal		68
	③	rt	Rhus typhina / Staghorn Sumac	5 gal		49

Plant Schedule

• Similar plan to what was approved for previous Eastern Expansion

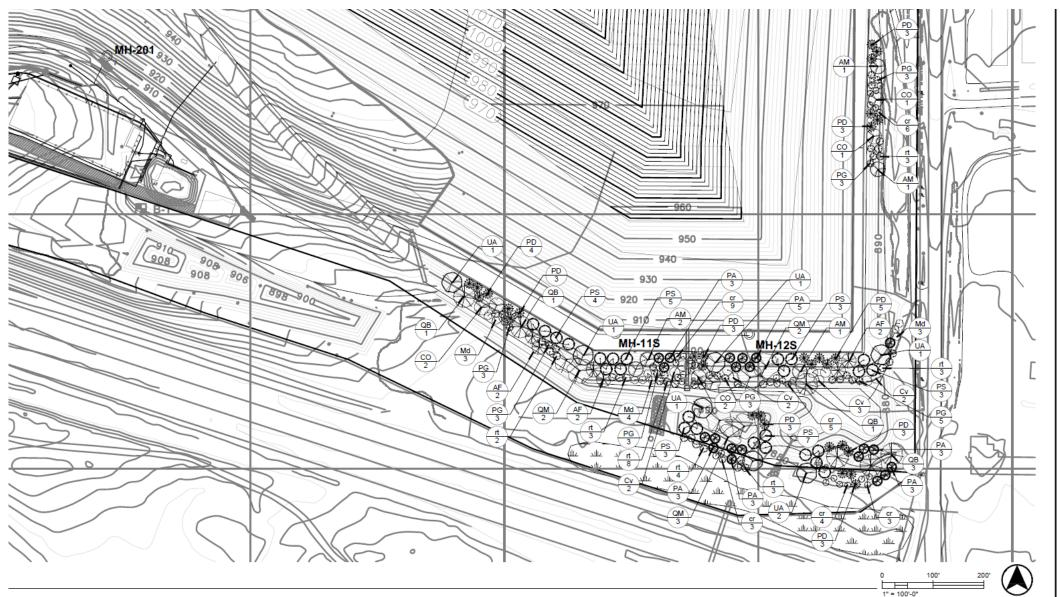


Proposed Screening – Northeast Area





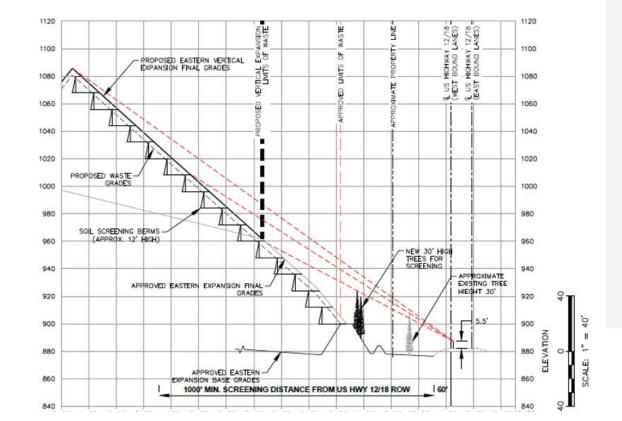
Proposed Screening – Southeast Area





SCALE: 1" - 200"






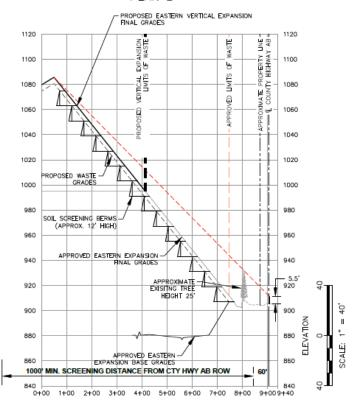
Line of Sight US Hwy 12 & 18

Screening Measures

- Screening berms
- Existing and new trees/shrubs
- Soil core berms within waste mass







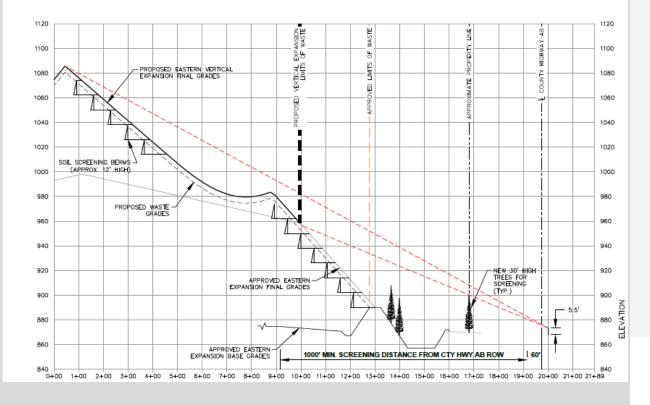
Line of Sight CTH AB (North of Luds Ln)

Screening Measures

- Screening berms
- Existing trees
- Soil core berms within waste mass

C 1000 400 4400 4400 4400 4400 10400 10400 10400 21400 21400 21400 21400 21400 21400 21400 21400 21400 21400 21400 21400 21400 10400

PLAN C



Line of Sight CTH AB (by Hope Park)

Screening Measures

- Screening berms
- Existing and new trees/shrubs
- Soil core berms within waste mass.



Questions?



