

7601 Mineral Point Road



Locator Map 7601 Mineral Point Rd Madison, WI





CITY OF MADISON LANDSCAPE WORKSHEET

City of Madison, WI Landscape Worksheet Planned Development District

DEVELOPED LOTS	SQUARE FEET		LANDSCAPE POINTS REQ.		
Total Developed Area					
47,763 (lot) - 23,086 (building footprint)	24,677		41		
PLANT TYPE / ELEMENT	POINT VALUE	QUANTITY	TOTAL POINTS		
Overstory Deciduous	35	4	140		
Tall Evergreen Tree	35	0	0		
Ornamental Tree	15	6	90		
Upright Evergreen Shrub (i.e. arborvitae)	10	0	0		
Shrub, deciduous	3	130	390		
Shrub, evergreen	4	12	48		
Ornamental Grasses/Perennials	2	292	S84		
Ornamental/Decorative Fencing or Wall					
(4pts / 10LF)	4		0		
Existing Significant Specimen Tree	14		0		
Landscape Furniture for public seating					
and/or transit connections	s		0		

PLANT LIST

KEY	SCIENTIFIC NAME	COMMON NAME	QTY	SIZE	ROOT	STEM
	DECIDUOUS TREES					
AF	Acer x freemanii 'Jefersred'	Autumn Blaze Maple	2	2"	B&B	
UN	Ulmus 'New Horizon'	New Horizon Elm	2	2"	B&B	
	ORNAMENTAL TREES		1	1		1
MJ	Malus 'Jewelcole'	Red Jewel Crabapple	6	2"	B&B	
	•					
	EVERGREEN SHRUBS					
Рр	Picea pungens 'Glauca Globosa'	Globe Blue Spruce	1	#5	Cont.	
Rp	Rhododendron'PJM'	PJM Rhododendron	1	#5	Cont.	
Tm	Taxus x media 'Tauntonii'	Taunton Yew	10	#5	Cont.	
			1	1	ı	
	DECIDUOUS SHRUBS					
Cs	Clethra alnifolia 'Sixteen Candles'	Sixteen Candles Summersweet	15	#3	Cont.	
Dk	Diervilla 'G2X885411'	Kodiak Red Bush Honeysuckle	24	#3	Cont.	
Hp	Hydrangea paniculata 'SMHPLQF'	Little Quick Fire Hydrangea	21	#3	Cont.	
Pj	Physocarpus opulifolius 'Jefam'	Amber Jubilee Ninebark	7	#5	Cont.	
Po	Physocarpus opulifolius 'SMPOTW'	Tiny Wine Ninebark	16	#5	Cont.	
Ra	Rhus aromatica 'Gro-Low'	Gro-Low Sumac	12	#5	Cont.	
Rr	Rosa rugosa 'Hansa'	Hansa Rose	17	#3	Cont.	
Sb	Syringa 'SMSJBP7'	Dark Purple Bloomerang Lilac	2	#3	Cont.	
St	Spiraea betulifolia 'Tor Gold'	Glow Girl Spirea	6	#3	Cont.	
Vd	Viburnum dentatum	Arrowwood Viburnum	10	#5	Cont.	
	ORNAMENTAL GRASSES & PERENNIALS					
ca	Calamagrostis x acutiflora 'Karl Foerster'	Karl Foerster Feather Reed Grass	21	#1	Cont.	
em	Echinacea 'Magnus'	Magnus Coneflower	16	#1	Cont.	
he	Hemerocallis 'Going Bananas'	Going Bananas Daylily	55	#1	Cont.	
md	Monarda didyma 'Raspberry Wine'	Raspberry Wine Beebalm	25	#1	Cont.	
ра	Perovskia atriplicifolia	Russian Sage	24	#1	Cont.	
rf	Rudbeckia fulgida 'Goldsturm'	Goldsturm Black Eyed Susan	39	#1	Cont.	
sh	Sporobolus heterolepis 'Tara'	Dwarf Prairie Dropseed	28	#1	Cont.	
sn	Salvia nemorosa 'Caradonna'	Caradonna Salvia	47	#1	Cont.	
SS	Schizachyrium scoparium 'Prairie Blues'	Prairie Blues Little Bluestem	37	#1	Cont.	

SM Capitol Washed Stone / Vinyl Edging

WM Brown Dyed Wood Mulch / Vinyl Edging



D Premium Kentucky Bluegrass sod



Premium sunny seed blend with straw mat. (Class 1 Type B single net)


Limestone Boulder Wall

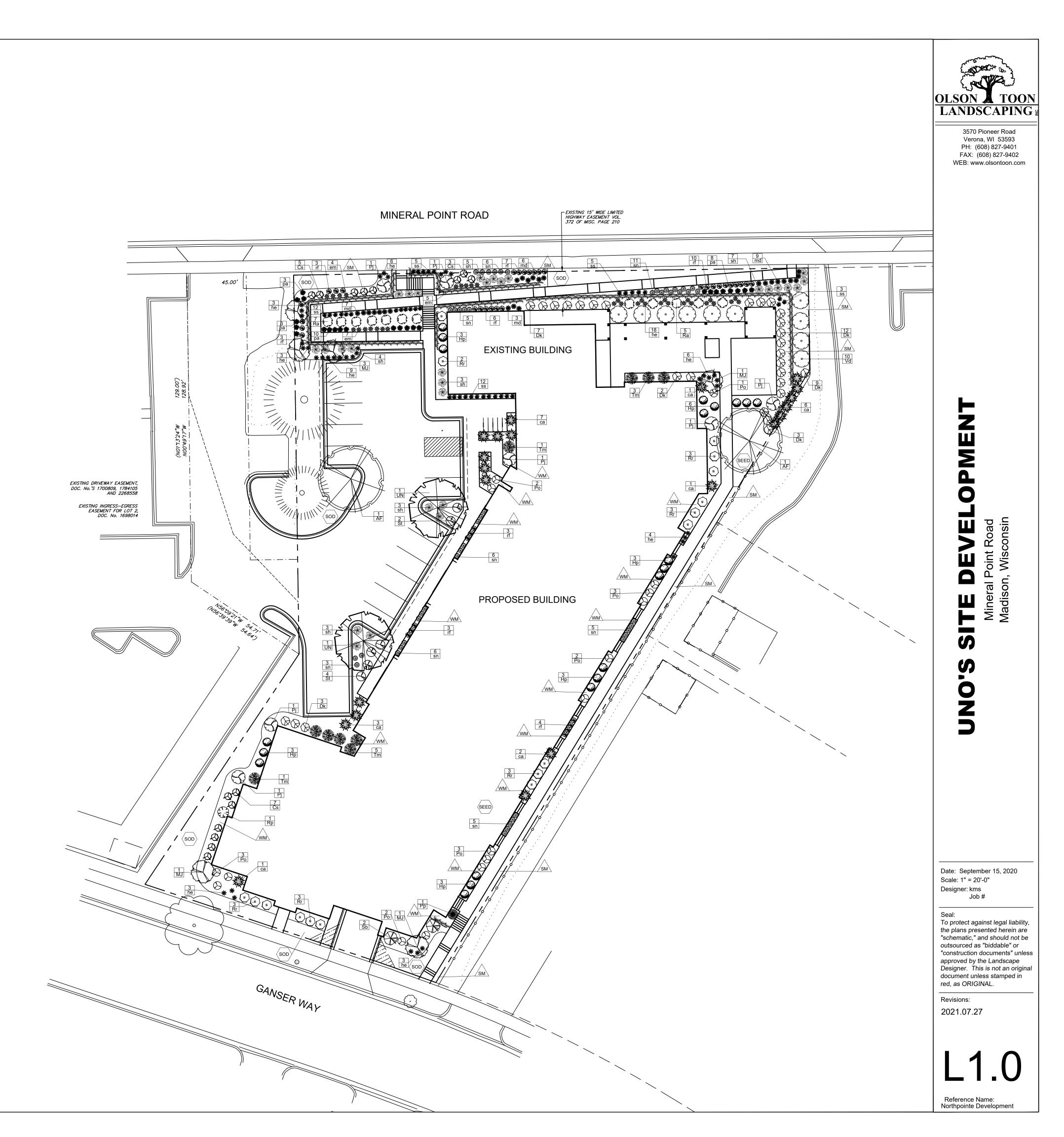
LANDSCAPE NOTES:

- Please refer to Grading & Erosion Control Plan for final contour information.
- Individual tree and shrub groupings in lawn areas to receive wood mulch rings with shovel cut edge.
- Add street trees per the direction of the City Forester.
- Vinyl edge is Dimex EdgePro polyvinyl edging or equivalent

STREET TREE NOTE:

Contractor shall install tree protection fencing in the area between the curb and sidewalk and extend it at least 5 feet from both sides of the tree along the length of the terrace. No excavation is permitted within 5 feet of the outside edge of a tree trunk. If excavation within 5 feet of any tree is necessary, contractor shall contact City Forestry (266-4816) prior to excavation to assess the impact to the tree and root system. Tree pruning shall be coordinated with City Forestry prior to the start of construction. Tree protection specifications can be found in section 107.13 of *City of Madison Standard Specifications for Public Works Construction* - http://www.cityofmadison.com/business/pw/documents/StdSpecs/2013/Part1.pdf. Any tree removals that are required for construction after the development plan is approved will require at least a 72 hour wait period before a tree removal permit can be issued by Forestry, to notify the Alder of the change in the tree plan.







S. S. S. S. Ward Mit

and a state of a state





> 7601 Mineral Pt Rd Madison, WI 53719









Current Design







Current Design







Current Design







Current Design











BRICK VENEER

COMPOSITE SIDING #1



METAL FLASHINGS



COMPOSITE SIDING #2

MATERIAL BOARD NORTHPOINTE UNO'S SITE 7601 MINERAL POINT ROAD MADISON,WI July 28, 2021





7601 Mineral Pt Rd Madison, WI 53719



water and a state



7601 Mineral Pt Rd Madison, WI 53719

+









> 7601 Mineral Pt Rd Madison, WI 53719









