

Olbrich Park – North Parcel Park Development Plan

Board of Park Commissioners Informational Presentation





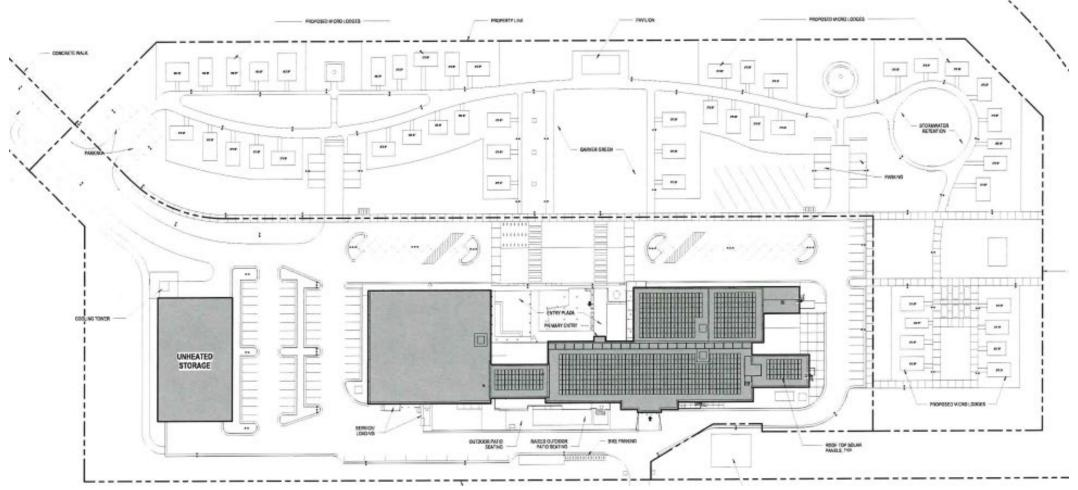
Olbrich Park – North Parcel



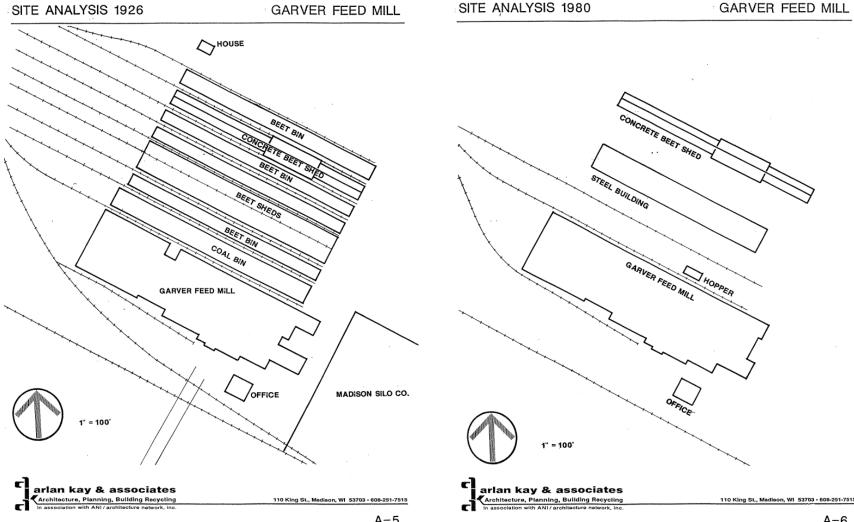
Garver Feed Mill

- Built in 1906 for United States Sugar Co.
- Renovated from 1929-1931
- Home of Garver Feed & Supply Co. from 1931-1967
- City of Madison Landmark
 - Designated in 1994
- State and National Register of Historic Places
 - Designated in 2017
- Restored and Opened in 2018 as Garver Feed Mill
- Adjacent land to building leased by Baum Revision, LLC from the City of Madison

Previous Plans




Through the Years...







Through the Years...



Through the Years...







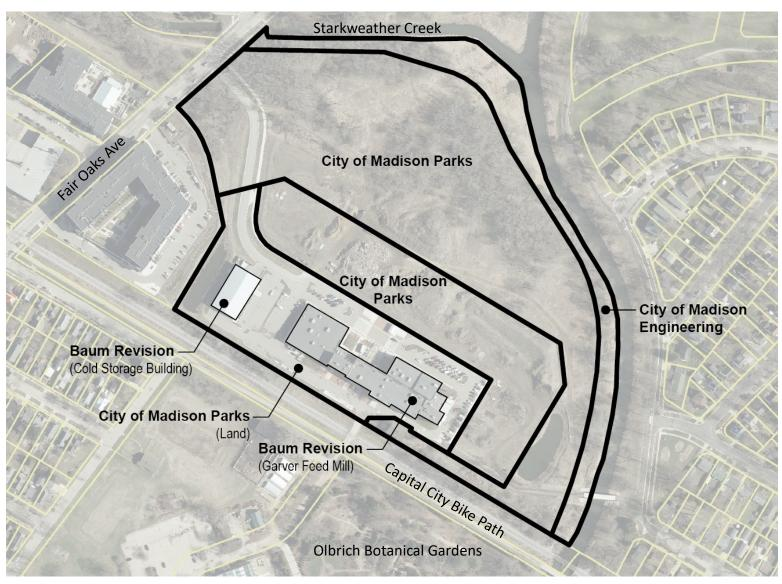
1974

1995

2017

Land Ownership

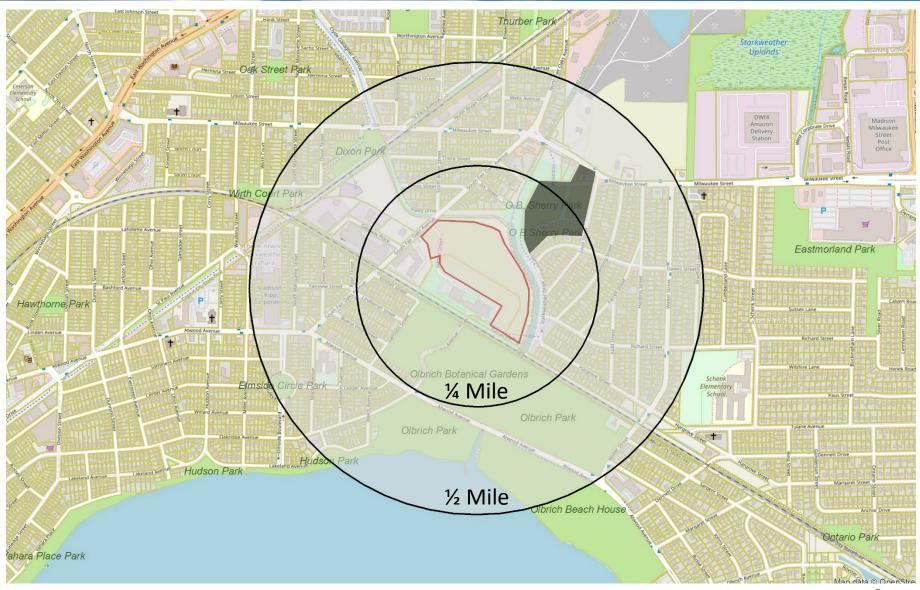
- Baum Revision leases land from Madison Parks
- Baum Revision owns Garver Feed Mill and Cold Storage Building
- Madison Parks leases use of a portion of the Cold Storage Building from Baum Revision



Site Context

O.B. Sherry Park

- Backstop
- Drinking Fountain
- Playground
- Open Field
- Sun Shelter

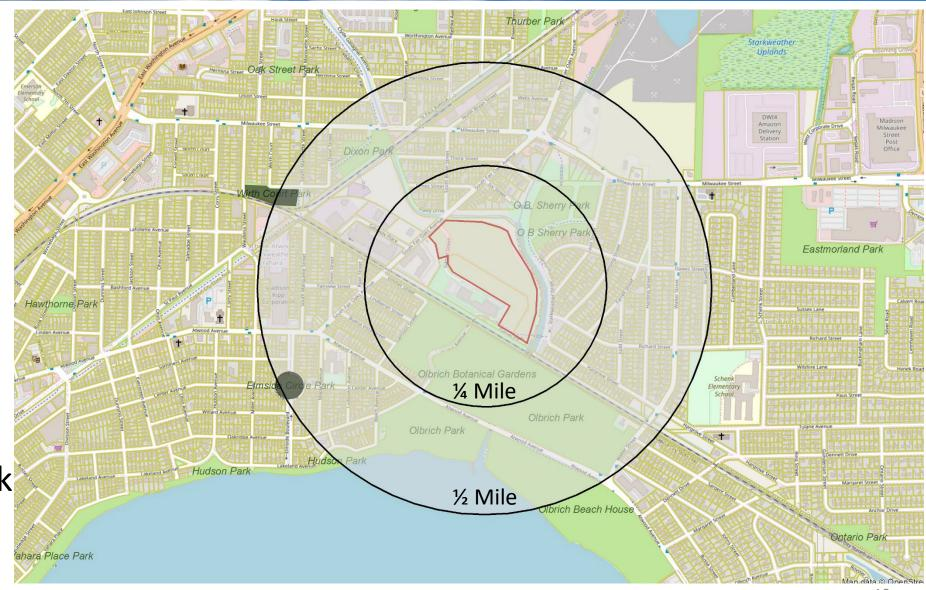


Site Context Wirth Court Park

- Basketball Court
- Backstop
- Sun Shelter
- Drinking Fountain
- Playground
- Open Field

Elmside Circle Park

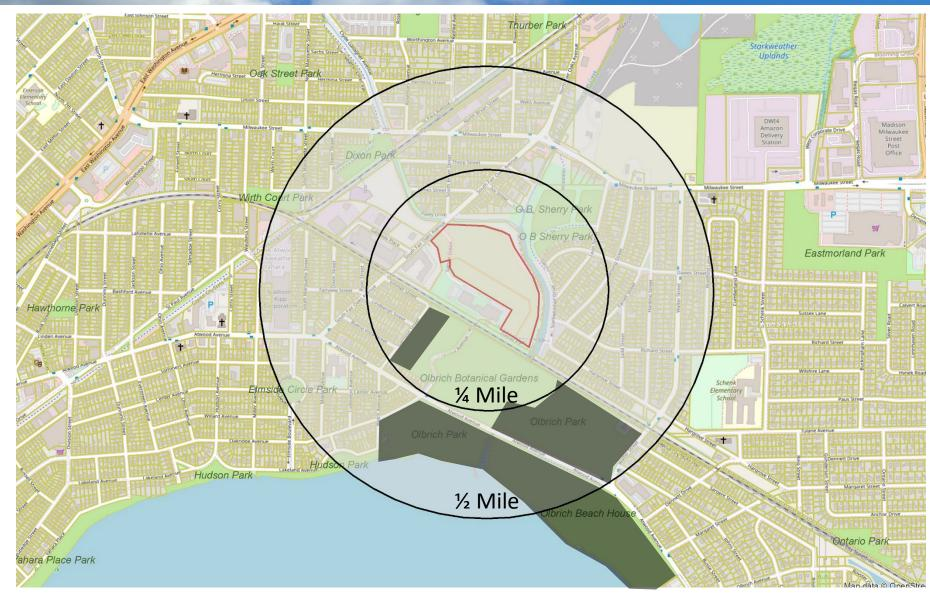
Playground



Site Context

Olbrich Park

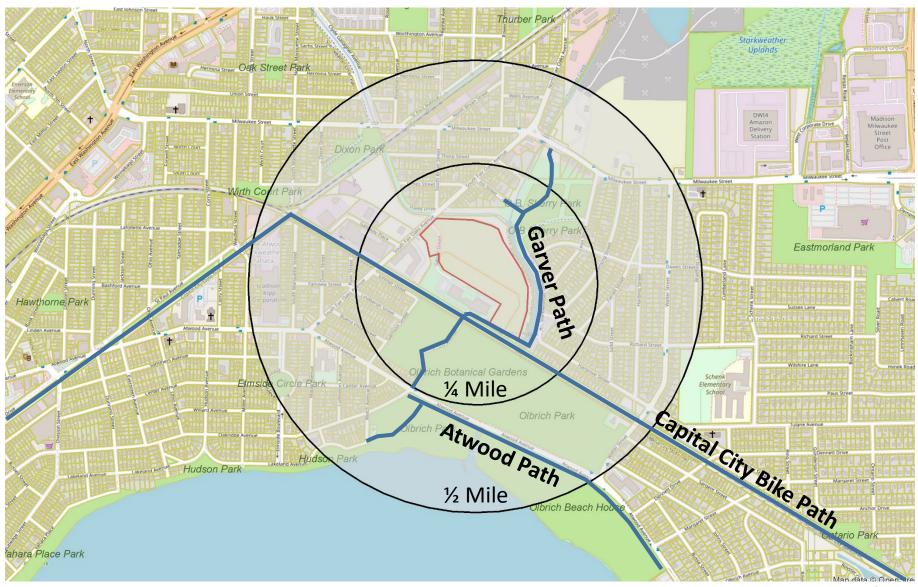
- 4 Restroom Facilities
- 1 Warming Shelter
- 4 Softball Fields
- 4 Volleyball Courts
- 2 Tennis/Pickleball Courts
- 4 Basketball Courts
- Beach
- 2 Playgrounds
- 5 Parking Lots
- 2 Boat Launches
- Bier Garten
- Open Fields



Site Context

Bike Paths

- Capital City Bike Path
- Garver Path
- Atwood Path

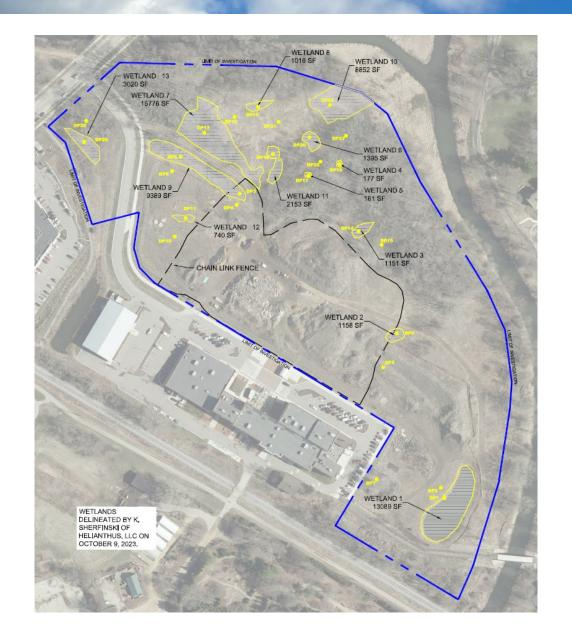


Brownfield Site Information

- Contaminated soil is present on the site.
 - Soil is contaminated with known carcinogens from direct contact with humans.
 - Food grown in contaminated soil is not safe for consumption
- Parks is working with the Wisconsin DNR in establishing site remediation requirements based on land use.
 - After the Park Development Plan is reviewed and approved by the Board of Park Commissioners, Parks staff will prepare and submit a materials management plan to WDNR for their review and approval.
 - Remediation requirements likely consist of capping the contaminated soil with clean fill. However, requirements are subject to WDNR review and may vary from initial expectations.



Wetlands





FEMA Floodplain

Parcels

FEMA FIRM Panel

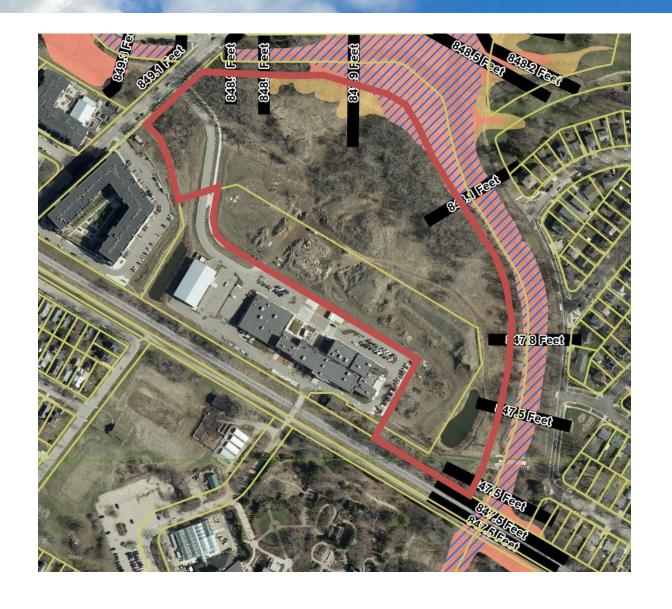
Special Flood Hazard Text

Cross Section Lines and Elevation

// Floodway Areas in Zone AE

1 Percent Annual Flood Chance Area

0.2 Percent Annual Flood Chance Area





Parking

- Concerns regarding available parking voiced by staff of both Olbrich Botanical Gardens and Garver Feed Mill, who are present daily
- Garver Feed Mill (119 existing vehicle parking stalls)
 - Home to 15 tenants and event space*
 - Event capacity of up to 450-675 people depending on event type*

- Olbrich Botanical Gardens (214 existing vehicle parking stalls)
 - 344,064 visitors in 2022
 - Indoor event capacity of up to 415 people
- Parks routinely observes cars parking in unauthorized parking areas



^{*}Data from https://garverfeedmill.com/

Parking

- Alternative Transportation Considerations
 - Closest Bus Stops are located at the intersection of Atwood Ave. and Sugar Ave
 - 1/4 Mile walk from bus stop to door of Garver Feed Mill via Sugar Ave. (through Olbrich Botanical Gardens parking lot)

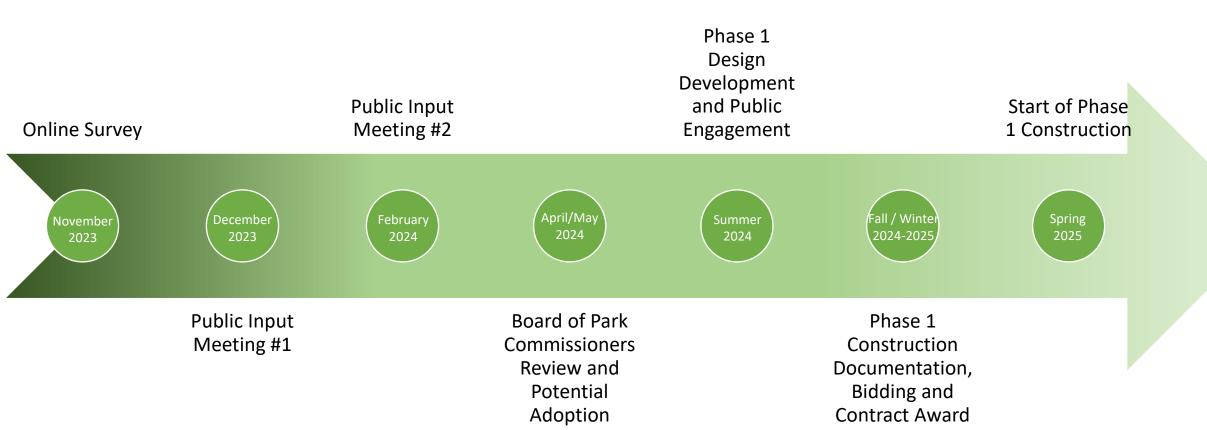


- B-Cycle stations and bike parking located at both Olbrich Botanical Gardens and Garver Feed Mill
 - Olbrich Botanical Gardens: 52 Bike Parking Stalls
 - Garver Feed Mill: 66 Bike Parking Stalls





Park Development Timeline



Public Input Review

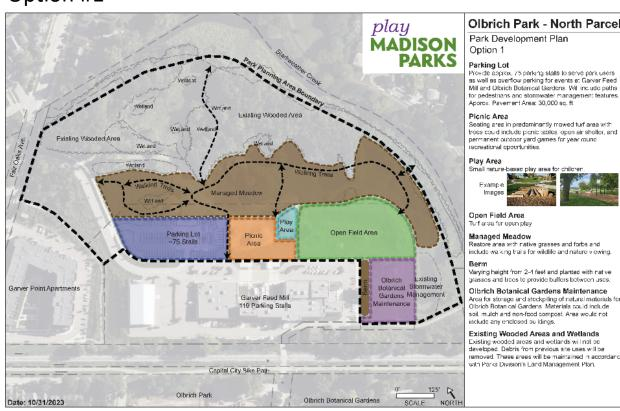
- Online Survey
 - Open from November 2, 2023 November 26, 2023
 - 2,197 Responses Received!
- Public Input Meeting #1

• December 7, 2023 via Zoom



Initial Plan Options

Option #1



Park Development Plan Option 1

Parking Lot

Provide approx. 75 parking stalls to serve park users. as well as overflow parking for events at Garver Feed Mill and Olbrich Botanical Gardens, Will include paths for pedestrians and stormwater management features. Approx. Pavement Area: 30,000 sq. ft.

Seating area in predominantly mowed turf area with trees could include pionic tables, open air shelter, and permanent outdoor yard games for year round. recreational opportunities

Play Area





Open Field Area Turf area for open play

Managed Meadow

Restore area with native grasses and forbs and include walking trails for wildlife and nature viewing.

Varying height from 2-4 feet and planted with native grasses and trees to provide buffers between uses.

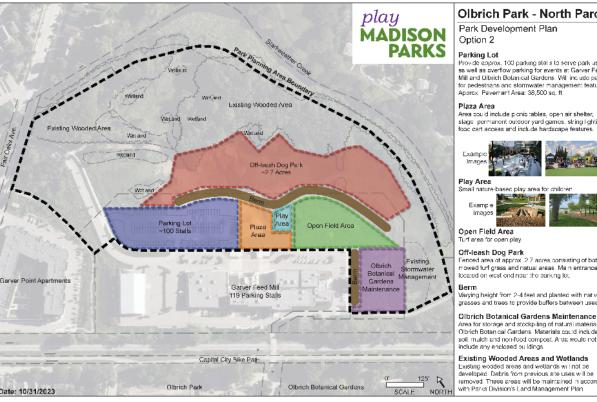
Olbrich Botanical Gardens Maintenance Area for storage and stockpiling of natural materials for

Olbrich Botanical Gardens Materials could include soil, mulch and non-food compost. Area would not include any enclosed ou klings.

Existing Wooded Areas and Wetlands

Existing wooded areas and wetlands will not be developed. Debris from previous site uses will be removed. These areas will be maintained in accordance with Parks Division's Land Management Plan.

Option #2



Olbrich Park - North Parcel

Provide approx. 100 parking stalls to serve park users as well as overflow parking for events at Garver Feed Mill and Olbrich Botanical Gardons. Will include paths for pedestrians and stormwater management features

Area could include pionic tables, open air shelter, stage, permanent outdoor yard games, string lighting,





Fenced area of approx 27 acres consisting of both mowed furfigress and natual areas. Mein entrance

Varying height from 2-4 feet and planted with native grasses and trees to provide buffers between uses.

Olbrich Botanical Gardens Maintenance Area for storage and stockpiling of natural materials for Olbrich Botanical Gardens, Materials could include

Existing Wooded Areas and Wetlands

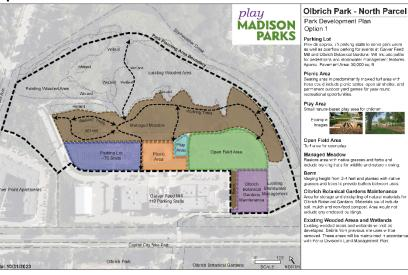
Existing wooded areas and wetlands will not be developed. Debris from previous site uses will be removed. These areas will be maintained in accordance with Parks Division's Land Management Plan.

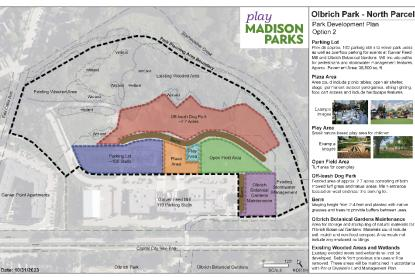


Survey and Public Input Mtg #1

- Overall Themes
 - Preference for Option #1
 - Less vehicle parking
 - More natural area
 - Accessibility throughout the park
 - Biking
 - Mountain Bike features
 - Covered bike parking and charging
 - Community Gardens (can be raised beds)
 - Stage/performance amenities
 - Food truck access
 - Support for nature play area
 - Restroom Facility

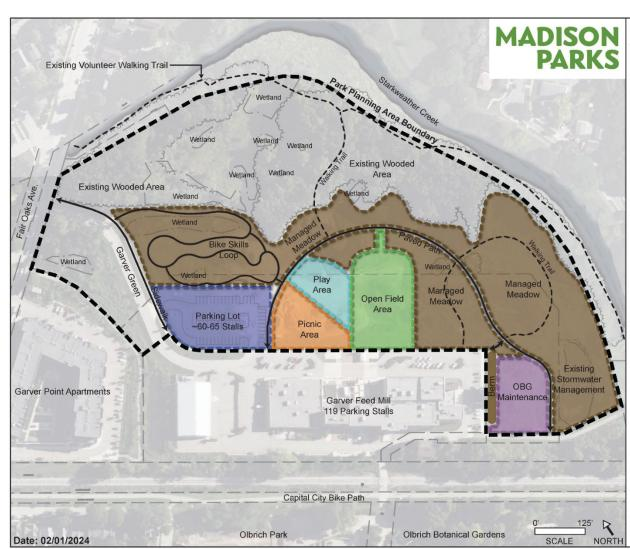
Option #1





Revised Plan

- Generally based on Option #1
- Reduced Parking Lot size
- Added paved path through the park
- Reduced amount of Open Field Area
- Added a Bike Skills Loop
- Added Managed Meadow area



Olbrich Park - North Parcel

Park Development Plan

Parking Lot

Provide approx. 60-65 parking stalls to serve park users as well as overflow parking for events at Garver Feed Mill and Olbrich Botanical Gardens. Will include paths for pedestrians and stormwater management features. Approx. Pavement Area: 22,500 sq. ft.

Picnic Area

Predominantly mowed turf area with trees and picnic tables. Could include and open air shelter and permanent outdoor yard games as well as space for food trucks.

Play Area

Small nature-based play area for children.

Open Field Area

Turf area for open play. Could also accommodate tents for events and food carts.

Community Gardens (Not Shown)

The community has shown interest in an area for raised public garden plots. Community partnership is necessary for this amenity. Size/location TBD when/if partnership is developed.

Bike Skills Loop

Natural surface bike trail including wooden challange features intended for young or beginner riders. About 1.400 feet of trail.

Managed Meadow

Restore area with native grasses and forbs. Include walking trails, paved and natural surface, for wildlife and nature viewing.

Berm

Varying height from 2-4 feet and planted with native grasses and trees to provide buffers between uses.

Olbrich Botanical Gardens Maintenance

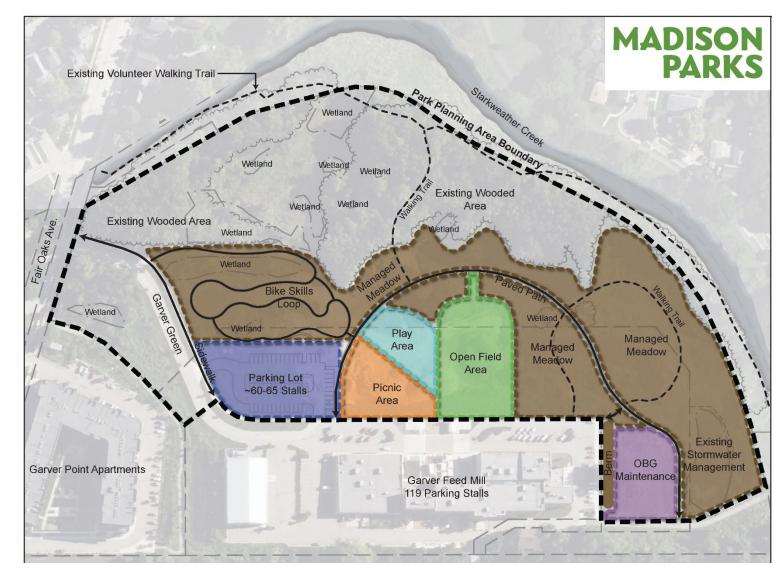
Area for storage and stockpiling of natural materials for Olbrich Botanical Gardens. Materials could include soil, mulch and non-food compost. Area would not include any enclosed buildings.

Existing Wooded Areas and Wetlands

Existing wooded areas and wetlands will not be developed. Debris from previous site uses will be removed. These areas will be maintained in accordance with Parks Division's Land Management Plan.

Public Input Meeting #2 Feedback

- Parking
 - Questioning the need for the amount of parking proposed
 - Feel the parking will be used mostly for private businesses in Garver Feed Mill
 - Want as much "wild" space as possible
 - Understand the need for parking in the area and balance of want/needs on the site
- Bike Skills Loop
 - Concern that the bike skills loop will bring more mountain bike users to the site and they will also use other non-paved trails
- Desire to use landforms to separate natural areas from developed park areas
- Request to consider natural surface path instead of a paved path



Parking Lot

Provide approx. 60-65 parking stalls to serve park users as well as overflow parking for events at Garver Feed Mill and Olbrich Botanical Gardens. Will include paths for pedestrians and stormwater management features. Approx. Pavement Area: 22,500 sq. ft.

Picnic Area

Predominantly mowed turf area with trees and picnic tables. Could include and open air shelter and permanent outdoor yard games as well as space for food trucks.

Play Area

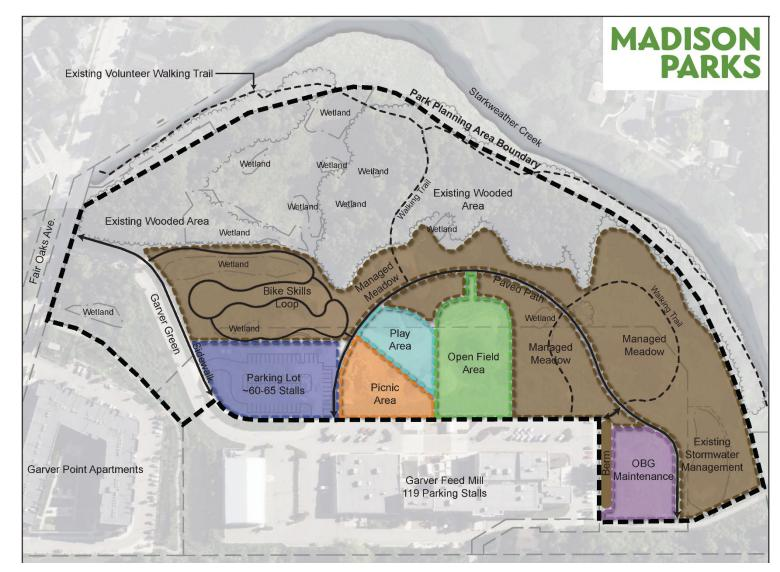
Small nature-based play area for children.

Open Field Area

Turf area for open play. Could also accommodate tents for events and food carts.

Community Gardens (Not Shown)

The community has shown interest in an area for raised public garden plots. Community partnership is necessary for this amenity. Size/location TBD when/if partnership is developed.



Bike Skills Loop

Natural surface bike trail including wooden challange features intended for young or beginner riders. About 1,400 feet of trail.

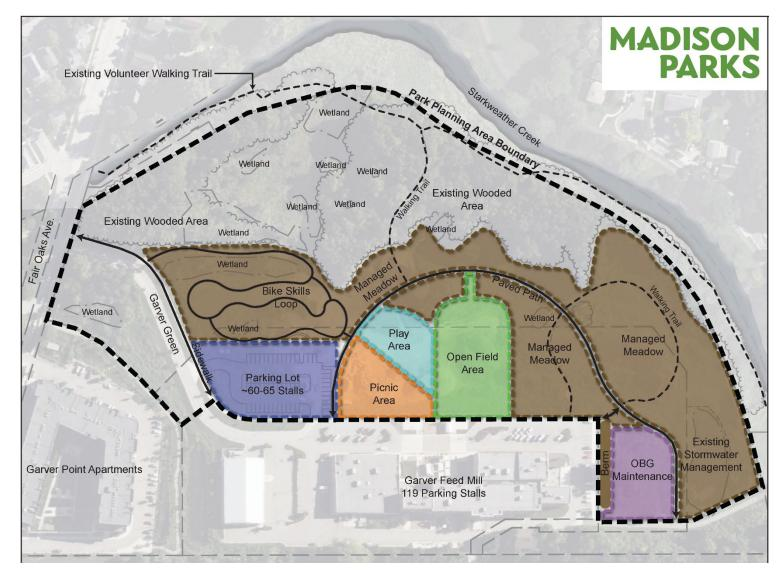
Bike Skills Loop Examples











Managed Meadow

Restore area with native grasses and forbs. Include walking trails, paved and natural surface, for wildlife and nature viewing.

Berm

Varying height from 2-4 feet and planted with native grasses and trees to provide buffers between uses.

Olbrich Botanical Gardens Maintenance
Area for storage and stockpiling of natural materials for
Olbrich Botanical Gardens. Materials could include
soil, mulch and non-food compost. Area would not
include any enclosed buildings.


Existing Wooded Areas and Wetlands

Existing wooded areas and wetlands will not be developed. Debris from previous site uses will be removed. These areas will be maintained in accordance with Parks Division's Land Management Plan.

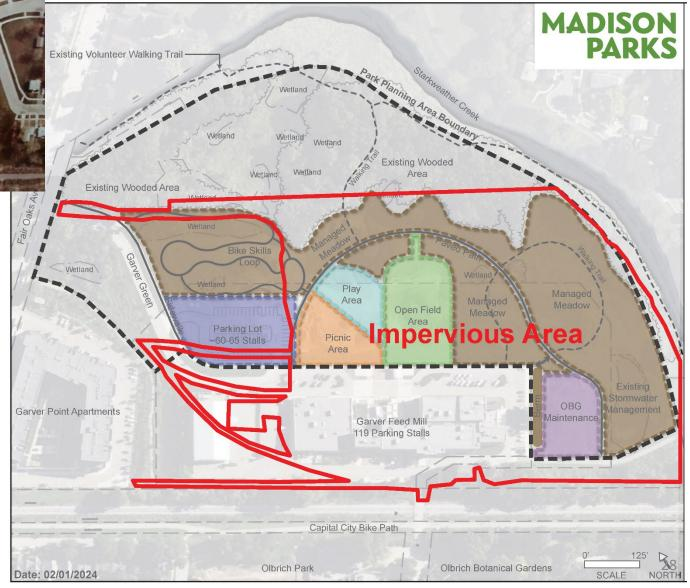
Plan Areas:

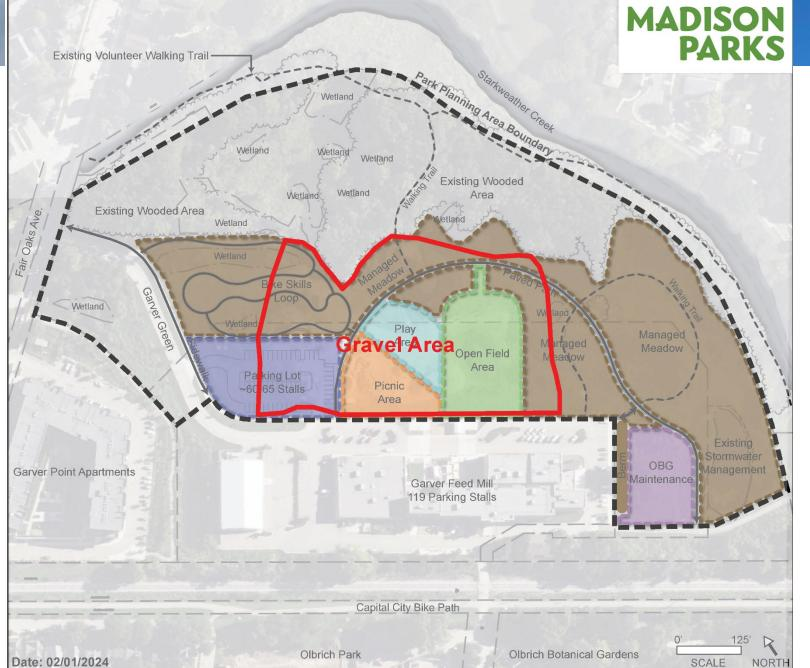
- Natural Areas: 70%
 - Managed Meadow/Existing Woodland
- Developed Areas: 30%

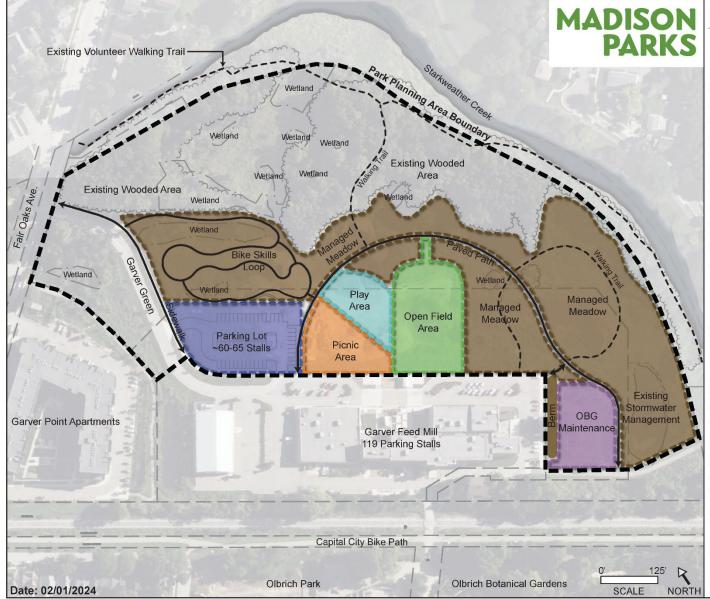
CITY OF **MADISON** WISCONSIN



Historical Aerial Photo of Garver Feed Mill property







Olbrich Park - North Parcel

Park Development Plan

Parking Lot

Provide approx. 60-65 parking stalls to serve park users as well as overflow parking for events at Garver Feed Mill and Olbrich Botanical Gardens. Will include paths for pedestrians and stormwater management features. Approx. Pavement Area: 22,500 sq. ft.

Picnic Area

Predominantly mowed turf area with trees and picnic tables. Could include and open air shelter and permanent outdoor yard games as well as space for food trucks.

Play Area

Small nature-based play area for children.

Open Field Area

Turf area for open play. Could also accommodate tents for events and food carts.

Community Gardens (Not Shown)

The community has shown interest in an area for raised public garden plots. Community partnership is necessary for this amenity. Size/location TBD when/if partnership is developed.

Bike Skills Loop

Natural surface bike trail including wooden challange features intended for young or beginner riders. About 1,400 feet of trail.

Managed Meadow

Restore area with native grasses and forbs. Include walking trails, paved and natural surface, for wildlife and nature viewing.

Berm

Varying height from 2-4 feet and planted with native grasses and trees to provide buffers between uses.

Olbrich Botanical Gardens Maintenance

Area for storage and stockpiling of natural materials for Olbrich Botanical Gardens. Materials could include soil, mulch and non-food compost. Area would not include any enclosed buildings.

Existing Wooded Areas and Wetlands

Existing wooded areas and wetlands will not be developed. Debris from previous site uses will be removed. These areas will be maintained in accordance with Parks Division's Land Management Plan.



Thank You!